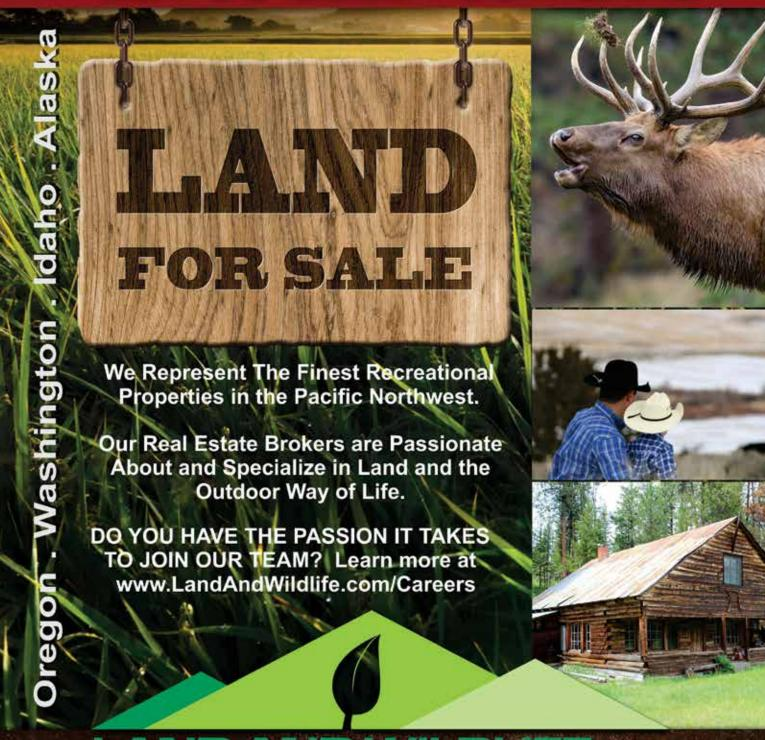


Fish & Wildlife



LET US SELL YOUR LAND



LAND AND WILDLIFE COM...



We live the lifestyle we Sell®

866.559.3478 www.LandandWildLife.com

OREGON BIG GAME HUNTING REGULATIONS

Website

www.myodfw.com

Information and Education 503-947-6002

Licensing 503-947-6101

Wildlife Division 503-947-6301

Wildlife Violations 1-800-452-7888 Or Dial *OSP (*677)

OREGON DEPARTMENT OF FISH AND WILDLIFE

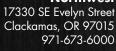
Full Service Offices
High Desert

61374 Parrell Rd. Bend, OR 97702 541-388-6363

Northeast

107 20th Street La Grande, OR 97850 541-963-2138

Northwest



Southwest

4192 N Umpqua Hwy Roseburg, OR 97470 541-440-3353



Facebook.com/MyODFW Facebook.com/ODFWConservation



Snapchat @MyODFW



Twitter @MyODFW @MyODFWRecReport @ODFWConserve



Instagram @MyODFW

Pinterest @MyODFW



CONTENTS

Licensing/Confrolled Hunts	
License Requirements	4
Mandatory Hunter Reporting	4
Fees	6
Tag Sale Deadlines	7
Tag Requirements	8
Applying for Hunts	
Hunting Regulations/Programs	
Landowners	10
General Regulations	
Weapon Regulations	
Youth and Hunter Education	
Veterans/Active Military	
Disability Permit	
Hunting Opportunities	
Buck Deer (100 Series)	
General Centerfire	24
General Archery	26
Controlled	
Antlerless Deer (600 Series)	
Elk (200 Series)	
General Centerfire	38
General Archery	
Controlled	

Pronghorn (400 Series)	54
Bighorn Sheep (500 Series)	56
Rocky Mountain Goat (900 Series).	58
Black Bear (700 Series)	59
Cougar	62
Western Gray Squirrel and	
Small Game	63
Extended Hunting Opportunities	
Premium Hunts	64
Auction and Raffle Hunts	67
Maps	70
Unit Boundaries	
Travel Management Areas	
Special Area Restrictions	
Definitions	
Abbreviations	
Controlled Hunt	
Boundary Descriptions	89

Cover Photo:Mule Deer Buck, Sumpter Unit, Photo courtesy of

Nick Myatt



WHAT'S NEW FOR 2019

Changes or additions are highlighted in yellow throughout the document

- · Mechanical broadheads allowed for archery hunting
- Minimum archery draw weight reduced to 40 pounds for all big game
- · Spring bear hunts are now all controlled hunts
- Revised regulation related to utilizing aircraft for hunting
- Limitations on controlled hunt party size have been removed
- Easier to understand proof of sex requirements
- New regulations related to transporting cervid carcasses into Oregon
- Hunters who turn in Poachers can now receive preference points as a reward.
- New Electronic Licensing System and ability to tag your animal with your smartphone. Verify your account at MyODFW.com. See page 4.
- Roadkill Salvage Program begins January 2019. The tagging, possession, and transportation regulations in this synopsis booklet do not apply to deer or elk salvaged pursuant to a Roadkill Salvage Permit. See ODFW.com for more details.

Oregon Department of Fish and Wildlife



Curt Melcher, Director

Salem Headquarters Office 4034 Fairview Industrial Dr. SE Salem, OR 97302 503-947-6000 ODFW in-state toll-free 800-720-6339 odfw.info@state.or.us

Oregon Fish and Wildlife Commission

Michael Finley (Chair)	Medford
Holly Akenson	Enterprise
Vacant	
Jim Bittle	Central Point
Bruce Buckmaster	Astoria
Bob Webber	Port Orford
Greg Wolley	Portland

English

This book includes important information about Oregon hunting laws. You can be fined or jailed if you violate these laws. Please have an English reader who fully understands this information and can accurately interpret the legal meaning of the regulations in this book explain them to you.

Spanish

Este libro incluye información importante sobre las leyes de caza de Oregon. Puede ser multado o encarcelado si usted viola estas leyes. Tenga a mano un lector inglés que entiende completamente esta información y puede interpretar con precisión legal les explicarle el significado de las regulaciones en este libro.

Traditional Chinese

本書包括有關俄勒岡州狩獵法的重要資訊。如 果違反這些法律,將會被處以罰款或監禁。請 讓完全瞭解這些資訊並能夠準確詮釋本書條 例法律含義的英文讀者為你解釋這些資訊。

Russian

Данная книга содержит важную информацию о законах штата Орегон об охоте. За нарушение этих законов Вы можете быть оштрафованы или осуждены. Пожалуйста, убедитесь, что Вы полностью понимаете информацию правового характера, изложенную в этой книге.

Ukranian

Ця книга містить важливу інформацію про закони про полювання в штаті Орегон. Якщо Ви порушите ці закони, з Вас можуть стягнути штраф або посадити у вязницю. Будь ласка, попросіть людину, яка добре розуміє англійську і може точно передати юридичне значення цієї книги, прочитати і пояснити Вам ці правила.

Vietnamese

Quyển sách này bao gồm những thông tin quan trọng về luật đi săn của Oregon. Quý vị có thể bị phạt tiền hoặc phạt tù nếu vi phạm những luật này. Hãy nhờ một người thạo tiếng Anh, người có thể hoàn toàn hiểu những thông tin này và có thể giải thích ch.

NOTICE TO HUNTERS

In an effort to make these regulations easier to understand, at times simplified language is used. ODFW's intention is for these summarized regulations to be consistent with the actual language in Oregon statutes and administrative rules, but in the event of an inconsistency the statutes and administrative rules take precedence. The actual wording of relevant Oregon Revised Statutes and Oregon Administrative Rules can be found at: www.odfw.com/oars and www.oregonlaws.org/oregon_revised_statutes.

WILDLIFE RESTORATION

Your purchase of hunting equipment supports Wildlife Restoration.



The information in this booklet will be furnished in alternate format for people with disabilities, if needed. Please call 503-947-6002 or e-mail odfw.info@state.or.us to request an alternate format.

ODFW prohibits discrimination on the basis of race, color, national origin, age, sex or disability. If you believe you have been discriminated against as described above in any program, activity or facility, or if you desire further information, please contact Deputy Director, Fish & Wildlife Programs, ODFW, 4034 Fairview Industrial Dr. SE, Salem, OR 97302, or call 503-947-6000, or write to the Civil Rights Coordinator for Public Access, Department of the Interior, 1849 C Street NW, Washington, DC 20240.

ODFW allows appropriate advertising in this booklet to help offset the cost of printing. ODFW neither endorses products or services listed nor accepts any liability arising from the use of products or services listed.



Williamstown, MA | Birmingham, AL

Graphic Design:

Jon Gulley, Dane Fay, John Corey, Evelyn Haddad, Chris Sobolowski

About This Guide

This high-quality guide is offered to you by the Oregon Department of Fish and Wildlife through its unique partnership with J.F. Griffin Publishing, LLC.

The revenue generated through ad sales significantly lowers production costs and generates savings. These savings translate into additional funds for other important agency programs.

If you have any feedback or are interested in advertising, please contact us at 413.884.1001 or at www.JFGriffin.com



This guide is available online at

eRegulations.com

LICENSE REQUIREMENTS

License Requirements

All Hunters

- Must have a valid hunting license.
- Hunting licenses are valid through December 31 of each year.
- No one may possess more than one valid annual hunting license.
- Any hunter with a valid Oregon or Idaho hunting license may hunt in the waters or on the islands of the Snake Rvr, where the river forms the boundary between the two states. All laws and rules of the respective states apply.
- To hunt big game you must have in possession a big game tag valid for the dates, area, and species being hunted.
- Certain licensing exceptions apply to youth, active duty military, veterans, and landowners. See pages 10, 19-22.
- Any documents in possession, either electronic or in hard copy, must be accessible immediately upon request by department staff or law enforcement.

Oregon Residency Requirements

- To qualify as an Oregon resident, you must reside in Oregon for at least six consecutive months (excluding temporary absence) immediately prior to applying for a license,
- tag, or permit. See page 88 for complete definition.
- Submitting a false application is a crime.

New modernized Electronic Licensing System for 2019: Verify your account now!

HUNTERS WHO HAVE PREFERENCE POINTS or other certifications/statuses that remain in effect (Pioneer license, disability permit, Northwest Goose certification, license suspension) need to verify their account in ODFW's new licensing system before purchasing their first document.

You can verify your account online at MyODFW. com, in the app or at a license sales agent or ODFW office. Provide your last name and one of the following:

- Hunter/Angler ID# (now called the ODFW ID#) which is printed on all licenses and tags from 2018 and prior years.
- 2. Phone number associated with account; or
- 3. Email associated with account.



Need help? Visit a license sales agent/ODFW office and ask them to find you in the system, or contact ODFW.

Customers who did not purchase an annual hunting or fishing license in 2016, 2017, or 2018 and don't have preference points or other statuses in effect should just open a new account by choosing "I am a new customer."

ARE YOU PREPARED FOR AN INJURY IN THE FIELD?

Most first aid kits are unfit for hunting, fishing, and shooting sports.

Unlike other first aid kits, ours are:

- Designed by an EMT/Sportsman for hunting, fishing, and shooting
- UV tested to help prevent animals from seeing you
- Only includes top quality supplies
- Lightweight and compact

For more information visit: www.DTLGear.com





Report On Your Deer and Elk Tags by the Deadline to Avoid \$25 Fee!

Deadlines:

For all hunts that end April 1 - Dec. 31, 2019, the deadline is Jan. 31, 2020

For all hunts that end Jan. 1 - March 31, 2020, the deadline is April 15, 2020

Hunters that report on time are entered to win a special big game tag of their choice (deer, elk or pronghorn antelope). This special tag allows the hunter an extended season and expanded hunt area.

Report online at myodfw.com under the "Hunting" menu.



Take It Outside



8 OREGON LOCATIONS

Albany

1351 Waverly Dr. SE (541) 928-5400

Medford

1710 Delta Waters Rd. (541) 732-3700

Bend

63492 Hunnell Rd. (541) 693-5000

Portland

9401 SE 82nd Ave (503) 777-8700

Hillsboro

18645 NW Tanasbourne Dr. (503) 844-9100

Roseburg

2122 NW Stewart Parkway (541) 673-0200

Klamath Falls

1863 Avalon Street (541) 273-3000

Salem

1260 Lancaster Dr. SE (503) 589-0800

















KILLIK

LICENSE, TAG, AND PERMIT FEES

HOW TO BUY LICENSE, TAGS OR PERMITS

There are three ways to buy a license, tags and/or apply for controlled hunt:

- Buy online at MyODFW.com and choose electronic documents; carry them on the MyODFW app on your smartphone or tablet
- Buy online and choose paper documents; print on regular paper at home
- Buy from a license sales agent or ODFW office that sells licenses; they can print your documents on regular paper or help you purchase electronic documents

RESIDENT SENIOR AND PIONEER

DESCRIPTION	RESIDENT	NONRESIDENT
LICENSES		
Senior Hunting (age 70 and 5 years Oregon residency)	\$21.50	N/A
Senior Combination Hunting and Angling (age 70 and 5 years Oregon residency)	\$44.50	N/A
Pioneer Combination - Hunting, Angling, and Columbia Rvr Basin Endorsement (age 65 and 50 years Oregon residency)	\$6.00	N/A
TAGS		
Pioneer Elk	\$25.00	N/A

Y	OUTH

100111		
DESCRIPTION	RESIDENT	NONRESIDENT
Youth License (12-17 years old) - Includes Hunting, Angling, Shellfish and Columbia Rvr Basin Endorsement	\$	10.00
Youth Sports Pac - Includes Combination Hunting, Angling, Shellfish License, Combined Angling Harvest Tag, Upland Game Bird and Waterfowl Validations, plus a General or Controlled Deer, General or Controlled Elk, Cougar, General or Controlled Bear, and Spring Turkey tag. A Youth Sports Pac also includes the Columbia Rvr Basin Endorsement.	\$55.00	N/A

All fees are non-refundable.

- You can only get a duplicate of a paper tag at ODFW offices and License Agents. Hunting licenses may be exchanged for a Combination or Sports Pac within 90 days of purchase. Tags cannot be exchanged after the season starts. The fee charged for the tag that was lost, destroyed or stolen is \$2.00.
- ** All boats (non-motorized 10 ft.+ and out-of-state) must purchase and carry an AIS Permit. Oregon registered motorboats pay with valid registration decals.

BIG GAME LICENSES AND TAGS

DESCRIPTION	RESIDENT	NONRESIDENT
LICENSES		`
Hunting	\$33.50	\$167.00
Sports Pac - Includes Combination Hunting and Angling/Shellfish License, Combined Angling Harvest Tag, Upland Game Bird and Waterfowl Validations, plus a General or Controlled Deer, General or Controlled Elk, Cougar, General or Controlled Bear, and Spring Turkey tag.	\$188.50	N/A
Combination Angling and Hunting	\$69.00	N/A
TAGS		
Black Bear	\$	16.00
SW Additional Bear \$16.00		16.00
Cougar	\$	16.00
Additional Cougar	\$	16.00
Deer	\$27.50	\$430.50
Elk	\$48.00	\$571.00
Bighorn Sheep	\$138.00	\$1,469.50
Pronghorn Antelope	\$50.00	\$384.00
Rocky Mountain Goat	\$138.00	\$1,469.50

OTHER PERMITS AND APPLICATIONS

DESCRIPTION	RESIDENT	NONRESIDENT
Duplicate (Paper Licenses Tags, Permits)*	\$2.00	
Wildlife Area Parking Permit - Daily	\$10.00	
Wildlife Area Parking Permit - Annual	\$30.00	
Controlled Hunt Application - Big Game	\$8.00	
Aquatic Invasive Species Prevention Permit - Nonmotorized Boats**	\$7.00	
Aquatic Invasive Species Prevention Permit - Motorized Boats**	N/A \$22.00	
Oregon Disabilities Hunting And Fishing Permit - Contact ODFW Salem Hq	FREE	

ACTIVE DUTY UNIFORMED SERVICE MEMBERS AND DISABLED VETERAN

DESCRIPTION		RESIDENT	NONRESIDENT
	LICENSES		
Uniformed Services Hunting		\$17.00	\$33.50
Disabled Veteran Combination - Includes Columbia Rvr Basin Endorsement		FREE	N/A
	TAGS		
Uniformed Service Cougar		\$16.00	
Uniformed Service Black Bear		\$16.00	
Uniformed Service Deer	General Season	\$27.50	\$27.50
Uniformed Service Deer	Controlled Season	\$27.50	\$430.50
Uniformed Service Elk	General Season	\$48.00	\$48.00
Official field Service Elk	Controlled Season	\$48.00	\$571.00
Uniformed Service Pronghorn Antelope		\$50.00	\$384.00
Disabled Veteran Elk		\$25.00	N/A

CONTROLLED HUNT APPLICATION DEADLINE

TAG NAME	DEADLINE
Spring Black Bear	Feb. 10
Results Available	Feb. 20
All Others Big Game Tags	May 15
Results Available	June 20

TAG SALE DEADLINES AND SPORTS PAC PICKUP DATES

TAG NAME	DEADLINE	
Bighorn Sheep (Controlled)		
Rocky Mt Goat (Controlled)		
Black Bear (Controlled)	Day before earliest hunt period opens	
Pronghorn Antelope (Controlled)	Day before earliest fulfit period opens	
Deer (Controlled)		
Elk (Controlled)		
Deer or Elk Archery (General)	Aug. 23	
Western Oregon Deer Centerfire (General)	Sept. 27	
Black Bear (General)	Sept. 27	
Bear (SW Additional)	No Deadline*	
Cascade Elk Centerfire (General)	Oct. 11	
Cougar (General)	Sept. 27	
Cougar (Additional)	No Deadline*	
Rocky Mt Elk Centerfire, 1st Season (General - Limited Open Area)	Oct. 22	
Rocky Mt Elk Centerfire, 2nd Season (General)	Nov. 1	
Coast Elk Centerfire, 1st Season (General)	Nov. 8	
Coast Elk Centerfire, 2nd Season (General)	Nov. 15	

Tags may be purchased or obtained after the deadline date through ODFW's headquarter office, regional offices, and some district offices; provided an affidavit is signed and a \$25.50 fee for a tag purchased after the deadline is paid.

* Hunters must purchase the general season tag for that species prior to the deadline to be eligible for the additional tag.





contact: archerybros@msn.com

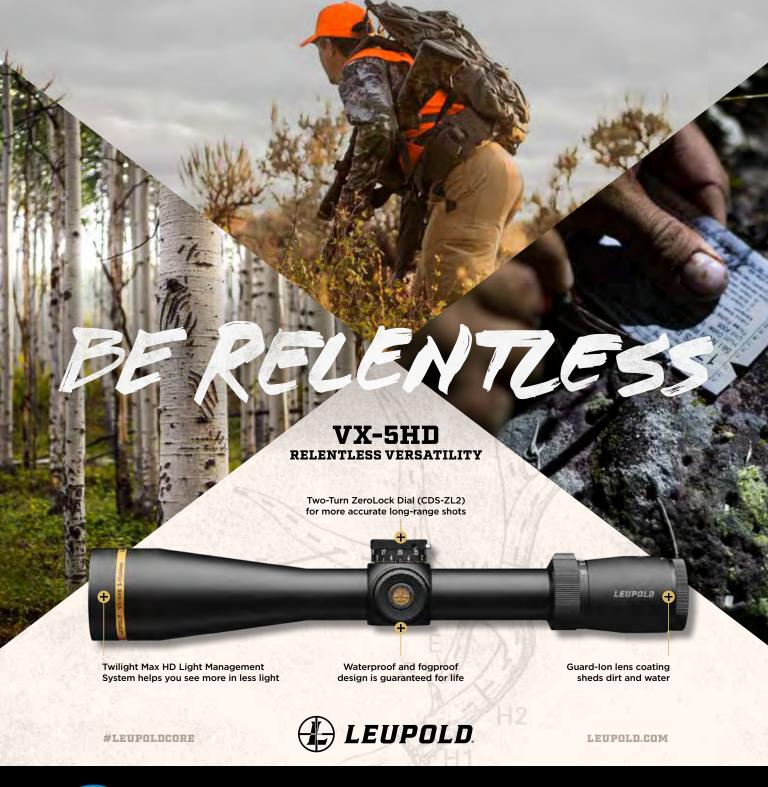
TAG REQUIREMENTS

HUNTING TAG REQUIREMENTS

HUNTING SEASON	TAG REQUIRED	ANNUAL TAG POSSESSION	
General Archery hunting — Deer	Deer Archery Tag		
Western Oregon General Deer Centerfire Firearm	Western Oregon Deer Tag	Persons may obtain only one of these tags. ¹	
Controlled Deer Centerfire Firearm, Muzzleloader, or Archery (100 series)	Controlled 100 Series Deer Tag		
Controlled Deer (600 series)	Controlled 600 Series Deer Tag	Persons may obtain one 600 series controlled deer tag in addition to one 100 series (general or controlled). ¹	
General Archery hunting — Elk	Elk Archery Tag		
General Cascade Elk Centerfire Firearm	Cascade Elk Tag		
General Coast Elk Centerfire Firearm First Season	Coast Elk - First Season Tag		
General Coast Elk Centerfire Firearm Second Season	Coast Elk - Second Season Tag	Persons may obtain only one of these	
General Rocky Mt Elk Centerfire Firearm First Season	Rocky Mt Elk - First Season Tag	tags. ¹	
General Rocky Mt Elk Centerfire Firearm Second Season	Rocky Mt Elk - Second Season Tag		
Controlled Elk Centerfire Firearm, Muzzleloader, or Archery (200 series)	Controlled 200 Series Elk Tag		
Controlled Pronghorn Antelope (400 series)	Controlled Pronghorn Antelope Tag	Persons may obtain only one controlled pronghorn tag through the controlled hunt drawing. ¹	
Controlled Rocky Mt Goat (900 series)	Controlled Rocky Mt Goat Tag	Persons may obtain only one controlled Rocky Mt Goat Tag in a lifetime. ¹	
Controlled Spring Black Bear (700 series)	Controlled Spring Bear Tag	Persons may obtain one Controlled	
General Black Bear	General Fall Black Bear Tag	Spring Black Bear Tag ¹ , one General Season Black Bear Tag and one SW	
SW Additional Bear	SW Additional	Additional Bear Tag.	
Controlled Bighorn Sheep (500 series)	Controlled Bighorn Sheep Tag	Persons may obtain only one Controlled Bighorn Sheep Ram Tag in a lifetime. ¹	
General Cougar	General Cougar Tag	Persons may obtain one General Season Cougar Tag and one Additional Cougar Tag.	
Additional Cougar	Additional Cougar Tag		
Western Gray Squirrel	No tag required Refer to season dates on page 63.		
Unprotected Mammals	No tag required. No closed season or bag limit. See definitions on page 88		
Furbearers	See Oregon Furbearer Trapping and Huntin	D 1 2	

¹ Leftover, premium, auction, raffle, take a friend hunting, and mandatory reporting incentive tags are all in addition to Controlled Hunt Tags.

² Any person hunting or trapping furbearing animals (Definition on page 87) must possess a valid Furtaker's License or Hunting License for Furbearers.





fishermans-marine.com

PORTLAND / DELTA PARK 1120 N. Hayden Meadows Dr. Portland, OR 97217 (503) 283-0044 TIGARD 10355 SW Cascade Ave. Tigard, OR 97223 (503) 549-5061 OREGON CITY 1900 SE McLoughlin Blvd. Oregon City, OR 97045 (503) 557-3313 Mention this ad when you buy any Leupold VX-5HD at Fisherman's Marine 8 Outdoor and get a Leupold Pro Gear 30-liter dry bag FREE.



HUNTING = FISHING = CAMPING = HIKING = RAIN GEAR = CRABBING & CLAMMING = BOATING

LANDOWNERS

Landowner Specific Rules and Regulations

- A resident does not need a license to hunt on land upon which the person resides and is owned by the person or a member of the person's immediate family, unless they are hunting for a species for which a tag is required or are applying for big game tags.
- A landowner or landowner agent does not need a hunting or trapping license to take predatory animals on land they own, lease, lawfully occupy, possess, or have charge or dominion over.
- Landowners or their agents may hunt predatory animals with a spotlight, and from a vehicle on lands that they legally own or occupy.

Landowner Preference Program

• Landowners with a minimum of 40 contiguous acres may qualify for controlled hunts tags on their property. In order to qualify, lands must be registered with ODFW and hunters must apply for hunts through the controlled hunt system. Registration and further information on the Landowner Preference Program can be found at: http://www.dfw.state.or.us/resources/hunting/big_game/

controlled_hunts/landowner.asp or by contacting ODFW Controlled Hunts at 503-947-6102. Registration packets can also be acquired through local ODFW offices.

- Beginning in 2019 landowners will be able to renew registrations and complete tag distributions online.
- LOP tags are only valid within the registered property boundaries for which the tag is issued.
- All landowners and eligible applicants must purchase controlled hunt application prior to the deadline. Applications for LOP tags must indicate a landowner preference hunt choice on their application.

LOP Tag Limits

- Antelope hunts with an either sex or a
 one doe or fawn bag limit are available to
 landowners or immediate family through the
 LOP program. All LOP antelope tags will be
 limited to a doe/fawn bag limit.
- LOP tags are not available for 223T or Aug. 1 – Dec. 31 youth elk hunts. In the following hunts LOP tags will be limited to five tags or 10% of the total controlled hunt tags, whichever is greater: elk hunts; 252A1, 254R1, 254Y1, 255R1, 255Y1, 256R1 and 256Y1: buck deer hunts; 141C, 142B, 154C, 156R2, 157A, 165R, 168R2, and 170R3.
- In addition to the hunts listed, buck mule deer LOP tags may be limited in WMUs below Population Management Objective. The list of affected mule deer buck hunts will be available starting May 1 of each year.

LOP TAGS ALLOWED PER SERIES

	I LIV SLIVILS					
TAGS	ACREAGE	HUNT TYPES				
2	40^{1}	Antlerless deer, antlerless elk, and all hunts occurring in western Oregon				
2	160 ²	All Hunts				
3	1,2002	All Hunts				
4	2,500 ²	All Hunts				
5	5,0002	All Hunts				
6	10,000 ²	All Hunts				
8	20,000 ²	All Hunts				
10	40,0002	All Hunts				
12	80,0002	All Hunts				
14	160,000+2	All Hunts				

- ¹ Must be contiguous/connected acreage.
- ² Must be minimum of 160 contiguous/ connected acres.

LOP ELIGIBLE HUNTS AND DEADLINES

	LOP DEADLINES				
LOP ELIGIBLE HUNT SERIES	PURCHASE OF CONTROLLED HUNT Application	LANDOWNER REGISTRATION/TAG DISTRIBUTION FORMS*	TAG PURCHASE		
100 series deer (limited)	May 15	May 15	Day Before Hunt		
100 series deer	Day before hunt	Sept. 15	Day Before Hunt		
200 series elk (bull and either sex)	Day Before Hunt	Sept. 15	Day Before Hunt		
200 series elk (antlerless)	Day Before Hunt	Day Before Hunt	Day Before Hunt		
200 series elk (Long Duration Youth)	LOP not available	LOP not available	LOP not available		
200 series elk (limited)	May 15	May 15	Day Before Hunt		
200 series elk (Leftover limited tags)	Sept. 15	Sept. 15	Day Before Hunt		
400 series pronghorn	Day Before Hunt	Day Before Hunt	Day Before Hunt		
600 series deer	Day Before Hunt	Day Before Hunt	Day Before Hunt		



Find it

ON ONE OF OUR PROPERTIES



36

AMERICAN

FARM+RANCH

Real Estate SPECIALISTS in:

HUNTING • RECREATION • RANCHING • FARMING • INVESTMENT

The Whitney Land Company has been providing professional real estate services in Oregon, the Pacific Northwest and throughout the Rocky Mountain states for more than 47 years

101 SE 3rd Street, Pendleton, OR 97801 • Farms@WhitneyLandCompany.com 541.278.4444 • WhitneyLandCompany.com

CONTROLLED HUNT APPLICATIONS AND TAGS

What is a Controlled Hunt?

Unlike general season hunts where anyone can buy a tag over-the-counter, controlled hunts are limited entry hunts that require you to apply in advance for the opportunity to draw a tag in ODFW's controlled hunts drawing. Much of Oregon's deer and elk hunting is limited entry - along with all pronghorn antelope, bighorn sheep and Rocky Mt goat hunting.

How Does the Controlled Hunt Draw Work?

For deer, elk, pronghorn and spring bear hunts (Premium Hunts excluded), most tags (75%) are awarded to those first choice applicants with the most preference points. The remaining 25% are awarded randomly amongst all first choice applicants, so everyone that applies always has a chance to draw their first choice hunt. If tags remain

after all first choice applicants have been successful, then remaining tags are distributed randomly amongst all second choice applicants, and so on through fifth choice applicants if tags remain. Preference points are not considered in selection of application choices two through five.

For bighorn sheep, Rocky Mt goat, and premium hunts, there are no preference points, all tags are awarded based on a random draw.

Controlled hunts are divided into hunt series based on species, and then further divided into hunt numbers based on location. Hunters can apply for one hunt number in each hunt series each year as their first choice.

Hunt Series:

- 100 Buck Deer
- 200 Elk
- 400 Pronghorn Antelope
- 500 Bighorn Sheep
- 600 Antlerless Deer
- 700 Spring Black Bear
- 900 Rocky Mountain Goat
- L Premium Deer
- M Premium Elk
- N Premium Pronghorn Antelope

Preference Points Explained

Every year you do not draw your first choice hunt you get a preference point, which increases your odds in future years. If you draw your first choice hunt, your preference points are reset to zero whether or not you actually purchase the tag. One exception to this is for Pioneer License holders, who have their points reset to one rather than zero when they are successful in drawing their first choice hunt. Preference points are tracked by your ODFW ID# and are maintained until you are successful in drawing your first choice hunt for a series.

If you cannot hunt this year, or choose to hunt in a general season, apply for a point saver to gain a preference point and increase your odds in future years. You must have a hunting license. If you do not go through the draw, you can also apply for a point saver for each hunt series July 1 through November 30. Point saver hunt numbers always end in 99 (i.e. use hunt number 199 when applying for a buck deer point saver, 299 when applying for an elk point saver, etc.). You cannot apply for other hunt choices within the same series if you apply



for a Point Saver (i.e. no second choice hunt selections are permitted).

Youth nine years of age or older can apply for Point Savers provided they have a social security number and a valid Youth License. Youth applying for Point Savers cannot apply for a First Time Youth tag in the same series in the same year.

How Do I Apply for a Controlled Hunt?

Step 1: Choose a hunt.

Controlled hunts are broken down by species and location. All hunts are listed by hunt series in the hunt tables, and each hunt has a unique hunt number. You may select up to five hunt choices per series (1st choice, 2nd choice, 3rd choice, etc.). Most tags run out after the 1st choice drawing. Keep in mind that your first choice hunt is the most critical because preference points and the 25% pool only apply to first choice hunts.

You can get an idea of your odds of drawing a hunt by looking at the Big Game Regulations, where you will see the number of tags and

number of 1st choice applicants from the previous year. Tag numbers and applicants can change from year to year, but usually not by huge amounts.

Step 2: Decide if applying as an individual or in a party.

Many hunters choose to join together with family and friends and apply for a hunt as a party. This means that either everyone in the party will draw a tag, or no one will. Parties will not be split if the nonresident maximum is reached for any hunt. Parties composed solely or partially of nonresidents will not be eligible to receive tags in a hunt after the nonresident maximum is reached. When applying as a party, all applicants must purchase separate applications and individual preference points are combined and then averaged for the group (averages of .51 and above will be rounded up, and averages of .50 and below will be rounded down). You must indicate whether you are applying as a party member or party leader. The party leader must apply before the party member(s). Party members must include the party leader's ODFW ID# on their applications, and the party leader's choices will apply to the entire group. There are no party applications for bighorn sheep, Rocky Mt goat or premium hunts.

Step 3: Get a hunting license.

To apply, you must first purchase an annual hunting license. You can purchase the hunting license at the same time you apply for a controlled hunt. You can buy a license and apply online, at a license sales agent, and at ODFW offices that sell licenses.

Step 4: Complete your application and apply by February 10th for spring bear, and May 15 for all other big game species.

Once you have completed steps 1–3 above, you are ready to apply for your tag! Get your application right — simple mistakes can derail your chances of drawing a tag. Triple-check your hunt number (and party leader's number if applying with others) to make sure they are correct. If applying at a license sales agent, check your application before you leave the store and get a receipt showing your hunt choices. Keep your receipt for proof of application. If you chose to apply online on your own device, check your controlled hunt application in your online account to verify it is correct.

An error can be corrected if done by June 1. A controlled hunt application that needs to be changed can be done in the customer's online



CONTROLLED HUNT APPLICATIONS AND TAGS

account by the customer through June 1. The customer can make as many changes as they want with no additional fees. If you choose to go to an ODFW office or a license agent there will be a \$2.00 handling fee for each time a controlled hunt application is changed.

Step 5: Wait for draw results.

Results (successful or unsuccessful) will be made available by February 20 (spring black bear) and June 20 (big game). Check draw results by visiting the My Hunter Information page at MyODFW.com or call Controlled Hunts 503-947-6102 or 1-800-708-1782 (in Oregon only).

Step 6: After the draw.

If you drew the tag, congratulations! But don't forget to claim your tag before the first hunt period begins. If you purchased a Sports Pac, you still need to pick up the tag for your particular hunt.

If you didn't get your first choice hunt, you now have a preference point for that hunt series for next year's draw. Points are affiliated with a hunt series, not a particular hunt number, so even if you change your mind and choose a different hunt next year, the point goes with you.

Hunters have the option of deciding whether or not they want to purchase the tag for the hunt choice drawn, but if their first choice hunt is drawn they will lose their preference points.

If you did not draw a tag check out general season opportunities.

Step 7: Report your results.

Don't forget to report the results of your hunt! See page 4 for details.

Leftover Controlled Tags

There are very few leftover tags and they typically sell out within a few minutes. Leftover spring bear tags go on sale Mar. 15 at 10:00 am (PST), leftover tags for all other big game species go on sale July 1st at 10:00 am. Starting in 2019 Leftover tags will only be sold online. For more information please go to: MyODFW.com

Cancelled Hunts

It is rare but occasionally hunts are canceled in response to an unexpected event such as winter kill or disease outbreak. Information about any cancelled hunts will be made available by Apr. 15. An email will be sent to all applicants who apply for a hunt that is cancelled by Apr. 15, stating the hunt applied for has been cancelled and detailing their options. If ODFW does not receive a response from the applicant, their second hunt choice will become their first choice. If that hunter is successful in the draw, no preference points are awarded and existing preference points will return to zero. If unsuccessful, applicants will receive a preference point.

Nonresident Applicants

A maximum of 3% of tags for pronghorn antelope and controlled black bear hunts, and a maximum 5% of tags for controlled deer and controlled elk hunts can be issued to nonresidents. No less than 5% and no more

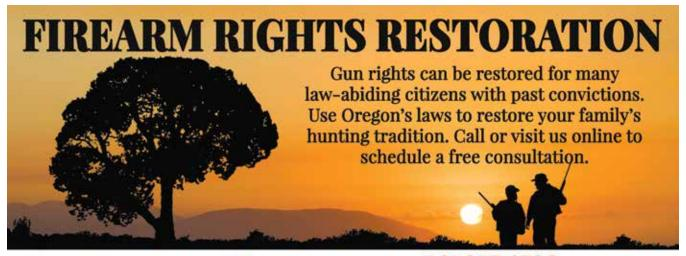
than 10% of all bighorn sheep and Rocky Mt goat tags will be issued to nonresidents. Less than the maximum percentage may be issued, as nonresident applications receive no preference other than existing preference points in the drawings. The Guides and Outfitters Program impacts the number of nonresident tags available in the drawing.

Guides and Outfitters

As enacted by the 1997 Oregon State Legislature, the Guides and Outfitters Program provides guides and outfitters with the opportunity to market nonresident tags. A number of tags equal to one-half the nonresident tags drawn in the previous year are available through this program. Guides certified by the Oregon State Marine Board submitted applications and competed for the right to market these tags. Tags not sold to guides by Apr. 15 are available in that year's big game drawing. Information on Guides and Outfitters can be obtained from Oregon State Marine Board in Salem, 503-378-2633.

Additional Controlled Hunt Information

For more detailed information on how the drawing works, or to check your preference points or success in the draw visit **MyODFW. com**. Controlled Hunt staff will also be available during regular business hours by calling 503-947-6102 or 1-800-708-1782 (in Oregon only).



LohrkeLaw

541.357.6788

RestoreYourRights.com

188 West B Street Bldg P, Springfield, OR

GENERAL HUNTING REGULATIONS

General Hunting Regulations

Shooting Hours

Game mammals may only be hunted from 1/2 hour before sunrise to 1/2 hour after sunset.

Aircraft, ATVS, Boats, Drones, Vehicles

It is unlawful to:

• Hunt or harass any wildlife from a motorpropelled vehicle.

- Hunt within eight hours of having been transported by, communicating with, or having received information on the location of a game mammal from an aircraft.
- Use drones for the following purposes:
 - » Hunting, trapping, or angling.
 - » Aiding hunting, trapping, or angling through the use of drones to harass, track, locate or scout wildlife.
 - » Interfering in the acts of a person who is lawfully hunting, trapping or angling.
- Operate or be transported by a motorpropelled vehicle in violation of a Cooperative Travel Management Area restriction. This includes electric assisted

bicycles, and aircraft, except for those landing on a designated air strip.

- Operate a snowmobile or ATV, unless firearms and bows are unloaded except for the following circumstances:
 - » A person who is licensed to carry a concealed handgun in Oregon
 - » A current or honorably retired law enforcement officer

For this regulation "unloaded" means:

- » Revolver no live cartridge in the chamber that is aligned with the hammer
- » Muzzleloader not capped or primed
- » Bow all arrows in the quiver
- » All Other Firearms no live cartridge in the chamber


See ORS 821.240 for complete statute language.

- Cast an artificial light from a motor vehicle while in possession of a weapon; or cast an artificial light upon a game mammal, predatory animal, or livestock from within 500 feet of a motor vehicle while in possession of a weapon.
- Shoot game mammals from or with the help of any motorboat or sailboat unless the motor has been shut off and/or sail furled and movement caused by any motor or sail has stopped.

Prohibited Methods

It is unlawful to:

- Hunt or shoot from or across a public Rd, Rd right-of-way or railroad right-of-way, except persons legally hunting on Rds closed to use of motor vehicles by the public.
- Hunt for or kill any wildlife for another person.
- Hunt any game mammal with dogs, except western gray squirrel.
- Hunt, locate, or scout for the purpose of hunting any wildlife with infrared or other night vision sight or equipment except trail cameras.
- Use an artificial light for hunting any wildlife, except raccoon, bobcat and opossum provided the light is not cast from or attached to a motor vehicle. This includes laser sights or any other sights which project a beam to the target, including scopes with electronic rangefinders and scopes that receive information from a rangefinder or any electronic device. This does not include battery operated sights which only light the reticle.
- Take game mammals with trap or snare.
- Use any poisoning, immobilizing, or tranquilizing drug or chemical to hunt or kill any game mammal.



GENERAL HUNTING REGULATIONS

Trespass

It is unlawful to hunt on private property without permission from the landowner. See ORS 105.700 and 498.120.

The duty to retrieve and to not waste does not justify otherwise criminal conduct including but not limited to trespass.

Hunting Prohibited

It is unlawful to:

 Hunt with a centerfire rifle during the deer and elk seasons and dates in the Wildlife Management Units listed in the table below without a used or unused deer, elk, pronghorn antelope, bighorn sheep, or Rocky Mountain goat tag valid for the dates and area being hunted.

Remember, party hunting is illegal. A hunter must have an unused tag to hunt a game mammal for which a tag is required.

of the Oregon Department of Fish and Wildlife, or any person authorized to enforce wildlife laws.

- · Hunt protected wildlife.
- Disturb or remove traps or snares of any licensed trapper while that person is trapping on public lands or on other land by landowner's permission.
- Disturb, damage, remove, alter, or possess any official ODFW signs.
- Knowingly provide false information to Department or Commission on any report required by law.
- Counsel, aid or assist in any violation of the wildlife laws, or share in any of the proceeds of such violation by receiving or possessing any wildlife. Any person who violates this rule shall incur the penalties provided for the person guilty of such violation.

Hunter Orange

No person younger than 18 years of age shall hunt with any firearm for any game mammal or upland game bird (excluding turkey) unless the person is wearing in a manner visible from all directions a hat or exterior garment of hunter orange.

Disguising Sex, Waste, Sale It is unlawful to:

- Disguise the sex or kind of any wildlife while in the field or in transit from the field.
- Possess the meat or carcass of any deer, elk, pronghorn antelope, bighorn sheep, or Rocky Mt goat without evidence of sex while in the field, forest, or in transit on any of the hwys or premises open to the public in Oregon, except processed or cut and wrapped meat. Hunters must choose one of two options for proving sex for deer, elk, pronghorn, bighorn sheep, and mountain goat:
 - » Option 1: The animals head or scalp from the eyes to the ears including the antlers or horns for males.
 - » Option 2: A reproductive organ (testicle, penis, udder or vulva) attached to a major portion of meat. For white-tailed deer only hunts and mule deer only hunts, the tail must be retained for proof of species.
 Note: Option 1 must be used for deer and

Note: Option 1 must be used for deer and elk hunts with antler point restrictions.

Waste any game mammals or edible

- Waste any game mammals or edible portions thereof, except that meat of cougar need not be salvaged. See definition on page 88. All wildlife crippled or killed in the field must be retrieved immediately, if possible, and kept by the hunter in the field. The duty to retrieve and to not waste does not justify otherwise criminal conduct including but not limited to trespass.
- Sell, trade, barter, exchange, or offer for sale, trade, barter, or exchange, any game mammal or parts thereof except as identified in Oregon Administrative Rule 635, Division 200.

Tagging

There are two options for tagging game mammals for which a tag is issued, paper tags and electronic tags. Hunters must choose one option at the time of purchase.

Paper Tags:

- The owner of a game mammal tag that kills a game mammal for which a paper tag is issued, shall immediately validate the tag by writing on the tag, in ink, the date and time of harvest, and the Wildlife Management Unit where harvest occurred; and attach the tag in plain sight securely to the game mammal.
 - » To keep the tag legible, one option is to place it in a plastic bag to protect it.
 - » Paper tags are not valid until signed.
 - » It is unlawful to have in possession an unsigned tag and/or reproduction/photocopied tag(s).

Electronic Tags:

- When the owner of any game mammal tag kills a game mammal for which an electronic tag is issued the owner shall immediately validate the tag by pressing the validate button on the image of the tag in the Department's Electronic Licensing System mobile application. At the time of validation a confirmation number will become visible.
 - » In addition to validating a tag electronically, the tag owner's name, date of birth, ODFW ID number, harvest date, and confirmation number must be written in ink on material of the tag owner's choice (options include flagging tape, duct tape, and paper in a plastic bag to protect it), and attached in plain sight securely to the game mammal.

All Tags:

- The required information, or paper game mammal tag, must be maintained in legible
- condition at all times.
- The tag must be kept attached to the carcass or remain with any parts as long as any parts are preserved.

Possession and Transportation

- When a game mammal or part thereof is transferred to the possession of another person, including a meat processor or taxidermist, a written record shall accompany such transfer and include:
 - » A description of the game mammal or part being transferred;
 - » The name, address, date of birth, and ODFW ID number of the person who originally tagged the animal;
 - » The issued date and time of a paper tag or the confirmation number of an electronic tag; and
 - » The date and time of harvest.
 - » The written record shall remain with

CENTERFIRE RIFLE RESTRICTIONS

SEASON (2019 DATES)	WILDLIFE Management Units
Eastern OR Controlled Buck Deer (Sept. 28-Oct. 9)	31-77
Cascade Bull Elk (Oct. 12-18)	16, 19, 21, 22, 29-31, 34, 39, portions of 33 and 77 W of Hwy 97
Rocky Mt Bull Elk 1st Season (Oct. 23-27)	32, 35-38, 40-64, 66, 69, 72, 74-76, portions of 33 and 77 E of Hwy 97
Rocky Mt Bull Elk 2nd Season (Nov. 2-10)	32, 35-38, 40-64, 66, 69, 72, 74-76, portions of 33 and 77 E of Hwy 97
Coast Bull Elk 1st Season (Nov. 9-12)	10-15, 17, 18, 20, 23-27
Coast Bull Elk 2nd Season (Nov. 16-22)	10-15, 17, 18, 20, 23-27

- Hunt on any refuge closed by state or federal government.
- Hunt within corporate limits of any city or town; public park or cemetery; or on any campus or grounds of a public school, college, or university.

Other Restrictions

It is unlawful to:

- Refuse inspection of any license, tag, or permit, and any wildlife taken, by an employee of ODFW, any person authorized to enforce wildlife laws, or a landowner or agent of the landowner on their land.
- Refuse inspection of any gear used for the purpose of taking wildlife by an employee

such game mammal or part so long as the same is preserved (see Wildlife Transfer Record Form on page 82). The original tag should remain with the portion of the animal retained by the hunter.

- All game mammals in possession in the field or forest or in transit more than 48 hours after the close of the open season for such mammal must be tagged by ODFW or Oregon State Police.
- No person shall receive or have in possession any game mammal or part thereof which: (1) is not properly tagged;
 (2) was taken in violation of any wildlife laws or regulations; or (3) was taken by any person who is or may be exempt from jurisdiction of such laws or regulations.
- No person shall possess or transport any game mammal or part thereof, which has been illegally killed, found or killed for humane reasons, except shed antlers, unless they have notified and received permission from personnel of the Oregon State Police or ODFW prior to transporting.
- No person shall possess the horns of bighorn sheep or Rocky Mt goat that were not taken legally during an authorized season.
- No person shall sell, lend, or borrow any big game tags.

Parts Ban

Except for the following parts, no person shall import all or parts of a cervid (deer/elk family) carcass into Oregon from another state or country. Common cervid species include deer, elk, moose, and caribou.

The following parts are allowed:

- Meat that is cut and wrapped commercially or privately;
- Meat that has been boned out;
- Quarters or other portions of meat with no part of the spinal column or head attached;
- Hides and/or capes with no head attached;
- Skull plates with antlers attached that have been cleaned of all meat and brain tissue;
- Antlers (including velvet antlers) with no tissue attached;
- Upper canine teeth (i.e. buglers, whistlers, ivories);
- · Finished Taxidermy heads.

Illegal parts brought into Oregon will be confiscated and persons may be liable for disposal expenses.

Chronic Wasting Disease (CWD)

The most important wildlife disease in North America, CWD, is a 100% fatal, infectious, transmissible spongiform encephalopathy (TSE) of deer, elk, and moose. The disease has not been detected in Oregon. In areas where this neurological disease occurs, it is spread by nose to nose contact between animals and through urine, feces and saliva infecting soils and habitats. CWD remains in the soil for an unknown number of years, continuing to infect animals that use infected sites.

Although CWD has not been documented in humans, public health and wildlife officials advise hunters to take precautions when pursuing or handling deer, elk, and moose that may have been exposed to CWD. Basic precautions include:

- Wear latex or rubber gloves when field dressing animals
- Bone out the meat, do not saw through the brain or bone, especially the backbone
- Minimize the handling of brain and spinal tissues
- Avoid consuming the meat from any animal that tests positive for the disease.

If you will be hunting in an area where CWD may occur, more detailed information regarding precautions to take when handling animals that may have been exposed can be found online at https://datcp.wi.gov/Documents/CommonSense.pdf.

Turn in Poachers – Get Cash or Preference Points

The TIP program now offers preference points as an option, instead of a cash reward, for information leading to an arrest or citation for the unlawful take, possession, or waste of big game animals.

The reward varies depending on the species involved in the arrest or citation.

Preference Point Rewards:

- 5 Points Bighorn Sheep, Mountain Goat, Moose, Wolf
- 4 Points Elk, Deer, Pronghorn Antelope, Bear, Cougar

Cash Rewards:

- \$1,000 Bighorn Sheep, Mountain Goat and Moose
- \$500 Elk, Deer and Pronghorn Antelope
- \$300 Bear, Cougar and Wolf
- \$300 Habitat Destruction
- \$100 Upland Birds and Waterfowl
- \$100 Furbearers
- \$100 Game Fish and Shellfish



Report Wildlife and Habitat Violations or Suspicious Activity:

- TIP Hotline: 1-800-452-7888 or *OSP(677)
- TIP E-Mail: TIP@state.or.us (Monitored Monday-Friday, 8 a.m.- 5:00 p.m.)

LEGAL HUNTING WEAPONS FOR GAME MAMMALS

Below are the requirements for weapons that can be used to hunt game mammals. In addition to these restrictions, some controlled hunts or special areas may have further weapon restriction.

General Weapons Provisions for Hunting Game Mammals:

Centerfire firearm

It is unlawful to hunt game mammals with:

- .22 caliber rimfire (except for western gray squirrel).
- · Fully automatic firearms.
- Semiautomatic rifles with a magazine capacity greater than five cartridges (except for western gray squirrel).
- Tracer or full-metal jacket bullets.
- Infrared, night vision, laser or any other sight that projects a beam to the target, including scopes with electronic rangefinders and scopes that receive information from any electronic device.

Shotgun

Shotguns (see definition on page 88) with rifled barrels are considered shotguns when used for hunting game mammals when centerfire rifles or shotguns are legal weapons.

Bow

- Only recurve, long, or compound bows are legal for hunting game mammals.
- Broadheads must be unbarbed and at least 7/8" wide. Broadheads with moveable blades that fold/collapse when withdrawn are not considered barbed. Western gray squirrel may also be hunted with small game arrow points/heads.

It is unlawful to hunt game mammals with:

- Bows having a draw weight of less than 40 pounds (except no minimum draw weight for western gray squirrel).
- Any device secured to or supported by the bow that maintains the bow at full draw.
- Any electronic device attached to the bow or arrow, except lighted arrow nocks that have no function other than to increase visibility of the arrow.

Muzzleloader

During muzzleloader only seasons and 600 series hunts where there is a weapon restriction of shotgun/muzzleloader only or archery/muzzleloader only:

It is unlawful to:

- Use scopes or sights that use batteries, artificial light or energy except for visually impaired hunters with a permit (see page 23). Open and peep sights are legal, including open and peep sights with fiber optics or fluorescent paint on them.
- Hunt with or have in possession while hunting, sabots or bullets with plastic or synthetic parts. Cloth, paper or felt patches are allowed.
- Hunt with centerfire primers as an ignition sources; the muzzleloader must have an open ignition. See definition on page 87.
- Hunt with pelletized powders or propellants. Granular (loose) black powder and black powder substitutes are the only legal propellants.
- Hunt with a revolving action muzzleloader.

During centerfire firearm seasons, hunters may use muzzleloaders with any ignition type (except matchlock), any legal sight, any propellant, or any bullet type provided the weapon meets caliber restrictions for the species.

SPECIES SPECIFIC WEAPON RESTRICTIONS

DEER, PRONGHORN, BLACK BEAR, COUGAR Minimum Centerfire Caliber .22 caliber .40 caliber: Round ball or legal bullet Minimum Muzzleloader Caliber #1 or larger buckshot allowed for deer, bear, and cougar Shotgun #1 or larger buckshot or slugs ELK, BIGHORN SHEEP, ROCKY MOUNTAIN GOAT Minimum Centerfire Caliber .24 caliber Minimum Muzzleloader Caliber .50 caliber: Round ball or legal bullet Elk, slugs only. Shotguns not legal for Bighorn Shotgun Sheep or Rocky Mt Goat

WESTERN GRAY SQUIRREL

Any rifle; handgun; shotgun; muzzleloader; or long, recurve or compound bow.

HELP OREGON WILDLIFE



Hunters have a long history of supporting and conserving Oregon's wildlife. Continue that tradition by switching to non-lead ammunition. Non-lead ammunition is available for most rifles, handguns and shotguns.

High performance non-lead bullets have the same stopping power as lead, but leave fewer bullet fragments that can be swallowed by scavengers and other wildlife. Switching to non-lead ammunition means eagles, scavengers, other wildlife and humans will not be exposed to lead fragments in game meat.

Lead can be harmful to wildlife and humans. A nationwide ban on lead shot for waterfowl hunting is credited with saving millions of ducks, geese and waterfowl from lead poisoning. Birds of prey, scavengers and other wildlife can be harmed by eating meat containing lead fragments.

Do your part to help Oregon wildlife. Get the lead out.



YOUTH HUNTING

YOUTH		
DESCRIPTION	RESIDENT	NONRESIDENT
Youth License (12 - 17 years old) - Includes Angling, Hunting, Shellfish and Columbia Rvr Basin Endorsement	\$10.00	
Youth Sports Pac - Includes Combination Hunting, Angling, and Shellfish License, Combined Angling Harvest Tag, Upland Game Bird and Waterfowl Validations, plus a General or Controlled Deer, General or Controlled Elk, Cougar, General or Controlled Bear, and Spring Turkey tag. A Youth Sports Pac also includes the Columbia Rvr Basin Endorsement.	\$55.00	N/A

Oregon offers numerous youth hunting opportunities intended to promote a safe, enjoyable experience with an increased chance for success. License prices are reduced to make it easier for families to introduce kids to hunting.

Licensing Requirements

- Youth 12 to 17 years of age must purchase a Youth License to hunt, participate in the big game controlled hunt drawing, or purchase preference points.
- Youth 11 years of age and under do not need a license to hunt game birds, small game, or unprotected wildlife.
- Youth 9 to 11 years of age and older may apply for preference point savers through the controlled hunt drawing provided they purchase a Youth License. The free Youth Game Bird Hunting License does not allow a youth to participate in the controlled hunt drawing or apply for preference points.
- Youth between 9 and 12 years of age may possess both a free Youth Game Bird Hunting License and a Youth License.
- A Youth License or Youth Sports Pac purchased by a youth 17 year of age will be valid for the entire calendar year even if the youth turns age 18 before the end of the calendar year.

Hunter Education

Before hunting, youth 17 years of age or younger must:

- Complete a Hunter Education Course (Any U.S. state, Canada or Mexico)
- Have in their possession a Hunter Education Certificate or a department issued document with their Hunter Education Certificate number to hunt anywhere except land owned by their parent or legal guardian. See exceptions under the Mentored Youth Hunter Program.

Hunter Education can be completed with a conventional classroom course or independent study with a hands-on field day. For more information visit: myodfw.com/articles/take-hunter-education-course

Hunter Orange

No person younger than 18 years of age shall hunt with any firearm for any game mammal or upland game bird (excluding turkey) unless the person is wearing in a manner visible from all directions a hat or exterior garment of hunter orange.

Youth Specific Regulations

- No youth 11 years of age or younger may hunt for big game except for youth participating in the Mentored Youth Hunter Program.
- Any youth 13 years of age and under must be accompanied by an adult 21 years of age or older while hunting on property other than land owned by their parent or legal guardian.

Controlled Hunts

- A Youth License is required for a youth to participate in the controlled hunt drawing.
- A youth 11 years of age may apply in the controlled hunt drawing provided the youth is 12 years of age or older and has completed a Hunter Education Course by the time they participate in the hunt.
- Youth 9 to 11 years of age may purchase point saver applications in the controlled hunt drawing provided they possess a valid Youth License.
- Only youth 12 to 17 years of age at the time of the hunt may participate in Youth Controlled Hunts.
- Youth are not limited to applying for Youth Controlled Hunts and may choose to apply for other controlled hunts.

YOUTH CONTROLLED HUNTS (12-17 YEARS OLD)

100 series deerpg 33
200 series elkpg 51
400 series pronghornpg 55
600 series antlerless deerpg 36
700 series bearpg 61

Youth First Time Hunt Program

Resident youth are eligible to receive one buck deer (100 series), one antlerless deer (600 series) and one antlerless elk (200 series) provided they have not previously been successful in the controlled hunt drawing for that series. This program provides an opportunity for families to have a back-up plan that ensures beginning youth hunters will get a chance to hunt even if they are unsuccessful in the controlled hunt drawing.

Who May Apply:

- Resident youth 12 to 17 years of age. Youth 11 years of age may apply if they will be 12 years of age by the time they hunt. Youths may not hunt with "First Time" tags once they turn 18 years of age.
- Youth that applied but were unsuccessful for 100, 200, and/or 600 series controlled hunts in the current year controlled hunt drawing and have never drawn a controlled hunt for that respective series.

Eligible Hunts

- The Youth "First Time" Hunt Program applies to all controlled hunts that meet a minimum tag allocation:
 - » Buck Deer (100 series): at least 201 tags
 - » Elk (200 series) antlerless only: at least 51 tags
 - » Antlerless deer (600 series): at least 51 tags

How to Apply:

- If youth meet the criteria above, submit a Youth "First Time" Program Hunt application to request a tag of their choice. No additional fee is required for this application. See myodfw.com/articles/ hunting-opportunities-youth for an application and a list of qualifying hunts.
- Applications must be received after July 1 and before the hunt begins.

YOUTH HUNTING

- Enter up to five hunt choices per hunt series to ensure receipt of an eligible hunt (see min. tag level, per hunt series above). The hunt choices may be different than the hunt choices made in the unsuccessful controlled hunt drawing.
- Youth will be assigned a tag in the first eligible hunt listed and be able to purchase the tag from a license agent a few days after their application is processed.
- Tag sale deadlines apply.

Important Things to Know:

- Youth must have completed a Hunter Education Course by the time they participate in the hunt.
- A youth loses eligibility for a "First Time" tag in a hunt series once they have been successful for any hunt choice in that series (including youth hunts and LOP tags), except for leftover tags.
- Preference points will not be used if participating in the "First Time" program.
- Youth that have applied for Point Savers in the respective hunt series for the current year are NOT eligible for a guaranteed "First Time" tag.
- Youth must obtain the controlled hunt tag before the hunt begins.
- Adults who apply in a party with a youth in the controlled hunt drawing and are unsuccessful will not receive tags if the youth requests a "First Time" tag.
- Youth can use their "First Time" options in any combination (all in one year, one per year, skip years between tags).
- For elk (200 series) hunts, only those hunts with a minimum of 51 tags and a bag limit of "one antlerless elk" are eligible for the Youth "First Time" Hunt Program.
- Youth can hunt in general seasons and use leftover tags if available without losing eligibility for "First Time" tag.
- "First Time" tags are not extra tags.
- Other hunters with appropriate tags may hunt with youth.
- Youths participating in the "First Time" program are not eligible to participate in the Mentored Youth Hunter Program for that particular hunt for that year.

Mentored Youth Hunter Program

The program gives unlicensed youth the opportunity to receive mentored, one-on-one field training on the ethics, safety, responsibility and enjoyment of hunting while being closely supervised by a licensed adult.

Youth Participation

Resident and nonresident youth may participate in the Mentored Youth Hunter Program, without first passing an approved Hunter Education Program, provided the youth:

- Is 9 to 15 years of age. At age 16, a youth is no longer eligible to participate in the Mentored Youth Hunting Program and must pass an approved hunter education program, possess a Youth License, and appropriate tags.
- Hunts while accompanied by a supervising hunter who is 21 years of age or older and who has a valid license and tag(s) for the dates, area and species being hunted.
- Completes the free annual registration.
 Register Online at: myodfw.com/articles/mentored-youth-hunter-program or at your local license agent.
- Possesses verification of program registration while hunting.
- Follows all hunting regulations.
- Remains under the immediate control of the supervising hunter at all times while the youth is in possession of any legal weapon for the hunt.
- Is wearing a hunter orange exterior garment (shirt, jacket, coat, vest, or sweater) or hat when hunting with a firearm for game mammals or upland birds (except turkey). The exterior garment or hat must have hunter orange visible in all directions (360 degrees).

Supervising Hunter

The supervising hunter shall:

- Have a valid hunting license and tag(s) valid for the dates, area and species being hunted.
- Maintain immediate control of the mentored youth hunter at all times while the youth is in possession of any legal

- weapon for the hunt.
- Ensure that all Oregon hunting regulations are followed.
- Be responsible and accountable for all actions of the mentored youth hunter while engaged in hunting.
- Supervise only one mentored youth hunter at any given time while engaged in hunting.
- Review information on safe hunting practices provided on the Mentored Youth Hunter registration document with the youth being mentored.
- Ensure no more than one legal weapon for the hunt is possessed collectively by the supervising hunter and the youth being mentored at any time while engaged in hunting.

Seasons and Bag Limits

- Any wildlife harvested by the mentored youth hunter shall be counted towards the supervising hunter's bag limit.
- The Mentored Youth Hunting Program is not applicable to designated youth only seasons and hunts.
 - » This is because the mentored youth can only take an animal the supervising hunter could legally harvest and the supervising hunter could not legally harvest an animal during a youth only hunt.

Mentored Youth Preference Points

- Youth participating in the Mentored Youth Hunting Program will receive one mentored youth preference point for each year the youth registers for the program.
- The mentored youth preference points will be "banked" and held in the licensing system with no expiration date. To redeem banked points, see MyODFW.com for more information.
- Once Mentored Youth Preference Points are redeemed, they are converted to the Preference Point System and are subject to the Oregon Administrative Rules that govern preference points.
- Redeemed points must be used at one time and may not be split among controlled hunt series.

For More Information Please Visit: myodfw.com/articles/

mentored-youth-hunter-program

THANK YOU FOR PROTECTING OREGON'S RICH CULTURAL HERITAGE

- Cultural resources in Oregon include both Indian and early Euro-American archaeological sites, burials, and sacred objects.
- Cultural sites are not a renewable resource. Once taken or damaged they are lost forever.
- They are protected by law on public and private land. Disturbing them can lead to serious penalties.
- Further information is available at http://www.oregon.gov/oprd/HCD/ARCH/docs/Brochure.pdf

FIREWOOD ALERT!





Want to help detect pests before an outbreak? Join the Forest Pest Detectors Network. http://pestdetector.forestry.oregonstate.edu/



Western Range Camps, LLC - 1145 So. Blackhawk Blvd, Mt Pleasant, Utah 435-462-5300, www.westernrangecamp.com

UNIFORMED SERVICES AND DISABLED VETERANS

The information on this page is a summary of regulations and opportunities related to Disabled Veterans and active duty Members of the Uniformed Services.

Uniformed Services Members

"Uniformed Services" includes Army,
Navy, Air Force, Marine Corps and Coast
Guard, or their reserve components; the
National Guard or Oregon National Guard,
commissioned corps of the National Oceanic
and Atmospheric Administration, and the
Public Health Service of the United States
Department of Health and Human Services
detailed with the Army or Navy.

Resident

The requirement for a person to reside in Oregon for at least six months to be considered a resident is waived for Members of the uniformed services of the United States who:

- Are permanently assigned to active duty in this state, and their spouse and dependent children; or
- Reside in this state while assigned to duty at any base, station, shore establishment or other facility in this state; or
- Reside in this state while serving as members of the crew of a ship that has an Oregon port or shore establishment as its home port or permanent station.

Nonresident Members of the Uniformed Services

- Must obtain a valid nonresident hunting license
- A nonresident active duty member of the uniformed services may purchase licenses, general season tags, and permits at resident rates. (See Table)
- Pay nonresident tag fees for controlled hunt tags and are subject to nonresident tag limitations (5% for deer and elk).

Tag Sales Deadlines

Active duty members of the uniformed services with Oregon resident status will be permitted to purchase their general season tag after the deadline.

Uniformed Services Active Duty Controlled Hunt Tags

Oregon's active duty members of the uniformed services stationed outside of the state can obtain a controlled deer, elk, or spring bear hunt tag while on leave during the season. To qualify for these tags the individual must be an Oregon resident currently stationed outside of the state.

- To purchase the tag the active members of the uniformed services must provide the following information to the local ODFW District office responsible for issuing the tag:
- » A copy of an active duty military ID.
- » A copy of current leave papers to document they are currently stationed outside of Oregon.

- » A valid Oregon resident hunting license.
- Tags will be issued on a first-come, firstserved basis until the authorized number of tags have been issued.
- Tags may be issued for:
 - » Spring bear hunts, controlled deer or elk hunts with a bag limit of "antlerless", or "spike only", or "antlerless or spike", that have a minimum of 20 tags.
 - » Controlled deer or elk hunts with a bag limit that allows buck deer or bull elk with two or more points on one antler, not counting the brow tine, to be harvested, that have a minimum of 60 tags authorized by the Commission.
 - » Additional tags for active members of the uniformed services for each controlled hunt will not exceed 10% of the tag number authorized by the Commission.
- Active members of the uniformed services Controlled Hunt Tags cannot be authorized for controlled hunts occurring on the Starkey Experimental Forest, Hart Mountain NAR, or Umatilla NWR.
- All hunt specific regulations for the hunt where a tag is issued will apply.
- Tag recipient must pay the standard resident price for the tag.
- Hunter must provide harvest and effort information to the issuing office within five business days after the closing date of the hunt.
- For further information, please contact the ODFW District Office in the location you would like to hunt to make an appointment.

ACTIVE DUTY UNIFORMED SERVICE MEMBERS AND DISABLED VETERAN LICENSES AND TAGS

DESCRIPTION	RESIDENT	NONRESIDENT	
	LICENSES		
Uniformed Services Hunting		\$17.00	\$33.50
Disabled Veteran Combination - Includes Columbia Rvr Basin Endorsement			N/A
	TAGS		
Uniformed Service Cougar		\$16.00	
Uniformed Service Black Bear		\$16.00	
Uniformed Service Deer	General Season	\$27.50	\$27.50
Uniformed Service Deer	Controlled Season	\$27.50	\$430.50
Uniformed Service Elk	General Season	\$48.00	\$48.00
Offition filed Service EIK	Controlled Season	\$48.00	\$571.00
Uniformed Service Pronghorn Antelope		\$50.00	\$384.00
Disabled Veteran Elk		\$25.00	N/A

Disabled Veterans

Disabled Veteran License

To qualify for a free disabled veteran license you must have at least a 25% disabled rating from any branch of the Armed Forces of the United States.

Disabled Veterans are eligible to purchase an elk tag at a reduced price. For an application visit: dfw.state.or.us/resources/licenses_regs/pioneer_veteran_licenses.asp

Disabled Veterans Criteria for Oregon Disabilities Hunting and Fishing Permits

To be considered a person with a disability under the wildlife laws, a disabled veteran must provide: Written proof that the last official certification of record by the United States Department of Veterans Affairs or any branch of the Armed Forces of the United States shows the person to be at least 65% disabled (ORS 496. 018).

See page 23 for more information regarding the Oregon Disabilities Hunting and Fishing Permit program.

DISABILITIES HUNTING AND FISHING PERMIT INFORMATION

Oregon makes hunting and fishing more accessible for people with permanent disabilities.

Who May Apply

In order to be considered a person with a disability under the wildlife laws, a person shall provide either:

- Written certification from a licensed physician, licensed physician assistant or certified nurse practitioner which states that the applicant:
 - » Is permanently unable to walk without the use of, or assistance from, a brace, cane, crutch, prosthetic device, wheelchair, scooter or walker;
 - » Is restricted by lung disease to the extent that the person's forced expiratory volume for one second, when measured by a spirometer, is less than 35 percent predicted, or arterial oxygen tension is less than 55 mm/Hg on room air at rest;
 - » Has a cardiac condition to the extent that the person's functional limitations are classified in severity as Class III or Class IV, according to standards established by the American Heart Association;
 - » Has a permanent, physical impairment that prevents the person from holding or shooting a firearm or bow or from holding a fishing rod in hand; or

- » Has central visual acuity that permanently does not exceed 20/200 in the better eye with corrective lenses, or the widest diameter of the visual field is no greater than 20 degrees; or
- Written proof that the last official certification of record by the United States Department of Veterans Affairs or any branch of the Armed Forces of the United States shows the person to be at least 65 percent disabled (ORS 496. 018).

Accommodations

An "Oregon Disabilities Hunting and Fishing Permit" holder may:

- Hunt from a parked motor-propelled vehicle except on any public road or Hwy, or within Cooperative Travel Management Areas. A public road is the entire right of way of any road over which the public has a right of use. Public roads include, but are not limited to, road related structures that are in the right of way such as tunnels, bridges, or similar structures. Roads on federal, state, or local government lands are public roads. Hunting from a parked motor-propelled vehicle is allowed on private land with the landowner's permission and on public land where offroad travel is permitted.
- Have an able-bodied companion accompany them and kill any animal wounded by the

permit holder. The wounded animal must be killed using a legal weapon for the season and species designated on the tag. The companion must immediately complete the tagging procedure as described on page 16 for the permit holder. The companion is not required to possess a hunting license or tag (OAR 635-065-0090(3)), except a person accompanying a visually impaired hunter is required to possess a valid hunting license and may shoot a game animal on behalf of the hunter while in the presence of the hunter (ORS 198.170).

Assistance From Others

Disabilities listed above must be permanent. A Disabilities Hunting and Fishing Permit will not be issued for temporary disabilities. Permits are valid for five calendar years. To renew a permit, the holder must submit a new, updated application form.

A person who is not visually impaired and who accompanies a hunter who is visually impaired that possesses an "Oregon Disabilities Hunting and Fishing Permit" may:

- assist the hunter in selecting a game animal or bird:
- assist the hunter aiming or sighting a firearm;
 - advise the hunter when to fire a firearm;
- shoot a game animal or bird on behalf of the hunter while in the immediate presence of the hunter; and
- tag and retrieve game animals and birds on behalf of the hunter.

The person accompanying a hunter who is visually impaired is required to possess a valid hunting license and may also hunt game animals or birds if the person possesses the appropriate tags, permits, validations and stamps for the area and time period.

BAG LIMIT FOR HOLDERS OF OREGON DISABILITIES HUNTING AND FISHING PERMIT

ONE DEER DURING BUCK ONLY SEASONS:							
Biggs Columbia Basin Hood Indigo Maupin							
McKenzie	Melrose	Santiam	Willamette				
	ANTLERLESS OR LEGAL BULL DURING BULL ONLY SEASONS:						
Applegate	Beatys Butte	Beulah	Biggs	Catherine Creek			
Chesnimnus	Columbia Basin	East Fort Rock ^a	Fossil	Grizzly			
Hood	Imnaha	Juniper	Keating	Lookout Mountain			
Malheur River	Maupin	Melrose	Minam	Murderers Creek			
Northside	Ochoco	Owyhee	Paulina	Pine Creek			
Silvies	Siuslaw	Sixes	Sled Springs	Snake River			
Steens Mountain	South Sumpter ^b	Wagontire	White River	Whitehorse			
Willamette	Willamette						

ANTLERLESS OR LEGAL BULL DURING BULL ONLY SEASON OUTSIDE NATIONAL FOREST LANDS:

Dixon Evans Creek Indigo McKenzie Rogue
Santiam

PRONGHORN ANTELOPE: ALL "BUCK PRONGHORN" HUNTS HAVE A BAG LIMIT OF "ONE PRONGHORN ANTELOPE"

- ^a That portion east of highway 97.
- ^b Hunt area for 251B1 and 251B2: see page 99.

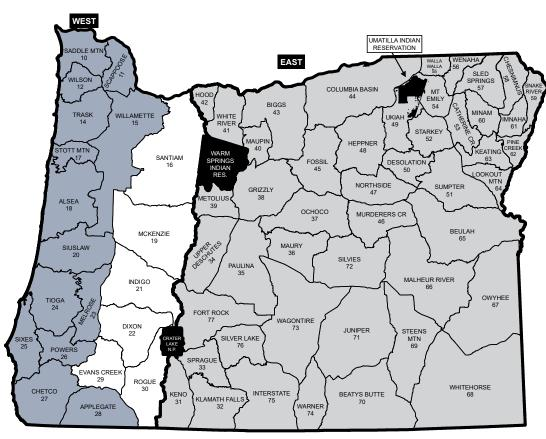
PERMIT APPLICATION

For more information or to obtain an "Oregon Disabilities Hunting and Fishing Permit" application packet, please visit our website at **myodfw. com/articles/oregon-disabilitieshunting-and-fishing-permitinformation**. Application packets are also available at the headquarters office, regional offices, district offices, or by calling 503-947-6101.

BUCK DEER SEASONS

General Centerfire Seasons

There are no hunting seasons on NP lands or Tribal lands in these areas.



	OPEN SEASON	TAG REQUIRED	BAG LIMIT	OPEN AREA
Cascade Buck Area	Sept. 28 - Oct. 11 & Oct. 19 - Nov. 1	Western Oregon Deer Tag	One buck deer having not less than a forked antler	Units, 16, 19, 21, 22, 29, and 30.
Coast Buck Area	Sept. 28 - Nov. 1	Western Oregon Deer Tag	One buck deer having not less than a forked antler	Units, 10, 11, 12, 14, 15, 17, 18, 20, 23, 24, 25, 26, 27 and 28.
	Consult controlled hunt tables	Controlled 100 Series Deer Tag	Consult controlled hunt tables	Consult controlled hunt table, see pages 28-33.
		Cascade Buck Area Sept. 28 - Oct. 11 & Oct. 19 - Nov. 1 Coast Buck Area Sept. 28 - Nov. 1 Consult controlled	Cascade Buck Area Sept. 28 - Oct. 11 & Western Oregon Deer Tag Coast Buck Area Sept. 28 - Nov. 1 Western Oregon Deer Tag Consult controlled Controlled 100	Cascade Buck Area Sept. 28 - Oct. 11 & Western Oregon Deer Tag One buck deer having not less than a forked antler Coast Buck Area Sept. 28 - Nov. 1 Western Oregon Deer Tag One buck deer having not less than a forked antler Consult controlled Consult controlled Consult controlled

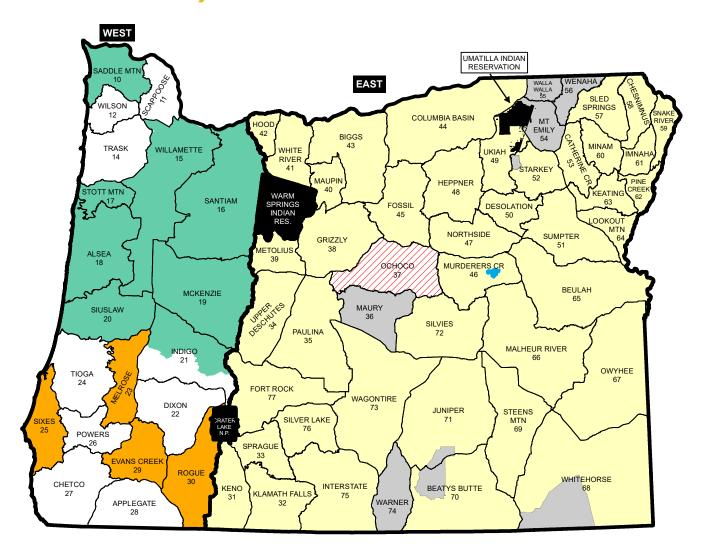
ATTENTION YOUTH HUNTERS: EXTENDED WESTERN OREGON DEER SEASON

To increase youth hunting opportunity, the Western Oregon general buck deer firearm season is extended two days for youth 12-17 years of age. Youth hunters with an unfilled Western Oregon general season deer tag, an unfilled W. High Cascade (119A), or an unfilled Hood-White River (141A) controlled hunt tag may hunt the area of the Western Oregon general deer season Nov. 2-3, 2019. This opportunity is not available to Mentored Youth Hunt Program participants as each youth hunter must have their own tag to participate. The tag sale deadline is Sept. 27, 2019. Bag limit: One buck having not less than a forked antler.



BUCK DEER SEASONS

General Archery Seasons



There are no hunting seasons on NP lands or Tribal lands in these areas.

DROUGHT, FIRE, AND HUNTING

- · Hunters should be aware of drought conditions and risk of fire in their hunting units
- · ODFW will not close hunting seasons due to drought or fire
- · Landowners/managers control access, so check on access and road closure information in advance
- If all access to a hunt unit is closed due to fire restrictions and ODFW determines hunters lost their opportunity to hunt, ODFW will evaluate the situation after the season(s) close
- · If ODFW determines compensation for lost access is warranted, ODFW will notify the affected hunters of their options

GENERAL ARCHERY SEASONS

		OPEN SEASON	BAG LIMIT	OPEN AREA
ľ			One buck deer having not less than a forked antler	Units 11, 12, 14, 22, 24, 26, 27, and 28.
		Aug. 24 - Sept. 22	One deer	That part of unit 21 as described in the hunt description for Hunt 121M. [Map: Eastern Lane Forest Protection District - Cottage Grove Unit]
WESTERN OREGON		Aug. 24 - Sept. 22 & Nov. 9 - Dec. 1	One buck deer having not less than a forked antler	Units 25, 29, and 30.
STERN		& Nov. 9 - Dec. 1	One deer	Unit 23.
WE			One buck deer having not less than a forked antler	Units 10, 17, 18, and 20.
		Aug. 24 - Sept. 22 & Nov. 16 - Dec. 8	One deer	Units 15, 16, 19 and that part of unit 21 north of the line described in 121M.
		Aug. 24 - Sept. 22	One buck with visible antler	All units east of the eastern boundary of units 16, 19, 21, 22, and 30. (Please note exception in sections below.) Approximately 40 sq mi. of the Starkey Experimental Forest within the Starkey Unit shall be closed to all deer archery hunting.
			One deer	Units 40, 42, 43, and 44.
EASTERN OREGON		Aug. 24 - Aug. 30* (Traditional archery equipment only)	One buck with visible antler	Canyon Cr - 100% public lands. Approximately 35.5 sq mi in Unit 46 beginning at the junction of FR 15 and FR 651; north and east on 651 to Table Mt trail head (trail 217); north on 217 to trail 211; north and east on 211 to trail 218; west on 218 to trail 219; west on 219 to Berry Cr; west on
	_	Aug. 31 - Sept. 22	One buck with visible antler	Berry Cr to Malheur NF boundary; south and east on forest boundary to FR 15; south and east on 15 to point of beginning. Please visit our website at www.odfw.com for map.
		Controlled Ochoco archery elk tag required	One buck with visible antler	Unit 37 is closed to all archery deer hunting unless the hunter has Ochoco Unit controlled archery elk tag (used or unused). See page 50.
		Controlled deer archery hunting only	One buck with visible antler	Units 36, 54, 55, 56, and 74, Hart Mt NAR and Trout Cr Mts, that part of Unit 68 south of Whitehorse Ranch Rd and west of US Hwy 95, is closed to general archery hunting.

NOTE: White-tailed deer are protected in all Western Oregon units except controlled hunts in Southwest Oregon that specifically list white-tailed deer in the bag limit.

BUCK DEER SEASONS

Additional Regulations

- It is unlawful to hunt with a centerfire rifle without a valid (used or unused) deer or elk tag for certain time periods and areas; see
- White-tailed deer are protected in all Western Oregon units except controlled hunts in Southwest Oregon that specifically list white-tailed deer in the bag limit.

Hunt Area

Entire Wildlife Management Unit unless indicated with an asterisk(*). See pages 89-90 for controlled hunt boundary descriptions.

Tag Sale Deadline

The day before the hunt begins.

Private lands will limit access for highlighted hunts. Do not apply unless you have access to a place to hunt.

CENTERFIRE CONTROLLED 100 SERIES HUNTS

HUNT#	HUNT NAME	BAG LIMIT	OPEN SEASON	2019 TAGS	2018 1 st Choice Applicants
119A	W High Cascade* Tag valid for both W High Cascade hunt and Western Oregon General Deer Rifle season. Hunters who harvest a deer in the W High Cascade hunt may not hunt in General deer season.	One buck having not less than a forked antler	Sept. 7 - Sept. 15	3,300	1,510
123A	Umpqua*	One white-tailed or black- tailed buck having not less than a forked antler	Sept. 28 - Oct. 9	22	101
123B	N. Bank Habitat*	One white-tailed buck having not less than a forked antler or one black- tailed deer	Dec. 21 - Dec. 27	3	186
131	Keno Unit	One buck with visible antler	Sept. 28 - Oct. 9	990	1,020

GUN RIGHTS RESTORED

OREGON GUN LAW



Lawyers who support the Second Amendment and can clean up the past of you or a loved one. We can help the family hunt together, again.



(541) 388-1660



CALL OR EMAIL FOR A FREE CONSULTATION

CENTERFIRE CONTROLLED 100 SERIES HUNTS (CONTINUED)

HUNT#	HUNT NAME	BAG LIMIT	OPEN SEASON	2019 TAGS	2018 1 st Choice Applicants
132	Klamath Falls Unit	One buck with visible antler	Sept. 28 - Oct. 9	918	1,357
133	Sprague Unit	One buck with visible antler	Sept. 28 - Oct. 9	660	478
134	Upper Deschutes Unit	One buck with visible antler	Sept. 28 - Oct. 9	2,365	2,935
135	Paulina Unit	One buck with visible antler	Sept. 28 - Oct. 9	1,430	3,582
136	Maury Unit	One buck with visible antler	Sept. 28 - Oct. 9	382	897
137	Ochoco Unit	One buck with visible antler	Sept. 28 - Oct. 9	2,420	4,252
138	Grizzly Unit	One buck with visible antler	Sept. 28 - Oct. 9	1,070	2,231
139	Metolius Unit	One buck with visible antler	Sept. 28 - Oct. 9	350	2,154
140	Maupin Unit	One buck with visible antler	Sept. 28 - Oct. 9	440	375
141A	Hood-White River* Tag valid for both Hood - White Rvr hunt and Western Oregon General Deer Rifle season. Hunters who harvest a deer in the Hood - White Rvr hunt may not hunt in General deer season.	One buck having not less than a forked antler	Sept. 7 - Sept. 15	110	614
141B	White River Unit No. 1	One buck with visible antler	Sept. 28 - Oct. 9	1,650	2,268
141C	White River Unit No. 2	One buck with visible antler	Nov. 9 - Nov. 20	10	1,876
142A	Hood Unit No. 1	One buck with visible antler	Sept. 28 - Oct. 9	660	124
142B	Hood Unit No. 2	One buck with visible antler	Nov. 9 - Nov. 20	10	282
143A	E Biggs*	One buck with visible antler	Sept. 28 - Oct. 9	770	561
143B	W Biggs*	One buck with visible antler	Sept. 28 - Oct. 9	763	893
144	Columbia Basin Unit	One buck with visible antler	Sept. 28 - Oct. 9	1,980	1,413

PREMIER OUTDOOR RECREATION

Weyerhaeuser forestlands provide outdoor enthusiasts a vast resource for enjoying the great outdoors.

Our permits and leases include access for hunting, camping, fishing, hiking, mountain biking, horseback riding, berry and mushroom picking, and more.



Explore our permits and leases at: www.WYrecreation.com

A Weyerhaeuser

BUCK DEER SEASONS

CENTERFIRE CONTROLLED 100 SERIES HUNTS (CONTINUED)

HUNT#	HUNT NAME	BAG LIMIT	OPEN SEASON	2019 TAGS	2018 1 st CHOICE APPLICANTS
145	Fossil Unit	One buck with visible antler	Sept. 28 - Oct. 9	2,200	1,567
146	Murderers Cr Unit	One buck with visible antler	Sept. 28 - Oct. 9	880	3,122
147	Northside Unit	One buck with visible antler	Sept. 28 - Oct. 9	1,100	2,113
148	Heppner Unit	One buck with visible antler	Sept. 28 - Oct. 9	3,410	3,593
149	Ukiah Unit	One buck with visible antler	Sept. 28 - Oct. 9	1,870	1,944
150	Desolation Unit	One buck with visible antler	Sept. 28 - Oct. 9	990	1,544
151	Sumpter Unit	One buck with visible antler	Sept. 28 - Oct. 9	825	2,007
152A	Starkey*	One buck with visible antler	Sept. 28 - Oct. 9	537	1,082
152B	Starkey Exp Forest* ** Tag is valid in the Starkey Unit, outside the Exp For and Range enclosure from Oct. 3 - 9. See hunt desc. For 152A for boundary	One buck with visible antler	Sept. 28 - Oct. 2**	25	194
153	Catherine Cr Unit	One buck with visible antler	Sept. 28 - Oct. 9	276	821
154A	E Mt Emily*	One buck with visible antler	Sept. 28 - Oct. 9	142	448
154B	W Mt Emily*	One buck with visible antler	Sept. 28 - Oct. 9	495	816
154C	Mt Emily	One buck with visible antler	Nov. 9 - Nov. 20	10	2,359
155A	Walla Walla Unit*	One buck with visible antler	Sept. 28 - Oct. 9	245	574
156	Wenaha Unit	One buck with visible antler	Sept. 28 - Oct. 9	495	825
157	Sled Springs Unit	One buck with visible antler	Sept. 28 - Oct. 9	1,925	2,018
157A	Lower Wallowa Valley* (Centerfire Rifles Prohibited).	One white-tailed deer	Nov. 11 - Nov. 20	33	46
158	Chesnimnus Unit	One buck with visible antler	Sept. 28 - Oct. 9	550	788
159	Snake Rvr Unit	One buck with visible antler	Sept. 28 - Oct. 9	330	514



Saddle Mountain Ranch is an investment-grade piece of real estate. It is located in an exclusive area and features wildlife and the rugged beauty of Oregon's Blue Mountains, as well as human amenities in the Walla Walla Valley. Opportunities exist for conservation, hunting, wildlife viewing, privacy, timber and agriculture, all easily accessible.



The 2018 hunting season is off to a great start at the Flying S Ranch! The ranch has huge bulls, monster bucks and 14,471½ contiguous acres of Oregon's best land. Nine creeks run for 20½ miles through the heavy timber and across the high mountain meadows. Seldom is a ranch this special on the market.



Invest & Enjoy


KEN BENTZ

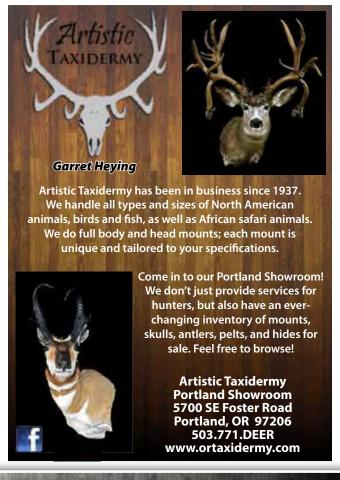
Principal Broker 541.647.0657 KBentz@FayRanches.com www.FayRanches.com JERRY HICKS

Principal Broker 541.420.0679 JHicks@fayranches.com www.FayRanches.com

CENTERFIRE CONTROLLED 100 SERIES HUNTS (CONTINUED)

HUNT#	HUNT NAME	BAG LIMIT	OPEN SEASON	2019 TAGS	2018 1 ST CHOICE APPLICANTS
160	Minam Unit	One buck with visible antler	Sept. 28 - Oct. 9	660	685
161	Imnaha Unit	One buck with visible antler	Sept. 28 - Oct. 9	825	904
162	Pine Cr Unit	One buck with visible antler	Sept. 28 - Oct. 9	193	543
163	Keating Unit	One buck with visible antler	Sept. 28 - Oct. 9	275	1,102
164	Lookout Mt Unit	One buck with visible antler	Sept. 28 - Oct. 9	161	679
165	Beulah Unit	One buck with visible antler	Sept. 28 - Oct. 9	1,188	2,956
165A	SE Beulah*	One buck with visible antler	Sept. 28 - Oct. 9	297	339
166	Malheur R Unit	One buck with visible antler	Sept. 28 - Oct. 9	1,210	2,605
167	Owyhee Unit	One buck with visible antler	Sept. 28 - Oct. 9	367	1,231
167A	NE Owyhee*	One buck with visible antler	Sept. 28 - Oct. 9	105	137
168A	Trout Cr Mts*	One buck with visible antler	Sept. 28 - Oct. 9	53	2,056
168B	E Whitehorse*	One buck with visible antler	Sept. 28 - Oct. 9	275	622
169A	Steens Mt*	One buck with visible antler	Sept. 28 - Oct. 9	258	1,886
170A	Beatys Butte*	One buck with visible antler	Sept. 28 - Oct. 9	165	483
171A	N Juniper*	One buck with visible antler	Sept. 28 - Oct. 9	110	137
171B	S Juniper*	One buck with visible antler	Sept. 28 - Oct. 9	110	184
172	Silvies Unit	One buck with visible antler	Sept. 28 - Oct. 9	749	3,573
173	Wagontire Unit	One buck with visible antler	Sept. 28 - Oct. 9	212	650
174A	N Warner*	One buck with visible antler	Sept. 28 - Oct. 9	50	1,013
174B	S Warner*	One buck with visible antler	Sept. 28 - Oct. 9	248	557
175	Interstate Unit	One buck with visible antler	Sept. 28 - Oct. 9	1,744	3,920
176	Silver Lake Unit	One buck with visible antler	Sept. 28 - Oct. 9	1,980	1,920
177	Fort Rock Unit	One buck with visible antler	Sept. 28 - Oct. 9	2,750	2,983





BUCK DEER SEASONS

Note:

Successful applicants for 123R1, 123R2, 136R, 154R, 155R, 156R1, 168R1, 174R1 and 174R2 will receive one tag valid for the controlled hunt and general deer bow season. Tags must be purchased or redeemed by the day before the earliest hunt begins. Do not purchase a general season deer bow tag if applying for a 100 series controlled hunt.

Private lands will limit access for highlighted hunts. Do not apply unless you have access to a place to hunt.

ARCHERY CONTROLLED 100 SERIES HUNTS

HUNT#	HUNT NAME	BAG LIMIT	OPEN SEASON	2019 TAGS	2018 1 st Choice Applicants
123R1	Umpqua Bow*	One white-tailed buck having not less than a forked antler or one black-tailed deer (*see hunt desciption for details)	Aug. 24 - Sept. 22	55	29
123R2	N Bank Habitat Bow*	One white-tailed buck having not less than a forked antler or one black-tailed deer	Sept. 7 - Sept. 22	10	28
131R	Keno Unit Bow* (only archery deer opportunity)	One buck with visible antler	Oct. 19 - Nov. 18	108	236
135R	Paulina Unit Bow (only archery deer opportunity)	One antlerless deer	Nov. 11 - Nov. 30	5	62
136R	Maury Unit Bow	One buck with visible antler	Aug. 24 - Sept. 22	127	96
139R1	Metolius Unit No.1 Bow (only archery deer opportunity)	One deer	Nov. 1 - Nov. 30	20	2,298
139R2	Metolius Unit No.2 Bow (only archery deer opportunity)	One antlerless deer	Nov. 1 - Nov. 30	28	98
154R	Mt Emily Unit Bow	One buck with visible antler	Aug. 24 - Sept. 22	440	159
155R	Walla Walla Unit Bow	One buck with visible antler	Aug. 24 - Sept. 22	165	45
156R1	Wenaha Unit Bow	One buck with visible antler	Aug. 24 - Sept. 22	275	81
156R2	N Wenaha Bow* (only archery deer opportunity)	One white-tailed deer	Nov. 11 - Nov. 24	30	23
165R	Beulah Unit Bow (only archery deer opportunity)	One buck with visible antler	Nov. 16 - Nov. 30	20	376
168R1	Trout Cr Mts Traditional Bow* (Long or recurve bow ONLY; compound bows prohibited)	One buck with visible antler	Aug. 24 - Sept. 22	Unlimited	40
168R2	SE Whitehorse Bow* (only archery deer opportunity)	One buck with visible antler	Nov. 16 - Nov. 30	20	113





ARCHERY CONTROLLED 100 SERIES HUNTS (CONTINUED)

HUNT#	HUNT NAME	BAG LIMIT	OPEN SEASON	2019 TAGS	2018 1 st Choice Applicants
170R1	Hart Mt No.1 Bow* (only archery deer opportunity)	One buck with visible antler	Aug. 1 - Aug. 9	17	124
170R2	Hart Mt No.2 Bow* (only archery deer opportunity)	One buck with visible antler	Aug. 10 - Aug. 18	16	58
170R3	Hart Mt No.3 Bow* (only archery deer opportunity)	One buck with visible antler	Nov. 1 - Nov. 7	5	136
174R1	N Warner Bow*	One buck with visible antler	Aug. 24 - Sept. 22	54	185
174R2	S Warner Bow*	One buck with visible antler	Aug. 24 - Sept. 22	83	23

MUZZLELOADER CONTROLLED 100 SERIES HUNTS

HUNT#	HUNT NAME	BAG LIMIT	OPEN SEASON	2019 TAGS	2018 1 st Choice Applicants
	N Muzzleloader*				
100M	Willamette Unit	One deer	Sept. 28 - Nov. 29	000	1 271
1001/1	Trask Unit	One deer	Nov. 2 - Nov. 15	880	1,271
	McKenzie Unit & N Indigo	One deer	Nov. 9 - Nov. 20		
121M	S Indigo*	One deer	Nov. 25 - Dec. 6	53	202
123M1	Melrose - N Sixes*	One deer	Nov. 9 - Nov. 17	182	104
123M2	N Bank Habitat*	One white-tailed buck having not less than a forked antler or one black-tailed deer	Nov. 23 - Nov. 29	3	36
127M	Chetco Unit	One buck having not less than a forked antler	Nov. 9 - Dec. 1	37	59
128M	Applegate Unit	One deer	Nov. 9 - Dec. 1	309	1,067
132M	Klamath Falls Unit	One deer	Oct. 28 - Nov. 5	27	276
135M	Paulina Unit	One antlerless deer	Oct. 12 - Oct. 20	5	50
139M1	Metolius No. 1	One deer	Oct. 19 - Oct. 25	32	284
139M2	Metolius No. 2	One antlerless deer	Oct. 19 - Oct. 25	21	108
141M	Hood-N White Rvr*	One deer	Oct. 12- Oct. 20	33	97
145M	Flatiron*	One buck with visible antler	Oct. 12 - Oct. 20	61	65
148M	Ditch Cr*	One buck with visible antler	Oct. 12 - Oct. 20	193	239
151M	Baker*	One white-tailed deer	Nov. 11 - Nov. 24	80	123
153M	Union Co*	One white-tailed deer	Nov. 11 - Nov. 24	440	487
	N Wenaha-E Sled Springs*	One white-tailed deer	Nov. 30 - Dec. 8	303	254
166M	N Malheur*	One buck with visible antler	Oct. 12 - Oct. 20	55	98
168M	NE Whitehorse*	One buck with visible antler	Nov. 16 - Nov. 30	25	272
170M	Hart Mt*	One buck with visible antler	Sept. 28 - Oct. 9	15	156
171M	Juniper*	One buck with visible antler	Nov. 23 - Dec. 1	10	449
172M	Silvies Unit	One buck with visible antler	Oct. 12 - Oct. 20	53	199
175M	Interstate Unit	One deer	Oct. 12 - Oct. 20	28	124
176M	Silver Lake/E. Ft. Rock*	One deer	Oct. 12 - Oct. 20	53	272

YOUTH ONLY CONTROLLED 100 SERIES HUNTS

HUNT#	HUNT NAME	BAG LIMIT	OPEN SEASON	2019 TAGS	2018 1 st Choice Applicants
141T	The Dalles Watershed*	One buck with visible antler	Nov. 9 - Nov. 20	7	159
174T	Warner Unit	One deer	Sept. 14 - Sept. 22	20	222
175T	Interstate Unit	One deer	Nov. 16 - Nov. 24	30	1,169

ANTLERLESS DEER SEASONS

Additional Regulations

• White-tailed deer are protected in all Western Oregon units except controlled hunts in Southwest Oregon that specifically list white-tailed deer in the bag limit.

Hunt Area

Entire Wildlife Management Unit unless indicated with an asterisk(*). See pages 91-93 for controlled hunt boundary descriptions.

Tag Sale Deadline

The day before the hunt begins.

Private lands will limit access for highlighted hunts. Do not apply unless you have access to a place to hunt.

CENTERFIRE CONTROLLED 600 SERIES HUNTS

HUNT#	HUNT NAME	BAG LIMIT	OPEN SEASON	2019 TAGS	2018 1 st Choice Applicants
610	Saddle Mt Unit	One antlerless or spike deer	Oct. 19 - Nov. 1	21	1,089
611	Scappoose Unit	One antlerless or spike deer	Oct. 19 - Nov. 1	20	741
612	Wilson Unit	One antlerless or spike deer	Oct. 19 - Nov. 1	20	744
614	Trask Unit*	One antlerless or spike deer	Oct. 19 - Nov. 1	50	1,447
615	Willamette Unit	One deer	Sept. 1 - Feb. 29, 2020	3,201	9,636
616A1	NW Santiam*	One antlerless or spike deer	Oct. 19 - Nov. 1	50	1,231
616A2	SW Santiam*	One antlerless or spike deer	Oct. 19 - Nov. 1	50	626
617	Stott Mt Unit*	One antlerless or spike deer	Oct. 19 - Nov. 1	50	477
618	Alsea Unit	One antlerless or spike deer	Oct. 19 - Nov. 1	50	1,135
619	W McKenzie*	One antlerless or spike deer	Oct. 19 - Nov. 1	578	1,596
620A	N Siuslaw*	One antlerless or spike deer	Oct. 19 - Nov. 1	53	544
620B	S Siuslaw*	One antlerless or spike deer	Oct. 19 - Nov. 1	33	264
620C	Camas Swale*	One antlerless or spike deer	Oct. 19 - Nov. 1	324	363
621A	Dorena*	One antlerless or spike deer	Oct. 19 - Nov. 1	140	574
621B	Calapooya*	One antlerless or spike deer	Oct. 19 - Nov. 1	33	97
622A	W Dixon*	One antlerless or spike deer	Oct. 19 - Nov. 1	32	394
623	Melrose Unit	One antlerless or spike deer	Oct. 19 - Nov. 1	263	803
623A	Central Melrose*	One antlerless or spike deer	Oct. 19 - Nov. 1	1,100	628
623B1	N Bank Habitat No. 1* Master Hunter ONLY. Must have completed Master Hunter Program to apply.	One antlerless or spike deer	Oct. 12 - Oct. 18	28	23
623B2	N Bank Habitat No. 2* Master Hunter ONLY. Must have completed Master Hunter Program to apply.	One antlerless or spike deer	Nov. 9 - Nov. 15	28	28
623B3	N Bank Habitat No. 3* Master Hunter ONLY. Must have completed Master Hunter Program to apply.	One antlerless or spike deer	Dec. 7 - Dec. 13	27	30
624A	Tioga Unit	One antlerless or spike deer	Oct. 19 - Nov. 1	70	788
625	Sixes Unit	One antlerless or spike deer	Oct. 19 - Nov. 1	103	514
626	Powers Unit	One antlerless or spike deer	Oct. 19 - Nov. 1	70	477
627	Chetco Unit	One antlerless or spike deer	Oct. 19 - Nov. 1	35	481
628A	W Applegate*	One antlerless or spike deer	Oct. 19 - Nov. 1	35	594
629	Evans Cr Unit	One antlerless or spike deer	Oct. 19 - Nov. 1	25	608
638A	Lower Willow Cr Agri*	One antlerless deer	Oct. 12 - Nov. 30	10	368
640	Maupin Unit	One antlerless deer	Oct. 12 - Oct. 20	5	125
641A	The Dalles Orchard* (Shotgun /Muzzleloader Only)	One antlerless deer	Aug. 31 - Sept. 8	33	76

	CLITERIAL CONTROLLED GOO SERIES HORTS (CONTINUED)							
HUNT#	HUNT NAME	BAG LIMIT	OPEN SEASON	2019 TAGS	2018 1 st Choice Applicants			
641B	Wamic Bench*	One antlerless deer	Oct. 12 - Oct. 20	6	50			
642A	Hood Unit & Hood Rvr Valley*	One antlerless deer	Nov. 16 - Nov. 24	10	387			
643A	E Biggs*	One antlerless deer	Oct. 12 - Oct. 20	20	256			
643B	W Biggs*	One antlerless deer	Oct. 12 - Oct. 20	20	440			
644A1	Umatilla NWR No. 1* (Shotgun/Archery/Muzzleloader Only)	One antlerless deer	Aug. 24 - Aug. 28	15	137			
644A2	Umatilla NWR No. 2* (Shotgun /Archery/Muzzleloader Only)	One antlerless deer	Sept. 7 - Sept. 11	15	65			
644A3	Umatilla NWR No. 3* (Shotgun /Archery/Muzzleloader ONLY)	One deer	Sept. 28 - Oct. 2	3	1,563			
644B1	N Columbia Basin No. 1*	One antlerless deer	Oct. 19 - Oct. 27	55	234			
644B2	N Columbia Basin No. 2*	One antlerless deer	Nov. 2 - Nov. 10	55	192			
644C	S Columbia Basin*	One antlerless deer	Oct. 12 - Oct. 20	50	508			
645A	N Fossil*	One antlerless deer	Oct. 12 - Oct. 20	20	502			
647A	John Day Valley*	One antlerless deer	Oct. 12 - Oct. 20	10	191			
647B	Middle Fork John Day*	One antlerless white-tailed deer	Oct. 12 - Oct. 20	26	443			
648A	Heppner Private*	One antlerless deer	Oct. 12 - Oct. 20	20	306			
649A1	N Ukiah No. 1*	One antlerless deer	Oct. 19 - Oct. 27	54	305			
649A2	N Ukiah No. 2*	One antlerless deer	Nov. 2 - Nov. 10	52	258			
649B	W Blue Mts * (Archer/Muzzleloader ONLY)	One white-tailed deer	Nov. 16 - Dec. 8	120	1,447			
654A	Rawhide*	One antlerless deer	Oct. 19 - Nov. 10	44	51			
655A	Orchards*	One white-tailed deer	Dec. 1 - Dec. 10	20	350			
655B1	Walla Walla No. 1*	One antlerless deer	Oct. 26 - Nov. 3	44	127			
655B2	Walla Walla No. 2*	One antlerless white-tailed deer	Jan. 1 - Jan. 19, 2020	44	110			
657A1	Flora No. 1*	One antlerless white-tailed deer	Oct. 12 - Oct. 20	44	114			
657A2	Flora No. 2*	One antlerless mule deer	Oct. 12 - Oct. 20	22	62			
657B1	N Wallowa Vally No. 1*	One antlerless mule deer	Oct. 12 - Oct. 20	16	120			
657B2	N Wallowa Vally No. 2*	One antlerless white-tailed deer	Oct. 12 - Oct. 20	77	196			
657C	Upper Swamp Cr*	One antlerless deer	Oct. 12 - Oct. 20	44	72			
657D	Prairie Creek* (Centerfire Rifles Prohibited)	One antlerless white-tailed deer	Dec. 16 - Dec. 22	44	50			
660A1	Upper Wallowa Valley No. 1* (Centerfire Rifles Prohibited)	One antlerless mule deer	Oct. 12 - Oct. 20	17	29			
660A2	Upper Wallowa Valley No. 2* (Centerfire Rifles Prohibited)	One antlerless white-tailed deer	Oct. 12 - Oct. 20	165	182			
660A3	Upper Wallowa Valley No. 3* (Centerfire Rifles Prohibited)	One antlerless white-tailed deer	Dec. 7 - Dec. 15	66	90			
660B	South Wallowa Valley*	One antlerless white-tailed deer	Oct. 12 - Oct. 20	44	59			
665A	SE Beulah Agri*	One antlerless deer	Oct. 12 - Oct. 20	50	359			
667A	NE Owyhee Agri*	One antlerless deer	Oct. 12 - Oct. 20	32	220			
679A	Harney Basin Agri*	One antlerless deer	Oct. 12 - Oct. 20	11	189			

ANTLERLESS DEER SEASONS

Private lands will limit access for highlighted hunts. Do not apply unless you have access to a place to hunt.

YOUTH ONLY CONTROLLED 600 SERIES HUNTS

HUNT#	HUNT NAME	BAG LIMIT	OPEN SEASON	2019 TAGS	2018 1 st Choice Applicants
610T	Saddle Mt Unit	One spike or antlerless deer	Sept. 28 - Nov. 3	50	90
611T	Scappoose Unit	One spike or antlerless deer	Sept. 28 - Nov. 3	50	106
612T	Wilson Unit	One spike or antlerless deer	Sept. 28 - Nov. 3	50	93
614T1	Trask Unit*	One spike or antlerless deer	Sept. 28 - Nov. 3	50	113
614T2	Upper Tualatin - Trask*	One spike or antlerless deer	Dec. 7-8, 14-15, 21-22, 28-29	30	32
616T	SW Santiam*	One spike or antlerless deer	Nov. 9 - Nov. 20	50	163
617T	Stott Mt Unit*	One spike or antlerless deer	Sept. 28 - Nov. 3	31	56
618T	Alsea Unit	One spike or antlerless deer	Sept. 28 - Nov. 3	30	63
619T	McKenzie Unit	One deer	Nov. 9 - Nov. 20	100	423
620T1	N Siuslaw*	One spike or antlerless deer	Sept. 28 - Nov. 3	41	52
620T2	Territorial*	One deer	Nov. 2-3, 9-10, 16-17, 23-24	10	51
621T	N Indigo*	One deer	Nov. 9 - Nov. 20	75	137
623T1	N Bank Habitat Mgt Area No.1*	One white-tailed buck having not less than a forked antler or one black-tailed deer	Sept. 28 - Oct. 6	30	70
623T2	N Bank Habitat Mgt Area No.2*	One black-tailed deer	Oct. 26 - Nov. 3	31	58
623T3	Melrose*	One deer	Dec. 15 - Jan. 5, 2020	44	76
625T	N Sixes*	One spike or antlerless deer	Dec. 15 - Jan. 5, 2020	77	23
627T	Chetco Unit	One deer	Dec. 15 - Jan. 5, 2020	25	58
628T	Applegate Unit	One deer	Dec. 15 - Jan. 5, 2020	26	143
629T	Evans Cr Unit	One deer	Dec. 15 - Jan. 5, 2020	55	144
630T	Rogue Unit	One deer	Dec. 15 - Jan. 5, 2020	55	376
632T2	S Bryant Youth*	One deer	Oct. 19 - Oct. 27	5	48
640T	Mid-Columbia Private*	One antlerless deer	Nov. 16 - Dec. 31	43	53
644T1	Umatilla NWR* (Shotgun/Muzzleloader ONLY)	One antlerless deer	Aug. 17 - Aug. 21	8	21
644T2	Umatilla Co Private*	One antlerless deer	Nov. 9 - Dec. 1	44	85
648T	Morrow Co*	One antlerless deer	Nov. 16 - Dec. 1	44	59
651T1	Baker No. 1*	One antlerless deer	Oct. 19 - Oct. 27	16	51
651T2	Baker No. 2*	One antlerless white-tailed deer	Oct. 19 - Oct. 27	33	21
665T	Malheur Co*	One antlerless deer	Aug. 1 - Sept. 22, Oct. 12 - Oct. 31	50	92
675T	Paisley*	One antlerless deer	Sept. 1 - Sept. 9	5	16
679T	Harney Basin*	One antlerless deer	Sept. 7 - Sept. 15	28	31

YOUTH HUNTER ORANGE REQUIREMENT

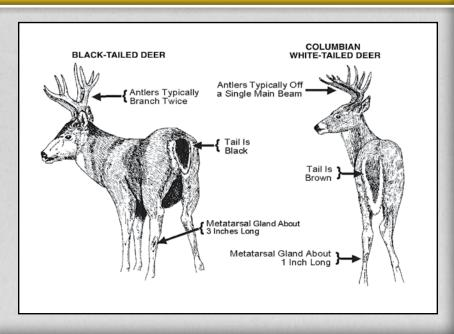
- Applies to youth hunters (age 17 and under)
- When hunting all game mammals and upland birds (except turkey) with any firearm
- Hat **OR** exterior garment (shirt, jacket, coat, vest, sweater) visible in all directions
- Hunter orange camouflage acceptable
- · Hunter orange NOT required for youth archery, turkey and waterfowl hunting

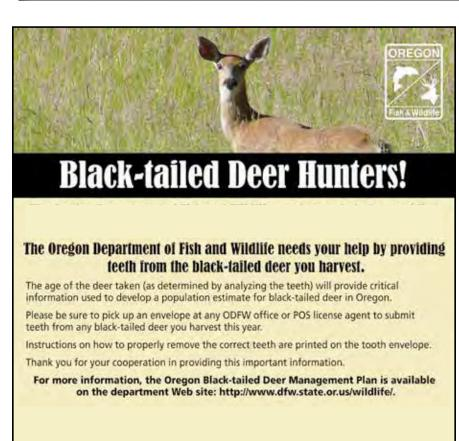


COLUMBIAN WHITE-TAILED DEER

Columbian white-tailed deer (CWTD) were once common throughout the valleys of western Oregon. Two populations of CWTD remain; one along the lower Columbia River and the other in the Umpqua Basin near Roseburg. After being federally listed in 1973, the Oregon populations recovered sufficiently and were removed from the state Endangered Species list in 1995. Efforts by ODFW, other state and federal agencies, Douglas County and private landowners led to the removal of the Roseburg population of the CWTD from the federal Endangered Species list in 2003.

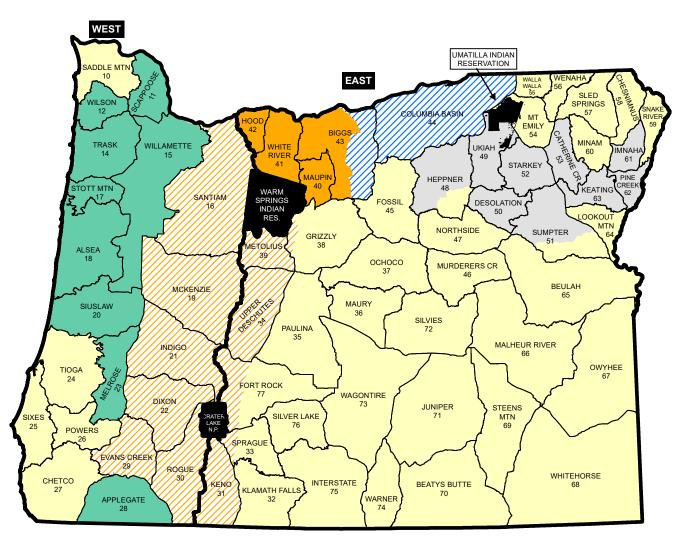
Today, CWTD continue to be protected in all of Western Oregon except for a limited number of controlled hunts in the Roseburg area that specifically list CWTD in the bag limit. Hunters are responsible for distinguishing CWTD from blacktailed deer.







General Centerfire Seasons



There are no hunting opportunities on NP lands or Tribal lands in these areas.

ELK BAG LIMIT DEFINITIONS

See pages 87-88, also refer to spike antler sketches on page 39.

3 pt. + – Bull elk having three points or more on one antler including the brow tine.

Antlerless - Cow or calf elk.

Bull elk - Male elk with at least one visible antler.

One elk - Either sex elk.

Spike elk— Male elk with at least one visible unbranched antler (a brow tine is not considered an antler branch under spike only regulations).

Private lands will limit access for highlighted hunts. Do not apply unless you have access to a place to hunt.

CENTERFIRE GENERAL SEASONS

	CENTERI INC DENERINE SENSONS					
		OPEN SEASON	TAG REQUIRED	BAG LIMIT ¹	OPEN AREA ²	
ROD		Oct. 12 - Oct. 18	Cascade Elk	One bull elk	Units 16, 19, 21, 22, 29, 30, 31, 34, 39, those parts of unit 33 and 77 west of Hwy 97 and that part of unit 38 west of Hwy 97 and south of Hwy 26.	
WESTERN OREGON		Nov. 9 - Nov. 12	Coast Elk 1 st Season	One bull elk	Units 11, 12, 14, 15, 17, 18, 20, 23, and 28.	
WES		Nov. 16 - Nov. 22	Coast Elk	One bull elk	Units 11, 15, 17, 18, 23, and 28.	
		NOV. 10 - NOV. 22	2 nd Season	One spike elk	Units 12, 14, and 20.	
		Oct. 23 - Oct. 27	Rocky Mt Elk 1 st Season	One bull elk	Units 40, 41, 42 and that part of unit 43 west of John Day Rvr.	
		Oct. 23 - Nov. 30	Rocky Mt Elk 1 st Season	One elk	Units 43 east of John Day Rvr and unit 44.	
OREGON		Dec. 1 - Dec. 31	Rocky Mt Elk 1 st Season	One antlerless elk	Clifts 43 Cast of John Day KVI and unit 44.	
EASTERN OREGON		Nov. 2 - Nov. 10	Rocky Mt Elk 2 nd Season	One bull elk	Units 40, 41, 42 and that part of unit 43 west of John Day Rvr.	
		Nov. 2 - Nov. 10	Rocky Mt Elk 2 nd Season	One spike elk	Units 49, 50, 52, 53, 61, 62, 63. Units 48 north and west of N Fork John Day Rvr and unit 51 north of State Hwy 245 and Burnt Rvr Canyon Rd between Unity and Durkee.	
			2 000011		Exceptions: Starkey Experimental Forest except by controlled elk centerfire tag.	
CONTROLLED		Consult Hunt Tables	Controlled 200 Series Elk Tag	Consult the controlled hunt tables	Consult the controlled hunt tables.	

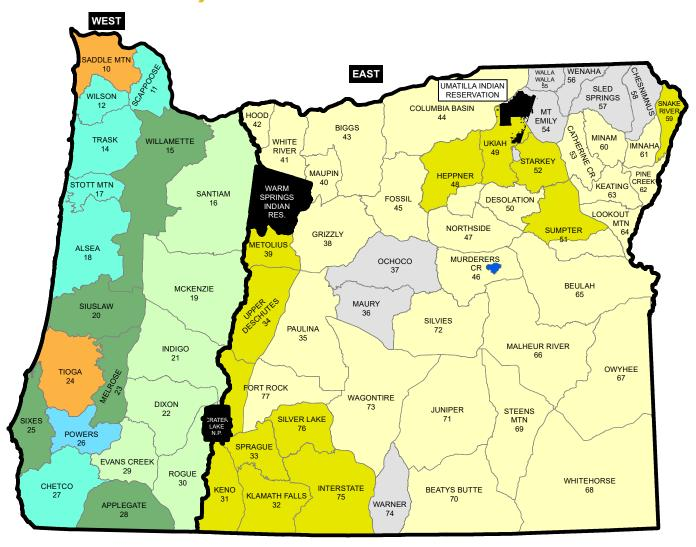
¹Refer to BAG LIMIT DEFINITIONS.

SPIKE ELK BAG LIMIT



² See page 83 under units 14 & 17 for weapon restrictions in parts of Stott Mt and Trask units referred to as the Cascade Head - Lincoln City Area.

General Archery Seasons



There are no hunting seasons on NP lands or Tribal lands in these areas.

LELK HUNTERS — DON'T SHOOT A MOOSE!

Moose continue to expand their range through out the western states including Oregon.

A resident population of 50-60 moose now occupies portions of the Walla Walla and Wenaha Wildlife Management
Units north of Elgin. Moose are also frequently sighted in adjacent management units particularly the Sled Springs,
Chesnimnus, Snake River, Imnaha and Pine Creek Wildlife Management Units. Moose are generally larger than elk and vary in color
from dark brown to black; nevertheless, moose are occasionally mistaken for other big game species, particularly elk. There are no hunts
for moose, but moose occur where there are elk hunts. ODFW is reminding hunters to be sure of their target.

	GENERAL ARCHERY SEASONS					
\perp		OPEN SEASON	BAG LIMIT	OPEN AREA (SEE PAGES 83-86 FOR REFUGE AND AREA REGULATIONS.)		
			One elk	Units 15, 20, 23, 25, and 28.		
			One bull elk	Units 11, 12, 14, 17, 18, and 27.		
WESTERN OREGON		Aug. 24 - Sept. 22	One bull elk,except one elk outside of USFS lands	Units 16, 19, 21, 22, 29, and 30.		
			One bull 3 pt. +	Units 10 and 24.		
			One spike only elk	Unit 26.		
		Aug. 24 - Sept. 22	One elk	Units 35, 38, 40, 41, 42, 43, 44, 45, 46, 47, 50, southern portion of Unit 51 (see pg 99-S Sumpter), 53, 60, 61, 62, 63, 64, 65, 66, 67, 68, 69, 70, 71, 72, 73 east 77 (that portion east of Hwy 97), Ritter portion of Unit 48 (that part of 48 south and east of N Fork John Day Rvr.)		
ERN OREGON			One bull elk	Units 31, 32, 33, 34, 39, 49, northern portion of Unit 51 (see pg 99-N Sumpter), 52, 59, 75, 76, west 77 (that portion west of Hwy 97), 48 north and west of N John Day Rvr, Exceptions: Starkey Experimental Forest except by controlled elk archery tag.		
EASTERN (Aug. 24 - Aug. 30** (Traditional archery equipment only)		Canyon Cr –100% public lands. Approximately 35.5 sqmi in Unit 46 beginning at the junction of FR 15 and FR 651; north and east on 651 to Table Mt trail head (trail 217); north on 217 to trail 211; north and east on 211 to trail 218; west on 218 to trail 219; west		
	ľ	Aug. 31 - Sept. 22	One elk	on 219 to Berry Cr; west on Berry Cr to Malheur NF boundary; south and east on forest boundary to FR 15; south and east on 15 to point of beginning. Please visit our website at myodfw.com/murderers-creek-unit-46 for map.		
CONTROLLED		Consult Elk Hunt Tables	Consult controlled elk hunt tables	Controlled elk archery hunting only for Units 36, 37, 54, 55, 56, 57, 58, and 74. Consult Controlled Elk Hunt Tables		

Additional Regulations

• It is unlawful to hunt with a centerfire rifle without a valid (used or unused) deer or elk tag for certain time periods and areas; see page 16.

Hunt Area

Entire Wildlife Management Unit unless indicated with an asterisk(*). See pages 93-101 for controlled hunt boundary descriptions.

Tag Sale Deadline

The day before the hunt begins.

Private lands will limit access for highlighted hunts. Do not apply unless you have access to a place to hunt.

CENTERFIRE CONTROLLED 200 SERIES HUNTS

HUNT#	HUNT NAME	BAG LIMIT	OPEN SEASON	2019 TAGS	2018 1 st Choice Applicants
210	Saddle Mt Unit	One antlerless elk	Dec. 1 - Mar. 15, 2020	10	619
210A1	Onion Peak No. 1*	One antlerless elk	Dec. 7-8, 14-15, 21-22, 28-29	10	97
210A2	Onion Peak No. 2*	One antlerless elk	Jan. 4-5, 11-12, 18-19, 25-26, 2020	11	75
210B1	Lewis & Clark No. 1*	One antlerless elk	Dec. 7-8, 14-15, 21-22, 28-29	10	110
210B2	Lewis & Clark No. 2*	One antlerless elk	Jan. 4-5, 11-12, 18-19, 25-26, 2020	10	99
210C1	Upper Nehalem No. 1*	One antlerless elk	Dec. 1 - Jan 31, 2020	25	158
210C2	Upper Nehalem No. 2*	One antlerless elk	Feb. 1 - Mar. 31, 2020	25	80
210D	Lower Columbia* (Master Hunter Only. Must have completed Master Hunter Program to apply.)	One antlerless elk	Dec. 1 - Mar. 15, 2020	28	36
210E	Young's Rvr*	One antlerless elk	Dec. 1 - Mar. 15, 2020	10	77
210F1	Camp McGregor No. 1*	One antlerless elk	Dec. 7-8, 14-15, 21-22, 28-29	10	78
210F2	Camp McGregor No. 2*	One antlerless elk	Jan. 4-5, 11-12, 18-19, 25-26, 2020	10	37
210G1	Central Saddle Mt No. 1*	One antlerless elk	Dec. 1 - Jan. 15, 2020	15	62
210G2	Central Saddle Mt No. 2*	One antlerless elk	Jan. 16 - Feb. 29, 2020	15	98
210X	Saddle Mt Unit No. 1	One 3 pt.+	Nov. 9 - Nov. 12	1,320	1,234
210Y	Saddle Mt Unit No. 2	One 3 pt.+	Nov. 16 - Nov. 22	1,320	1,201
211	Scappoose Unit	One antlerless elk	Jan. 1 - Mar. 31, 2020	20	307
211A1	North Plains No. 1*	One antlerless elk	Dec. 1 - Mar. 31, 2020	35	68
211A2	North Plains No. 2*	One antlerless elk	Dec. 1 - Dec. 31	39	11
211A3	North Plains No. 3*	One antlerless elk	Jan. 1 - Jan. 31, 2020	33	10
211A4	North Plains No. 4*	One antlerless elk	Feb. 1 - Mar. 31, 2020	33	12
211B	N Central Scappoose*	One antlerless elk	Jan. 1 - Mar. 31, 2020	30	144
211C	Banks*	One antlerless elk	Feb. 1 - Mar. 31, 2020	22	21
212	Wilson Unit	One antlerless elk	Dec. 1 - Mar. 15, 2020	10	455
212A1	Miami-Nehalem No. 1*	One antlerless elk	Dec. 1 - Jan. 31, 2020	25	152
212A2	Miami-Nehalem No. 2* Master Hunter Only. Must have completed Master Hunter Program to apply	One antlerless elk	Feb. 1 - Mar. 15, 2020	25	33
212B	Buick Canyon*	One antlerless elk	Dec. 15 - Mar. 15, 2020	10	83
214	Trask Unit*	One antlerless elk	Dec. 1 - Mar. 15, 2020	10	716

		MOLLED 200 SERIES	Tomo (domini		
HUNT#	HUNT NAME	BAG LIMIT	OPEN SEASON	2019 TAGS	2018 1 st Choice Applicants
214A1	W Trask No. 1*	One antlerless elk	Dec. 1 - Jan. 31, 2020	20	254
214A2	W Trask No. 2*	One antlerless elk	Feb. 1 - Mar. 15, 2020	20	74
214B1	Central Trask No. 1*	One antlerless elk	Jan. 1 - Feb. 14, 2020	16	111
214B2	Central Trask No. 2*	One antlerless elk	Feb. 15 - Mar. 31, 2020	16	154
214C	Wind Rvr*	One antlerless elk	Dec. 1 - Mar. 31, 2020	15	132
214D	Beaver Cr*	One antlerless elk	Dec. 1 - Mar. 31, 2020	25	117
214E	Pike*	One antlerless elk	Dec. 1 - Mar. 31, 2020	26	39
214F1	NE Trask No. 1*	One antlerless elk	Jan. 1 - Mar. 31, 2020	20	101
214F2	NE Trask No. 2*	One antlerless elk	Feb. 1 - Mar. 31, 2020	20	34
214G	Panther Cr*	One antlerless elk	Jan. 1 - Jan. 31, 2020	11	30
215A1	Willamette Plus No. 1*	One elk (Spike or antlerless elk from Aug. 24 - Oct. 31, 2019 in Monroe Subunit)	Aug.1 - Mar.31, 2020	75	251
215A2	Willamette Plus No. 2* See W.L. Finley Refuge pg. 83	One antlerless elk	Aug. 1 - March 31, 2020	220	147
216B	SW Santiam*	One antlerless elk	Jan. 1 - Jan. 31, 2020	10	176
216C1	Molalla No. 1*	One antlerless elk	Jan. 1 - Mar. 31, 2020	15	91
216C2	Molalla No. 2*	One antlerless elk	Jan. 1 - Jan. 31, 2020	16	17
216C3	Molalla No. 3*	One antlerless elk	Feb. 1 - Mar. 31, 2020	17	44
216D	Sandy*	One antlerless elk	Jan. 1 - Mar. 31, 2020	16	83
216E	Green Mt*	One antlerless elk	Jan. 1 - Mar. 31, 2020	10	15
216F	NW Santiam*	One antlerless elk	Jan. 1 - Mar. 31, 2020	20	100
217A	Lower Siletz Rvr*	One antlerless elk	Jan.1 - Jan. 31, 2020	10	126
217B	Upper Siletz Rvr*	One antlerless elk	Jan. 1 - Feb. 29, 2020	10	83
217C	Dallas*	One antlerless elk	Jan. 1 - Feb. 29, 2020	11	46
218A	NE Alsea*	One antlerless elk	Jan.1 - Jan. 31, 2020	11	148
218B	SW Alsea*	One antlerless elk	Dec. 14 - Dec. 31	11	190
218C	SE Alsea*	One antlerless elk	Jan.1 - Jan. 31, 2020	11	55
218D	SW Alsea Private Lands*	One antlerless elk	Jan. 1 - Feb. 29, 2020	10	49
218E	Central Alsea Private*	One antlerless elk	Jan. 1 - Feb. 29, 2020	10	100
218F	NW Alsea*	One antlerless elk	Jan. 1 - Feb. 29, 2020	10	129
219A	S Central McKenzie*	One antlerless elk	Jan. 1 - Jan. 31, 2020	11	134
219B	NW McKenzie*	One antlerless elk	Jan. 1 - Feb. 29, 2020	11	113
219C	Horse Rock*	One antlerless elk	Jan. 1 - Feb. 29, 2020	11	23
219D	Scott Mt*	One antlerless elk	Jan. 1 - Mar. 31, 2020	17	57
219E	Pengra*	One antlerless elk	Aug. 1 - Mar. 31, 2020	11	13
219F	Oakridge Private Lands* (Shotgun/Muzzleloader Only)	One antlerless elk	Jan. 1 - Feb. 29, 2020	21	30
220A	Noti-Saginaw*	One antlerless elk	Jan. 1 - Feb. 29, 2020	22	51
220B	W Siuslaw*	One antlerless elk	Jan. 1 - Feb. 29, 2020	50	202
220C	E Siuslaw*	One antlerless elk	Dec. 1 - Dec. 31	10	80
220D	Elkton*	One antlerless elk	Aug 1 - Mar. 31, 2020	40	243
221A	NW Indigo*	One antlerless elk	Dec. 21 - Dec. 29	22	62
221C	Harness Mt*	One antlerless elk	Feb. 1 - Feb. 29, 2020	21	27
221D	S Indigo Private Lands*	One antlerless elk	Dec 1- Feb. 29, 2020	10	56
221E	Mosby*	One antlerless elk	Feb. 1 - Feb. 29, 2020	15	71


Private lands will limit access for highlighted hunts. Do not apply unless you have access to a place to hunt.


HUNT#	HUNT NAME	BAG LIMIT	OPEN SEASON	2019 TAGS	2018 1 st Choice Applicants
222A	Dixon Private Lands*	One antlerless elk	Nov. 15 - Mar. 31, 2020	11	46
223A1	Melrose Unit No. 1*	One antlerless elk	Aug. 1 - Mar. 31, 2020	212	290
223A2	Melrose Unit No. 2*	One elk	Aug. 1- Mar. 31, 2020	10	372
224C	Tioga Private*	One antlerless elk	Dec. 1 - Feb. 29, 2020	100	1,093
224X	Tioga Unit No. 1	One 3pt+	Nov. 9 - Nov. 13	1,400	674
224Y	Tioga Unit No. 2	One 3pt+	Nov. 16 - Nov. 24	1,400	725
225A	N Sixes*	One antlerless elk	Dec. 1 - Feb. 29, 2020	200	309
225B	Curry Private*	One antlerless elk	Dec. 1 - Feb. 29, 2020	20	120
225X	Sixes Unit No. 1	One bull elk	Nov. 9 - Nov. 13	140	244
225Y	Sixes Unit No. 2	One bull elk	Nov. 16 - Nov. 24	140	248
226A	Powers Unit Private*	One antlerless elk	Dec. 1 - Feb. 29, 2020	20	150
226X	Powers Unit No. 1	One spike elk	Nov. 9 - Nov. 13	400	108
226Y	Powers Unit No. 2	One bull elk	Nov. 16 - Nov. 24	105	658
227X	Chetco Unit No. 1	One bull elk	Nov. 9 - Nov. 13	77	172
227Y	Chetco Unit No. 2	One bull elk	Nov. 16 - Nov. 24	76	150
228A	Applegate-Evans Cr*	One antlerless elk	Nov. 15 - Mar. 31, 2020	20	154
230A	W Rogue *	One antlerless elk	Nov. 15 - Mar. 31, 2020	25	299
232X	Klamath Falls Unit No. 1	One bull elk	Oct. 23 - Oct. 27	77	25





HUNT#	HUNT NAME	BAG LIMIT	OPEN SEASON	2019 TAGS	2018 1 st Choice Applicants
232Y	Klamath Falls Unit No. 2	One bull elk	Nov. 2 - Nov. 10	55	27
233X	Sprague No. 1*	One bull elk	Oct. 23 - Oct. 27	220	60
233Y	Sprague No. 2*	One bull elk	Nov. 2 - Nov. 10	110	112
234A	Little Rvr*	One antlerless elk	Aug. 3 - Aug. 16, Nov. 16 - Nov. 30	10	179
234B	Tumalo*	One antlerless elk	Nov. 23 - Dec. 31	58	154
235A	Badlands*	One antlerless elk	Aug. 15 - Oct. 15	68	176
235X	Paulina-E Fort Rock No. 1*	One bull elk	Oct. 23 - Oct. 27	605	643
235Y	Paulina-E Fort Rock No. 2*	One bull elk	Nov. 2 - Nov. 10	385	628
236A	Maury-Hampton Butte*	One antlerless elk	Aug. 15 - Nov. 15	40	181
236X	Maury Unit No. 1	One bull elk	Oct. 23 - Oct. 27	55	236
236Y	Maury Unit No. 2	One bull elk	Nov. 2 - Nov. 10	54	207
237A	N Ochoco*	One antlerless elk	Aug. 15 - Dec. 31	110	137
237B	Crooked Rvr*	One antlerless elk	Aug. 15 - Dec. 31	220	139
237C1	Ochoco Private No. 1*	One elk	Oct. 23 - Oct. 27	50	67
237C2	Ochoco Private No. 2*	One elk	Nov. 2 - Nov. 10	50	91
237X	Ochoco Unit No. 1	One bull elk	Oct. 23 - Oct. 27	187	1,691
237Y	Ochoco Unit No. 2	One bull elk	Nov. 2 - Nov. 10	180	1,804





Private lands will limit access for highlighted hunts. Do not apply unless you have access to a place to hunt.

HUNT#					
HUNI#	HUNT NAME	BAG LIMIT	OPEN SEASON	2019 TAGS	2018 1 st Choice Applicants
238A	SW Grizzly*	One antlerless elk	Aug. 15 - Dec. 31	428	332
238B	N Grizzly Private*	One antlerless elk	Aug. 15 - Nov. 30	110	115
238C1	Grizzly Private No. 1*	One elk	Oct. 23 - Oct. 27	110	66
238C2	Grizzly Private No. 2*	One elk	Nov. 2 - Nov. 10	138	130
238X	Grizzly Unit No. 1	One bull elk	Oct. 23 - Oct. 27	64	331
238Y	Grizzly Unit No. 2	One bull elk	Nov. 2 - Nov. 10	61	315
240A	Maupin-W Biggs*	One antlerless elk	Oct. 12 - Nov. 30	165	47
240B	Maupin-W Biggs Private*	One antlerless elk	Aug. 1 - Feb. 29, 2020	385	188
241A	The Dalles Watershed*	One elk	Oct. 23 - Oct. 27	33	90
241B	White Rvr-Hood*	One antlerless elk	Nov. 16 - Nov. 24	52	270
241C1	N White Rvr-Hood No. 1*	One antlerless elk	Dec. 1 - Jan. 15, 2020	47	131
241C2	N White Rvr-Hood No. 2*	One antlerless elk	Jan. 16 - Feb. 29, 2020	50	79
241D	Larch Cr*	One antlerless elk	Dec. 1 - Feb. 29, 2020	47	59
244A	Columbia Basin	One antlerless elk	Aug. 1 - Mar. 31, 2020	110	131
245A1	N Fossil Private No. 1*	One bull elk	Oct. 23 - Oct. 27	330	46
245A2	N Fossil Private No. 2*	One elk	Nov. 2 - Nov. 10	330	121
245B1	S. Fossil Private No. 1*	One bull elk	Oct. 23 - Oct. 27	770	44
245B2	S. Fossil Private No. 2*	One elk	Nov. 2 - Nov. 10	770	137
245C	N Fossil *	One antlerless elk	Nov. 16 - Nov. 24	22	33
245D1	S Fossil No. 1*	One antlerless elk	Nov. 16 - Nov. 24	165	28
245D2	S Fossil No. 2*	One antlerless elk	Nov. 30 - Dec. 8	121	8
245D3	S Fossil No. 3*	One antlerless elk	Dec. 14 - Dec. 22	66	25
245E	Fossil - E Biggs Agri*	One antlerless elk	Aug. 1 - Mar. 31, 2020	688	542
245X	Fossil Unit No. 1	One bull elk	Oct. 23 - Oct. 27	330	155
245Y	Fossil Unit No. 2	One bull elk	Nov. 2 - Nov. 10	330	142
246	Murderers Cr Unit	One antlerless elk	Nov. 16 - Nov. 24	440	625
246A	W Murderers Cr*	One elk	Nov. 2 - Nov. 10	495	1,699
246B	E Murderers Cr*	One elk	Nov. 2 - Nov. 10	275	587
246D	Upper John Day Rvr*	One antlerless elk	Dec. 1 - Dec. 31	105	22
246E	Murderers Cr Private Lands Plus* Must be listed on Landowner Permission Form to apply for this hunt (see hunt desc.)	One antlerless elk	Aug. 1 - Dec. 31	193	110
246X	Murderers Cr Unit	One bull elk	Oct. 23 - Oct. 27	468	1,147
247	Northside Unit	One antlerless elk	Nov. 16 - Nov. 24	330	464
247A1	Northside Private Lands No. 1* Must be listed on Landowner Permisssion Form to apply for this hunt (see hunt desc.)	One elk	Oct. 23 - Oct. 27	165	104
247A2	Northside Private Lands No. 2* Must be listed on Landowner Permisssion Form to apply for this hunt (see hunt desc.)	One elk	Nov. 2 - Nov. 10	165	137
247B	W Northside*	One elk	Nov. 2 - Nov. 10	300	528
247C	E Northside*	One elk	Nov. 2 - Nov. 10	409	1,325
247D1	Northside - Ritter Private No.1* Must be listed on Landowner Permisssion Form to apply for this hunt (see hunt desc.)	One antlerless elk	Aug. 1 - Dec. 31	600	398

	CLIVIER INC CONTROLLED ZOO SERIES HONTS (CONTINUED)					
HUNT#	HUNT NAME	BAG LIMIT	OPEN SEASON	2019 TAGS	2018 1 st Choice Applicants	
247D2	Northside - Ritter Private No.2* Must be listed on Landowner Permisstion Form to apply for this hunt (See hunt desc.)	One antlerless elk	Jan. 1 - Mar. 31, 2020	150	52	
247X	Northside Unit	One bull elk	Oct. 23 - Oct. 27	413	963	
248A1	Heppner No. 1*	One bull elk	Oct. 23 - Oct. 27	715	3,327	
248A2	Heppner No. 2*	One spike elk	Oct. 23 - Oct. 27	825	281	
248B1	Ritter No. 1*	One elk	Oct. 23 - Oct. 27	138	94	
248B2	Ritter No. 2*	One elk	Nov. 2 - Nov. 10	220	99	
248C	Monument*	One antlerless elk	Aug. 1 - Dec. 31	62	74	
248D	Heppner*	One antlerless elk	Nov. 16 - Nov. 24	30	331	
248E	Willow Creek*	One antlerless elk	Aug. 1 - Dec. 31	80	169	
249A1	Ukiah Unit No. 1	One bull elk	Oct. 23 - Oct. 27	436	2,542	
249A2	Ukiah Unit No. 2	One spike elk	Oct. 23 - Oct. 27	990	175	
249B	McKay Cr*	One antlerless elk	Nov. 16 - Dec. 8	83	100	
249C	Central Ukiah*	One antlerless elk	Nov. 16 - Nov. 24	62	223	
249D	South Ukiah*	One antlerless elk	Nov. 16 - Nov. 24	65	335	
250A	Desolation Unit	One antlerless elk	Nov. 16 - Nov. 24	11	193	
250X	Desolation Unit	One bull elk	Oct. 23 - Oct. 27	1,100	2,078	
251A	N Sumpter*	One bull elk	Oct. 23 - Oct. 27	770	1,227	
251B1	S Sumpter No. 1 *	One elk	Oct. 23 - Oct. 27	138	113	
251B2	S Sumpter No. 2*	One elk	Nov. 2 - Nov. 10	138	112	
251C	N Sumpter*	One antlerless elk	Oct. 12 - Oct. 20	11	146	
251D	S Sumpter*	One antlerless elk	Oct. 12 - Dec. 31	193	129	
251E1	Elkhorn Mt No. 1*	One antlerless elk	Oct. 12 - Oct. 20	21	68	
251E2	Elkhorn Mt No. 2*	One antlerless elk	Nov. 16 - Nov. 24	21	90	
252A1	Starkey Unit No. 1*	One bull elk	Oct. 23 - Oct. 27	413	2,713	
252A2	Starkey Unit No. 2*	One spike elk	Oct. 23 - Oct. 27	2,530	66	
252B	S Starkey*	One antlerless elk	Nov. 16 - Nov. 24	10	190	
252C	S Starkey Private*	One antlerless elk	Nov. 16 - Nov. 24	110	59	
252D1	Starkey Experimental Forest No. 1*	One antlerless elk	Oct. 5 - Oct. 9	<mark>100</mark>	NEW	
252D2	Starkey Experimental Forest No. 2*	One antlerless elk	Oct. 12 - Oct. 16	<mark>100</mark>	NEW	
252D3	Starkey Experimental Forest No. 3*	One elk	Oct. 23 - Oct. 27	50	680	
252D4	Starkey Experimental Forest No. 4*	One antlerless elk	Nov. 2 - Nov. 10	100	532	
252E1	Shaw Mt No. 1*	One antlerless elk	Oct. 5 - Oct. 27	104	83	
252E2	Shaw Mt No. 2*	One antlerless elk	Nov. 2 - Nov. 24	110	61	
252E3	Peach Cr*	One elk	Nov. 2 - Nov. 10	12	63	
252F	N Starkey*	One antlerless elk	Nov. 30 - Dec. 8	10	46	
253A1	S Catherine Cr Private No. 1*	One antlerless elk	Sept. 1 - Oct. 31	220	111	
253A2	S Catherine Cr Private No. 2*	One antlerless elk	Nov. 1 -Dec. 31	212	139	
253B	S Catherine Cr*	One antlerless elk	Nov. 16 - Nov. 24	28	60	
253C1	Mt Harris No. 1*	One antlerless elk	Nov. 16 - Nov. 24	110	79	
253C2	Mt Harris No. 2*	One antlerless elk	Dec. 16 - Dec. 31	110	41	
253X	Catherine Cr Unit	One bull elk	Oct. 23 - Oct. 27	275	604	
254A	Pumpkin Ridge*	One antlerless elk	Aug. 15 - Sept. 22, Nov. 16 - Dec. 31	125	206	
254X	Mt Emily Unit No. 1	One spike elk	Oct. 23 - Oct. 27	660	264	
254Y1	Mt Emily Unit No. 2	One bull elk	Oct. 23 - Nov. 10	57	4,866	

Private lands will limit access for highlighted hunts. Do not apply unless you have access to a place to hunt.

	CENTERINE CON	HOMES (CONTINUED)			
HUNT#	HUNT NAME	BAG LIMIT	OPEN SEASON	2019 TAGS	2018 1 st Choice Applicants
254Y2	Mt Emily Unit No. 3	One spike elk	Nov. 2 - Nov. 10	330	194
255A	Mill Cr Watershed*	One antlerless or 3pt+ bull elk	Oct. 26 - Nov. 3	20	246
255B	Walla Walla Private*	One antlerless elk	Aug. 1 - Dec. 31	20	61
255X	Walla Walla No. 1*	One spike elk	Oct. 23 - Oct. 27	330	31
255Y1	Walla Walla No. 2*	One bull elk	Oct. 23 - Nov. 10	26	1,226
255Y2	Walla Walla No. 3*	One spike elk	Nov. 2 - Nov. 10	193	32
256A	Bartlett Bench*	One antlerless elk	Aug. 1 - Aug. 18, Oct. 12 - Oct. 20	22	27
256X	Wenaha Unit No. 1	One spike elk	Oct. 23 - Oct. 27	385	143
256Y1	Wenaha Unit No. 2	One bull elk	Oct. 23 - Nov. 10	40	3,730
256Y2	Wenaha Unit No. 3	One spike elk	Nov. 2 - Nov. 10	220	103
257A	Elk Cr*	One antlerless elk	Aug. 1 - Aug. 18, Nov. 16 - Nov. 24	15	47
257B1	Flora No. 1*	One antlerless elk	Aug. 1 - Aug. 18, Oct. 23 - Oct. 27, Nov. 2 - Nov. 10	31	74
257B2	Flora No. 2*	One antlerless elk	Oct. 23 - Oct. 27, Nov. 2 - Nov. 10	33	18
257C	Whisky Cr*	One antlerless elk	Aug. 1 - Aug. 18, Nov. 23 - Dec. 8	47	96
257D	E Sled Springs*	One antlerless elk	Nov. 16 - Nov. 22	50	130
257E	W Sled Springs*	One antlerless elk	Nov. 16 - Nov. 22	78	178
257F	Cricket Flat*	One antlerless elk	Nov. 2 - Nov. 24	54	47
257X	Sled Springs Unit No. 1	One bull elk	Oct. 23 - Oct. 27	540	2,362
257Y	Sled Springs Unit No. 2	One spike elk	Nov. 2 - Nov. 10	440	163
258A1	Zumwalt No. 1*	One antlerless elk	Aug. 24 - Sept. 4	110	92
258A2	Zumwalt No. 2*	One antlerless elk	Sept. 7 - Sept. 22	110	123
258A3	Zumwalt No. 3*	One antlerless elk	Oct. 12 - Oct. 20	110	72
258A4	Zumwalt No. 4*	One antlerless elk	Nov. 13 - Nov. 27	110	147
258A5	Zumwalt No. 5*	One antlerless elk	Nov. 30 - Dec. 11	110	81
258A6	Zumwalt No. 6*	One antlerless elk	Dec. 14 - Dec. 25	110	25
258A7	Zumwalt No. 7*	One antlerless elk	Dec. 28 - Jan. 8, 2020	110	20
258X	Chesnimnus Unit No. 1	One bull elk	Oct. 23 - Oct. 27	385	1,083
258Y	Chesnimnus Unit No. 2	One bull elk	Nov. 2 - Nov. 10	385	849
259	Snake Rvr Unit	One antlerless elk	Dec. 1 - Dec. 31	165	217
259X	Snake Rvr Unit No. 1*	One spike elk	Oct. 23 - Oct. 27	330	63
259Y	Snake Rvr Unit No. 2*	One bull elk	Nov. 2 - Nov. 10	275	1,218
260A	Alder Slope*	One antlerless elk	Oct. 12 - Oct. 20, Dec. 1 - Dec. 31	81	87
260X	Minam Unit No. 1	One bull elk	Oct. 23 - Oct 27	550	216
260Y	Minam Unit No. 2	One bull elk	Nov. 2 - Nov. 10	550	228
261	Imnaha Unit	One antlerless elk	Nov. 16 - Nov. 24	275	342
261A1	Clear Lake - Deadhorse No. 1*	One antlerless elk	Nov. 11 - Nov. 15	33	6
261A2	Clear Lake - Deadhorse No. 2*	One antlerless elk	Dec. 1 - Dec. 31	83	36
261X	Imnaha Unit	One bull elk	Oct. 23 - Oct 27	330	1,124
262	Pine Cr Unit	One antlerless elk	Nov. 16 - Nov. 24	193	206
262X	Pine Cr Unit	One bull elk	Oct. 23 - Oct. 27	330	774
263	Keating Unit	One antlerless elk	Nov. 16 - Nov. 24	86	280
263X	Keating Unit	One bull elk	Oct. 23 - Oct. 27	248	592
264A1	Lookout Mt Unit No. 1	One antlerless elk	Oct. 12 - Nov. 30	165	115
264A2	Lookout Mt Unit No. 2	One antierless elk	Dec. 1 - Jan. 31, 2020	165	114
264X	Lookout Mt Unit No. 1	One elk	Oct. 23 - Oct. 27	165	185
20171			000.20 000.27	100	100

CENTERFIRE CONTROLLED 200 SERIES HUNTS (CONTINUED)

IIIINT //	IIIIIT NAME	DAC LIMIT	OPENCEACON	0010 TAGG	2018 1st CHOICE
HUNT#	HUNT NAME	BAG LIMIT	OPEN SEASON	2019 TAGS	APPLICANTS
264Y	Lookout Mt Unit No. 2	One elk	Nov. 2 - Nov. 10	165	147
265A1	W Beulah No. 1*	One bull elk	Oct. 23 - Oct. 27	385	594
265A2	W Beulah No. 2*	One elk	Nov. 2 - Nov. 10	214	884
265A3	W Beulah No. 3*	One antlerless elk	Nov. 16 - Nov. 24	110	107
265B1	E Beulah No. 1*	One elk	Oct. 23 - Oct. 27	440	157
265B2	E Beulah No. 2*	One elk	Nov. 2 - Nov. 10	440	164
265B3	E Beulah No. 3*	One antlerless elk	Nov. 16 - Dec. 31	382	261
265C	Bully Cr*	One antlerless elk	Aug. 1 - Feb. 29, 2020	125	412
266A1	Drewsey Valley No. 1*	One antlerless elk	Aug. 15 - Sept. 30	88	56
266A2	Drewsey Valley No. 2*	One antlerless elk	Nov. 1 - Nov. 30	33	29
266B	N Malheur Rvr*	One antlerless elk	Nov. 16 - Nov. 24	413	604
266C	S Malheur Rvr*	One antlerless elk	Aug. 15 - Sept. 30	165	172
266X	N Malheur Rvr No. 1*	One bull elk	Oct. 23 - Oct. 27	440	750
266Y	N Malheur Rvr No. 2*	One bull elk	Nov. 2 - Nov. 10	440	677
267	Owyhee Unit	One antlerless elk	Oct. 12 - Jan. 31, 2020	76	210
268A	E Whitehorse*	One antlerless elk	Oct. 12 - Jan. 31, 2020	83	51
271A1	Silvies - N Juniper No. 1*	One antlerless elk	Aug. 15 - Sept. 30	165	182
271A2	Silvies - N Juniper No. 2*	One antlerless elk	Nov. 1 - Nov. 30	133	180
271B1	N Juniper No. 1*	One antlerless elk	Dec. 1 - Dec. 31	44	20
271B2	N Juniper No. 2*	One antlerless elk	Jan. 1 - Jan. 31, 2020	44	6
272A	Silvies Unit	One antlerless elk	Nov. 16 - Nov. 24	715	981
272B	W Silvies*	One antlerless elk	Nov. 30 - Dec. 8	138	36
272X	Silvies Unit No. 1	One bull elk	Oct. 23 - Oct. 27	550	1,266
272Y	Silvies Unit No. 2	One bull elk	Nov. 2 - Nov. 10	545	1,061
273A	North Wagontire*	One antlerless elk	Aug. 15 - Sept. 30	28	80
274X	Warner No. 1	One bull elk	Oct. 23 - Oct. 27	55	47
274Y	Warner No. 2	One bull elk	Nov. 2 - Nov. 10	55	28
275X	Interstate Unit No. 1	One bull elk	Oct. 23 - Oct. 27	330	140
275Y	Interstate Unit No. 2	One bull elk	Nov. 2 - Nov. 10	165	243
276X	Silver Lake Unit No. 1	One bull elk	Oct. 23 - Oct. 27	350	82
276Y	Silver Lake Unit No. 2	One bull elk	Nov. 2 - Nov. 10	200	171
277A	North Lake*	One antlerless elk	Aug. 1 - Mar. 31, 2020	150	621
278A1	High Desert No. 1*	One elk	Oct. 23 - Oct. 29	440	860
278A2	High Desert No. 2*	One elk	Nov. 2 - Nov. 10	440	919

ELK HOOF DISEASE

ODFW is asking hunters to report limping elk or animals with abnormal hooves. Report sightings to the ODFW's elk hoof disease online reporting page http://www.dfw.state.or.us/wildlife/health_program/elk_hoof_disease/ or call or email ODFW's Wildlife Health Lab (1-866-968-2600 / Wildlife.Health@ state.or.us). Hoof Disease can be caused by a bacterial infection causing severe lameness in elk resulting in deformed, overgrown, infected, or sloughed hooves www.dfw.state.or.us/wildlife/health_program/elk_hoof_disease/. Hunters finding hoof abnormalities in their harvested animals are asked to take pictures and save all hooves of elk with hoof deformities. Hoof disease does not affect the meat of elk harvested by hunters and poses no risk to human health. However, lame elk may be in poorer body condition and appear thin.



Additional Regulations

Successful applicants for controlled elk archery hunts will need to purchase their controlled archery elk tag that will be valid for both the general archery elk season and controlled archery season. Tags must be purchased by the day before general archery season begins. Hunters who harvest an elk during the general archery hunting season may not hunt in the controlled archery season.

Private lands will limit access for highlighted hunts. Do not apply unless you have access to a place to hunt.

ARCHERY CONTROLLED 200 SERIES HUNTS

HUNT #	HUNT NAME	BAG LIMIT	OPEN SEASON	2019 TAGS	2018 1 st Choice Applicants
216R	Santiam Bow*	One antlerless elk	Nov. 23 - Dec. 8	880	110
217R	Stott Mt Unit Bow	One antlerless elk	Nov. 23 - Dec. 8	275	84
218R	Alsea Unit Bow	One antlerless elk	Nov. 23 - Dec. 8	550	227
219R	McKenzie Unit Bow*	One antlerless elk	Nov. 23 - Dec. 8	770	93
221R	N Indigo Bow*	One antlerless elk	Nov. 23 - Dec. 8	550	23
224R	Tioga Unit Bow	One 3pt + bull elk	Jan. 4 - Jan. 19, 2020	330	98
226R	Powers Unit Bow	One elk	Aug. 24 - Sept. 22	63	262
230R	W Rogue Bow*	One antlerless elk	Jan. 1 - Feb. 29, 2020	55	59
234R	Upper Deschutes Bow	One elk	Aug. 24 - Sept. 22	92	137
236R	Maury Unit Bow	One elk	Aug. 24 - Sept. 22	110	61
237R1	Ochoco Unit Bow No. 1 Deer bowhunter must also have a controlled Ochoco Unit elk bow tag (used or unused) to hunt deer in the Ochoco Unit.	One elk	Aug. 24 - Sept. 22	135	528
237R2	Ochoco Unit Bow No. 2 Deer bowhunter must also have a controlled Ochoco Unit elk bow tag (used or unused) to hunt deer in the Ochoco Unit.	One bull elk	Aug. 24 - Sept. 22	572	869
239R	Metolius Bow	One elk	Aug. 24 - Sept. 22	83	40
248R	Heppner Bow*	One elk	Aug. 24 - Sept. 22	158	347
249R	Ukiah Unit Bow	One elk	Aug. 24 - Sept. 22	321	353
252R1	Starkey Exp. Forest Bow*	One elk	Sept. 7 - Sept. 15	50	174
252R2	Shaw Mt Bow*	One elk	Aug. 24 - Sept. 22	110	6
254R1	Mt Emily Unit Bow No. 1	One bull elk	Aug. 24 - Sept. 22	55	2,075
254R2	Mt Emily Unit Bow No. 2	One spike elk	Aug. 24 - Sept. 22	176	48
255R1	Walla Walla Bow No. 1*	One bull elk	Aug. 24 - Sept. 22	25	596
255R2	Walla Walla Bow No. 2*	One spike elk	Aug. 24 - Sept. 22	55	8
256R1	Wenaha Unit Bow No. 1	One bull elk	Aug. 24 - Sept. 22	40	2,763
256R2	Wenaha Unit Bow No. 2	One spike elk	Aug. 24 - Sept. 22	165	30
257R1	Sled Springs Unit Bow No. 1	One elk	Aug. 24 - Sept. 22	208	1,255
257R2	Sled Springs Unit Bow No. 2	One antlerless or spike elk	Aug. 24 - Sept. 22	165	167
258R1	Chesnimnus Unit Bow No. 1	One elk	Aug. 24 - Sept. 22	324	753
258R2	Chesnimnus Unit Bow No. 2	One antlerless or spike elk	Aug. 24 - Sept. 22	83	98
259R	Snake River Unit Bow	One elk	Aug. 24 - Sept. 22	110	21
274R	Warner Unit Bow	One bull elk	Aug. 24 - Sept. 22	55	20

Private lands will limit access for highlighted hunts. Do not apply unless you have access to a place to hunt.

MUZZLELOADER CONTROLLED 200 SERIES HUNTS

HUNT#	HUNT NAME	BAG LIMIT	OPEN SEASON	2019 TAGS	2018 1 st Choice Applicants
200M1	NW Cascades*	One elk** outside all USFS lands **One bull inside all USFS lands	Nov. 9 - Nov. 15	500	307
200M2	SW Cascade*	One elk** outside all USFS lands **One bull inside all USFS lands	Nov. 9 - Nov. 15	400	438
214M	NE Trask*	One elk	Dec. 18 - Dec. 31	42	101
224M	Tioga Unit	One bull elk	Dec. 7 - Dec. 22	220	377
234M	E Cascade*	One elk	Nov. 2 - Nov. 10	196	518
235M	Paulina - E Fort Rock*	One elk	Oct. 12 - Oct. 20	77	128
248M	Pole Cr*	One bull elk	Oct. 12 - Oct. 20	27	248
251M1	Elkhorn No. 1*	One antlerless elk	Aug. 1 - Oct. 15	55	38
251M2	Elkhorn No. 2*	One antlerless elk	Oct. 16 - Dec. 31	55	32
254M1	Union Agri No. 1*	One antlerless elk	Aug. 1 - Oct. 31	161	148
254M2	Union Agri No. 2*	One antlerless elk	Nov. 1 - Jan. 31, 2020	273	157
260M	Eagle Cap*	One bull elk	Oct. 12 - Oct. 20	55	47
265M	E Grant*	One elk	Oct. 12 - Oct. 20	193	249
278M	High Desert*	One elk	Oct. 12 - Oct. 20	138	154

YOUTH ONLY CONTROLLED 200 SERIES HUNTS

HUNT#	HUNT NAME	BAG LIMIT	OPEN SEASON	2019 TAGS	2018 1 st Choice Applicants
210T	Saddle Mt Unit	One antlerless elk	Aug. 1 - Dec. 31	10	112
211T	Scappoose Unit	One antlerless elk	Aug. 1 - Dec. 31	10	94
212T1	Wilson Unit No. 1	One antlerless elk	Aug. 1 - Dec. 31	10	87
212T2	Wilson Unit No. 2	One antlerless elk	Dec. 21 - Dec. 29	31	52
212T3	Wilson Unit No. 3	One antlerless elk	Dec. 28 - Jan. 5, 2020	32	48
214T	Trask Unit*	One antlerless elk	Aug. 1 - Dec. 31	10	118
216T	Santiam Unit*	One antlerless elk	Aug. 1 - Dec. 31	20	107
217T	Stott Mt Unit	One antlerless elk	Aug. 1- Dec. 31	10	37
218T	Alsea Unit	One antlerless elk	Aug. 1- Dec. 31	10	95
219T	McKenzie Unit	One antlerless elk	Aug. 1- Dec. 31	20	78
220T	Siuslaw Unit	One antlerless elk	Aug. 1- Dec. 31	10	38
221T1	Indigo Unit	One antlerless elk	Aug. 1- Dec. 31	20	60
221T2	Sutherlin*	One antlerless elk	Jan. 1- Jan. 31, 2020	21	6
222T	Dixon Unit	One antlerless elk	Aug. 1- Dec. 31	10	33
223T	Melrose Unit*	One antlerless elk	Aug. 1 - Mar. 31, 2020	10	20
224T1	Tioga Unit	One antlerless elk	Aug. 1 - Dec. 31	10	192
224T2	Callahan*	One antlerless elk	Jan. 4-5, 11-12, 18-19, 2020	11	21
224T3	Old Blue*	One antlerless elk	Jan. 4-5, 11-12, 18-19, 2020	11	25
225T1	Sixes Unit No. 1	One antlerless elk	Aug. 1 - Dec. 31	26	36

Private lands will limit access for highlighted hunts. Do not apply unless you have access to a place to hunt.

YOUTH ONLY CONTROLLED 200 SERIES HUNTS (CONTINUED)

	100111 01121 0	The state of the s	OO SEKIES HONIS (CI		
HUNT#	HUNT NAME	BAG LIMIT	OPEN SEASON	2019 TAGS	2018 1 st Choice Applicants
225T2	Sixes Unit No. 2	One antlerless elk	Jan. 1 - Mar. 31, 2020	52	18
226T	Powers Unit	One antlerless elk	Aug. 1 - Dec. 31	25	100
227T	Chetco Unit	One antlerless elk	Aug. 1 - Dec. 31	10	46
228T	Applegate-Evans Cr*	One antlerless elk	Aug. 1 - Dec. 31	10	21
230T1	Rogue Unit	One antlerless elk	Aug. 1 - Dec. 31	30	132
230T2	W Rogue*	One antlerless elk	Aug. 1 - Mar. 31, 2020	35	46
231T	Keno Unit	One antlerless elk	Aug. 1 - Dec. 31	15	80
233T	Sprague Unit	One antlerless elk	Aug. 1 - Dec. 31	15	21
234T	E Cascade*	One antlerless elk	Aug. 1 - Dec. 31	50	150
235T	Paulina-E. Ft Rock*	One antlerless elk	Aug. 1 - Dec. 31	50	92
236T	Maury Unit	One antlerless elk	Aug. 1 - Dec. 31	10	22
237T1	Ochoco Unit No. 1	One antlerless elk	Aug. 1 - Dec. 31	10	93
237T2	Ochoco Unit No. 2	One antlerless elk	Oct. 12 - Oct. 20	100	112
238T	Grizzly Unit	One antlerless elk	Aug. 1 - Dec. 31	10	29
240T	Maupin-W Biggs*	One antlerless elk	Aug. 1 - Dec. 31	10	14
241T	White Rvr-Hood*	One antlerless elk	Aug. 1 - Dec. 31	10	41
244T	Umatilla*	One antlerless elk	Aug. 1 - Dec. 31	50	147
245T	Fossil Unit	One antlerless elk	Aug. 1 - Dec. 31	50	38
246T1	Murderers Cr - Northside*	One antlerless elk	Aug. 1 - Dec. 31	50	148
246T2	Flat Cr*	One antlerless elk	Aug. 1 - Aug. 23	33	4
248T	Heppner Unit	One antlerless elk	Aug. 1 - Dec. 31	50	232
250T	Desolation Unit	One antlerless elk	Aug. 1 - Dec. 31	10	65
251T	Sumpter Unit	One antlerless elk	Aug. 1 - Dec. 31	20	53
252T1	Starkey Unit*	One antlerless elk	Aug. 1 - Dec. 31	20	101
252T2	Glass Hill*	One elk	Nov. 16 - Dec. 31	3	189
253T	Catherine Cr Unit	One antlerless elk	Aug. 1 - Dec. 31	20	52
257T	Sled Springs Unit	One antlerless elk	Aug. 1 - Dec. 31	10	63
258T	Chesnimnus Unit	One antlerless elk	Aug. 1 - Dec. 31	10	59
259T	Snake Rvr Unit	One antlerless elk	Aug. 1 - Dec. 31	10	30
260T	Minam Unit	One antlerless elk	Aug. 1 - Dec. 31	10	16
261T	Imnaha Unit	One antlerless elk	Aug. 1 - Dec. 31	55	100
262T	Pine Creek Unit	One antlerless elk	Aug. 1 - Dec. 31	21	56
263T	Keating Unit	One antlerless elk	Aug. 1 - Dec. 31	22	45
264T	Lookout Mt Unit	One antlerless elk	Aug. 1 - Dec. 31	40	43
265T	Beulah Unit	One antlerless elk	Aug. 1 - Dec. 31	10	37
266T	N Malheur Rvr*	One antlerless elk	Aug. 1 - Dec. 31	10	41
272T	Silvies Unit	One antlerless elk	Aug. 1 - Dec. 31	10	62
276T	Silver Lake Unit	One antlerless elk	Aug. 1 - Dec. 31	15	30
278T	High Desert*	One antlerless elk	Aug. 1 - Dec. 31	10	40

Why Non-lead Ammunition?



On impact, lead ammunition loses a portion of its weight, spreading toxic fragments along the wound channel and throughout the body.



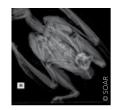
This x-ray shows the many fragments left behind in a mule deer neck shot with a lead bullet.

Fragments of lead remain in the carcass and in the discarded gut pile. Burying the gut pile doesn't solve the problem. Scavenging animals can unearth buried gut piles, re-exposing the remains and the lead fragments for consumption.



This X-ray of a deer gut pile shows toxic lead fragments.

Scavenging animals ingest lead fragments when eating gut piles.



This X-ray shows a bald eagle with lead fragments in its stomach.

Hunters are helping.

Hunters are choosing to use non-lead and taking other actions to reduce lead exposure. Result: significant reduction of lead available to scavenging wildlife. Get the most out of your non-lead ammunition

Tips for success at **HuntingWithNonLead.org**













PRONGHORN ANTELOPE SEASONS

Additional Regulations

 No person shall shoot at a pronghorn antelope from a point within 50 yards of a motor vehicle including aircraft, except persons that have an "Oregon Disabilities Hunting and Fishing Permit" (see page 23).

Hunt Area

Entire Wildlife Management Unit unless indicated with an asterisk(*). See page 102 for controlled hunt boundary descriptions.

Tag Sale Deadline

The day before the hunt begins.

Private lands will limit access for highlighted hunts. Do not apply unless you have access to a place to hunt.

CENTERFIRE CONTROLLED 400 SERIES HUNTS

HUNT#	HUNT NAME	BAG LIMIT	OPEN SEASON	2019 TAGS	2018 1 st Choice Applicants
435	Paulina Unit	One buck pronghorn	Aug. 10 - Aug. 18	16	520
436	Maury Unit	One buck pronghorn	Aug. 10 - Aug. 18	27	649
437	Ochoco Unit	One buck pronghorn	Aug. 10 - Aug. 18	95	1,795
438	Grizzly Unit	One buck pronghorn	Aug. 10 - Aug. 18	11	265
440	Maupin - W Biggs*	One pronghorn either sex	Aug. 10 - Aug. 18	10	192
443A1	Columbia Plateau No. 1*	One doe or fawn pronghorn	Oct. 12 - Oct. 20	55	76
443A2	Columbia Plateau No. 2*	One buck pronghorn	Oct. 12 - Oct. 20	20	327
445A	S Fossil-Winlock No. 1*	One doe or fawn pronghorn	Oct. 12 - Oct. 20	22	44
445B	S Fossil-Winlock No. 2*	One buck pronghorn	Oct. 12 - Oct. 20	11	<mark>NEW</mark>
446	Murderers Cr Unit	One buck pronghorn	Aug. 10 - Aug. 18	54	643
447	Northside - Ritter*	One buck pronghorn	Aug. 10 - Aug. 18	6	123
<mark>451</mark>	Sumpter Unit	One buck pronghorn	Aug. 10 - Aug. 18	5	NEW
463	Keating Unit	One buck pronghorn	Aug. 10 - Aug. 18	5	257
464	Lookout Mt Unit	One buck pronghorn	Aug. 10 - Aug. 18	8	320
465	Beulah Unit	One pronghorn either sex	Aug. 10 - Aug. 18	27	810
466A1	Malheur Rvr No. 1	One pronghorn either sex	Aug. 10 - Aug. 18	86	1,336
466A2	Malheur Rvr No. 2	One pronghorn either sex	Aug. 21 - Aug. 29	86	956
466B	Harney Basin*	One doe or fawn pronghorn	Aug. 31 - Sept. 15	55	147
467	Owyhee Unit	One pronghorn either sex	Aug. 10 - Aug. 18	64	1,274
468A1	Whitehorse Unit No. 1	One pronghorn either sex	Aug. 10 - Aug. 18	76	1,714
468A2	Whitehorse Unit No. 2	One pronghorn either sex	Aug. 21 - Aug. 29	75	1,058
469A	Steens Mt*	One buck pronghorn	Aug. 10 - Aug. 18	106	2,481
470A	E Beatys Butte*	One buck pronghorn	Aug. 10 - Aug. 18	86	1,731
470B	W Beatys Butte*	One buck pronghorn	Aug. 10 - Aug. 18	53	1,941
470C	Hart Mt*	One buck pronghorn	Sept. 7 - Sept. 13	41	3,293
471A	Juniper*	One buck pronghorn	Aug. 10 - Aug. 18	84	2,341
472A1	Silvies Unit No. 1	One pronghorn either sex	Aug. 10 - Aug. 18	42	1,032
472A2	Silvies Unit No. 2	One pronghorn either sex	Aug. 21 - Aug. 29	42	618
472B	Riley*	One doe or fawn pronghorn	Aug. 31 - Sept. 15	32	133
473A	N Wagontire*	One buck pronghorn	Aug. 10 - Aug. 18	31	995
473B	S Wagontire*	One buck pronghorn	Aug. 10 - Aug. 18	10	419
474A	Warner Unit No. 1	One buck pronghorn	Aug. 10 - Aug. 18	62	1,686
474B	Warner Unit No. 2	One buck pronghorn	Aug. 21 - Aug. 29	62	1,264
475A	E Interstate*	One pronghorn either sex	Aug. 10 - Aug. 18	26	520
476A	E Ft Rock - Silver Lake*	One pronghorn either sex	Aug. 10 - Aug. 18	44	462

Private lands will limit access for highlighted hunts. Do not apply unless you have access to a place to hunt.

ARCHERY CONTROLLED 400 SERIES HUNTS

HUNT#	HUNT NAME	BAG LIMIT	OPEN SEASON	2019 TAGS	2018 1 st Choice Applicants
435R	Paulina Unit Bow	One buck pronghorn	Aug. 24 - Sept. 1	6	48
436R	Maury Unit Bow	One pronghorn either sex	Aug. 24 - Sept. 1	33	116
464R	Lookout Mt Unit Bow	One pronghorn either sex	Aug. 31 - Sept. 8	11	29
466R	Malheur Rvr Unit Bow	One pronghorn either sex	Aug. 31 - Sept. 8	55	121
467R	Owyhee Unit Bow	One pronghorn either sex	Aug. 24 - Sept. 1	55	135
470R1	Hart Mt Bow*	One buck pronghorn	Aug. 1 - Aug. 9	26	584
470R2	W Beatys Butte Bow*	One pronghorn either sex	Aug. 21 - Aug. 29	38	295
473R	N Wagontire Bow*	One buck pronghorn	Aug. 24 - Sept. 1	6	59
474R	Warner Unit Bow	One pronghorn either sex	Aug. 1 - Aug. 9	49	435
475R1	E Interstate Bow*	One pronghorn either sex	Aug. 31 - Sept. 8	55	49
475R2	Gerber Reservoir Bow*	One pronghorn either sex	Aug. 3 - Aug. 11	165	256
477R	E Slope Bow* Please read note in hunt description before applying for this hunt	One pronghorn either sex	Aug. 24 - Sept. 22	55	7

MUZZLELOADER CONTROLLED 400 SERIES HUNTS

HUNT#	HUNT NAME	BAG LIMIT	OPEN SEASON	2019 TAGS	2018 1 st Choice Applicants
435M	Paulina Unit Muzzleloader	One pronghorn either sex	Aug. 24 - Sept. 1	6	66
470M	E Beatys Butte Muzzleloader*	One buck pronghorn	Aug. 21 - Aug. 29	44	367
473M1	S Wagontire Muzzleloader*	One pronghorn either sex	Aug. 21 - Aug. 29	11	85
473M2	N Wagontire Muzzleloader*	One pronghorn either sex	Aug. 24 - Sept. 1	5	62
475M	Gerber Reservoir Muzzleloader*	One pronghorn either sex	Aug. 31 - Sept. 8	55	291
476M	E Fort Rock-Silver Lake Muzzleloader*	One pronghorn either sex	Aug. 31 - Sept. 8	44	165

YOUTH ONLY CONTROLLED 400 SERIES HUNTS

HUNT#	HUNT NAME	BAG LIMIT	OPEN SEASON	2019 TAGS	2018 1 st Choice Applicants
432T	Swan Lake*	One pronghorn either sex	Aug. 10 - Aug. 18	3	90
453T	Thief Valley*	One buck pronghorn	Aug. 1 - Aug. 31	3	78
470T	Hart Mt*	One buck pronghorn	Aug. 10 - Aug. 18	3	476
475T	Gerber Reservoir*	One pronghorn either sex	Aug. 17 - Aug. 25	31	495

REPORT WILDLIFE VIOLATORS

To report wildlife violators, Call 1-800-452-7888 Or Dial *OSP (*677) or send an email to tip@state.or.us

BIGHORN SHEEP SEASONS

Additional Regulations

- A person may draw only one controlled bighorn sheep ram tag in a lifetime
- No party applications are allowed for bighorn sheep.
- Bighorn sheep taken by hunters must have one horn marked by ODFW personnel.
- All hunters must check out through the local ODFW office in the district where the hunt occurs within 72 hours after completing their hunt.
- Checkout must occur during normal business hours (Mon.-Fri., 8-5) unless prior arrangements have been made. Please call the local ODFW office to make arrangements for checkout.

Hunt Area

Entire Wildlife Management Unit unless indicated with an asterisk(*). See page 103 for controlled hunt boundary descriptions.

Bag Limit

• Bighorn Sheep — One Bighorn Ram

Tag Sale Deadline

The day before the hunt begins.

Private lands will limit access for highlighted hunts. Do not apply unless you have access to a place to hunt.

CONTROLLED CALIFORNIA BIGHORN SHEEP HUNTS

HUNT#	HUNT NAME	OPEN SEASON	2019 RESIDENT TAGS	2019 NONRESIDENT TAGS	2018 RESIDENT APPLICATIONS	2018 NONRESIDENT APPLICATIONS
543A1	E John Day R No. 1*	Oct. 12 - Oct. 20	3		827	N/A
543A2	E John Day R No. 2*	Oct. 28 - Nov. 5	2	1	366	572
543A3	E John Day R No. 3*	Nov. 9 - Nov. 17	3		548	N/A
543A4	W John Day R No. 1*	Oct. 12 - Oct. 20	3		495	N/A
543A5	W John Day R No. 2*	Oct. 28 - Nov. 5	2	1	194	456
543A6	W John Day R No. 3*	Nov. 9 - Nov. 17	3		474	N/A
543B1	E Deschutes R No. 1*	Sept. 7 - Sept. 15	3		387	N/A
543B2	E Deschutes R No. 2*	Oct. 12 - Oct. 20	2		339	N/A
543B3	E Deschutes R No. 3*	Oct. 28 - Nov. 5	2		211	N/A
543C1	W Deschutes R No. 1*	Sept. 7 - Sept. 15	3		397	N/A
543C2	W Deschutes R No. 2*	Oct. 12 - Oct. 20	2		328	N/A
543C3	W Deschutes R No. 3*	Oct. 28 - Nov. 5	3		336	N/A
546A1	Aldrich No. 1*	Aug. 15 - Aug. 31	2		655	N/A
546A2	Aldrich No. 2*	Sept. 1 - Oct. 31	1		222	N/A
546B	McClellan*	Aug. 15 - Oct. 31	2		537	N/A
548	Potamus*	Aug. 10 - Aug. 21	1		494	N/A
551A	Burnt R Canyon*	Sept. 7 - Sept. 22	1		435	N/A
568A1	Sheepshead Mts No. 1*	Aug. 17 - Aug. 30	1		502	N/A
568A2	Sheepshead Mts No. 2*	Sept. 3 - Sept. 16	2		194	N/A
568B1	E Whitehorse No. 1*	Aug. 17 - Aug. 30	3		568	N/A
568B2	E Whitehorse No. 2*	Sept. 3 - Sept. 16	2		410	N/A
569A1	Steens Mt No. 1*	Aug. 17 - Aug. 30	2		1,203	N/A
569A2	Steens Mt No. 2*	Sept. 3 - Sept. 16	3		782	N/A
569B	N Catlow Rim*	Sept. 3 - Sept. 16	1		277	N/A
570A	Hart Mt Refuge*	Sept. 3 - Sept. 16	2	1	1,476	360
570B1	E Beatys Butte/ Alvord Peaks No. 1*	Aug. 17 - Aug. 30	2		885	N/A
570B2	E Beatys Butte/ Alvord Peaks No. 2*	Sept. 3 - Sept. 16	1	1	238	375
570C	Coleman - E Guano*	Aug. 17 - Aug. 30	2		350	N/A
574	Warner Unit	Aug. 17 - Aug. 30	3		1,092	N/A
575A1	S Central No. 1*	Aug. 17 - Aug. 30	2	1	682	407
575A2	S Central No. 2*	Sept. 3 - Sept. 16	3		528	N/A

Private lands will limit access for highlighted hunts. Do not apply unless you have access to a place to hunt.

CONTROLLED ROCKY MT BIGHORN SHEEP HUNTS

HUNT#	HUNT NAME	OPEN SEASON	2019 RESIDENT TAGS	2019 NONRESIDENT TAGS	2018 RESIDENT Applications	2018 NONRESIDENT APPLICATIONS
<mark>556</mark>	Wenaha	Oct. 10 - Oct. 22	1		<mark>NEW</mark>	N/A
559A1	N Snake Rvr*	Sept. 7 - Sept. 22	1		1,116	N/A
559A2	Sluice Creek*	Sept. 7 - Sept. 22	1		NEW	N/A
560A	Hurricane Divide*	Sept. 7 - Sept. 22	2		818	N/A
560B	Bear Creek*	Sept. 7 - Sept. 22	2		307	N/A
564A1	Lookout Mt No. 1	Aug. 24 - Sept. 4	1		880	N/A
564A2	Lookout Mt No. 2	Sept. 7 - Sept. 22	1	1	295	788



ROCKY MOUNTAIN GOAT SEASONS

Additional Regulations

- No party applications are allowed for Rocky Mt goat.
- A person may draw only one controlled Rocky Mt goat tag in a lifetime.
- Orientation class with district biologist is required.
- Rocky Mt goats taken by hunters must be marked by ODFW personnel prior to hunters leaving the hunt area.
- All hunters must check out through the local ODFW office in the district where the hunt occurs within 72 hours after completing their hunt unless other arrangements have been made.
- Checkout must occur during normal business hours (Mon. Fri., 8-5) unless prior arrangements have been made.

Hunt Area

Entire Wildlife Management Unit unless indicated with an asterisk(*). See page 104 for controlled hunt boundary descriptions.

Bag Limit

One Rocky Mt goat.

Tag Sale Deadline

The day before the hunt begins.

CONTROLLED ROCKY MT GOAT HUNTS

HUNT#	HUNT NAME	OPEN SEASON	2019 RESIDENT TAGS	2019 NONRESIDENT TAGS	2018 RESIDENT Applications	2018 NONRESIDENT Applications
946A	Strawberry Mt*	Sept. 1 - Oct. 31	1		1,581	N/A
951A1	Elkhorn No. 1*	Sept. 7 - Sept. 15	3		2,603	N/A
951A2	Elkhorn No. 2*	Sept. 16 - Sept. 24	1	1	457	834
951A3	Elkhorn No. 3*	Oct. 12 - Oct. 20	3		1,513	N/A
956A	N Wenaha*	Sept. 7 - Sept. 22	1		485	N/A
959A1	Hat Point No. 1*	Sept. 7 - Sept. 22	1	1	584	653
959A2	Hat Point No. 2*	Oct. 12 - Oct. 22	2		634	N/A
959B1	S Snake Rvr No. 1*	Sept. 7 - Sept. 22	2		665	N/A
959B2	S Snake Rvr No. 2*	Oct. 12 - Oct. 22	1		417	N/A
960A1	E Hurricane Cr*	Sept. 7 - Sept. 22	1		507	N/A
960A2	W Hurricane Cr*	Sept. 7 - Sept. 22	1		353	N/A
960B1	Goat Mt No. 1*	Sept. 7 - Sept. 22	2		473	N/A
960B2	Goat Mt No. 2*	Oct. 12 - Oct. 22	2		818	N/A
961A	Cusick Mt*	Sept. 7 - Sept. 22	1		172	N/A

ATTENTION ALL 2019 BIGHORN SHEEP & ROCKY MT GOAT TAG HOLDERS



Workshop & Orientation

July 20, 2019

Fort Dalles Readiness Center, 402 E. Scenic Dr, The Dalles, OR 97058

OregonFNAWS.org

Don South 503-647-5954 | Walter Chuck 541-270-4919



REPORT WILDLIFE AND HABITAT VIOLATIONS

Turn in Poachers Program-

Sponsored by:

Oregon Hunters Association. In Cooperation with Oregon State Police and Oregon Department of Fish and Wildlife

TIPs Can Remain Anonymous Call 1-800-452-7888 Or Dial *OSP (*677)



BEAR SEASONS

General Bear Regulations

Within a calendar year, and during authorized seasons, a hunter may harvest:

- One bear with a general fall black bear tag
- One bear with a SW Additional fall black bear tag
- One bear with a controlled spring black bear tag

It is unlawful to:

- Take cubs less than one year old or sows with cubs less than one year old.
- Use bait to attract black bear and using dogs to locate and tree black bear is prohibited.
- Hunt with a centerfire rifle without a valid (used or unused) deer or elk tag during certain time periods and areas; see page 16.

Mandatory Check for All Harvested Bears

The skull of any bear taken must be presented to an ODFW office or designated collection site within 10 days of the kill to be checked

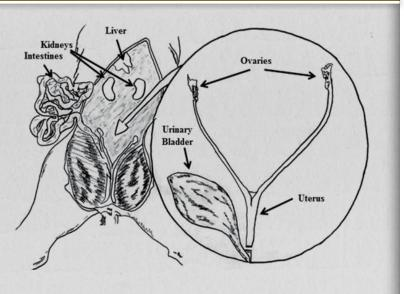
and marked; the hunter is responsible to have it presented.

- Skull must be unfrozen when presented for check-in and please prop open mouth so tooth can be accessed. Inserting a stick or dowel between the molars prior to freezing/drying out will help keep jaw open.
- Check-in at ODFW offices must occur by appointment during normal business hours (Mon. - Fri., 8-5). Please call ahead to make arrangements to have the bear checked.
- Hunters are required to check-in the skull only.
- Hunters are requested but not required to submit the reproductive tract of any female bear harvested, see diagram below.
- At check-in, hunters must provide:
 - » Date and location including Wildlife Management Unit of harvest.
 - » Complete hunter information including the issued date and time of a paper tag or the confirmation number of an electronic tag; or a completed "Wildlife Transfer Record Form" is an alternative for providing the needed information.
- Hunters must still complete mandatory reporting via the internet.



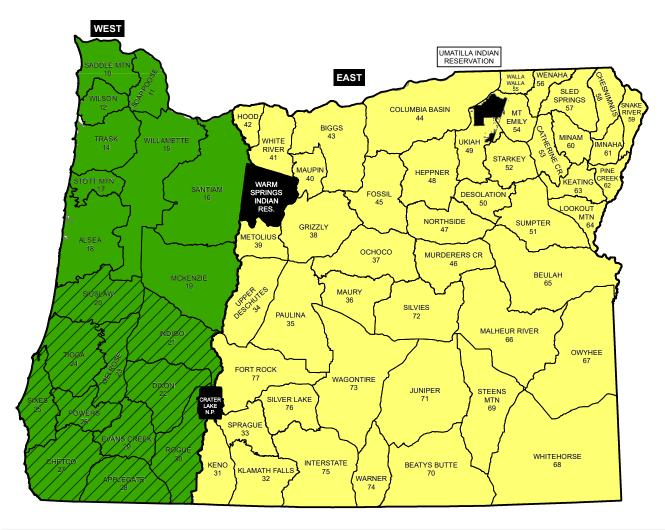
COLLECTING THE REPRODUCTIVE TRACT FROM A FEMALE BLACK BEAR OR COUGAR

- Label a plastic bag with: issued date and time of a paper tag or the confirmation number of an electronic tag, Date of Kill, Unit Number and Name, County, and Your Name and Address.
 Ziplock type kitchen or freezer bags work very well for this purpose.
- 2. Locate the "Y" shaped reproductive tract beneath and slightly ahead of the pelvis or hip bones. It usually is necessary to move some of the intestines and other organs aside to locate the entire tract, including both ovaries and the uterus.
- Cut the uterus immediately forward of the bladder.
 Use caution when handling the bladder and cutting
 the reproductive tract from the body cavity to
 insure the meat is not contaminated with urine
 from the bladder.
- 4. Place the entire reproductive tract in the labeled plastic bag and seal.
- 5. Preserve specimens by freezing as soon as possible and submit to any ODFW district office or check station.



BLACK BEAR SEASONS

General Black Bear Seasons



	GENERAL BLACK BEAR SEASONS									
OPEN SEASON	TAG REQUIRED	BAG LIMIT	OPEN AREA (SEE PAGES 83-86 FOR REFUGE AND AREA REGULATIONS.)							
Aug. 1 - Dec. 31	General Fall Bear	One black bear, unlawful to take cubs less than one year old or sows with cubs less than one year old.	WMUs 10-30							
Aug. 1 - Dec. 31	SW Additional Bear	One black bear, unlawful to take cubs less than one year old or sows with cubs less than one year old.	WMUs 20-30							
Aug. 1 - Nov. 30	General Fall Bear	One black bear, unlawful to take cubs less than one year old or sows with cubs less than one year old.	WMUs 31-77							
	No Hunting Seasons									

Additional Regulations

It is unlawful to hunt with a centerfire rifle without a valid (used or unused) deer or elk tag for certain time periods and areas; see page 16.

Hunt Area

Entire Wildlife Management Unit unless indicated with an asterisk(*). See page 104 for controlled hunt boundary descriptions.

Bag Limit

One black bear, except that it is unlawful to take cubs less than one year old or sows with cubs less than one year old.

Tag Sale Deadline

Day before the season begins.

Private lands will limit access for highlighted hunts. Do not apply unless you have access to a place to hunt.

CONTROLLED 700 SERIES SPRING HUNTS

HUNT#	HUNT NAME	OPEN SEASON	2019 TAGS	2018 1 st Choice Applicants
710A	Saddle Mt - Scappoose*	Apr.1- May 31	165	137
712A	Wilson-Trask*	Apr.1- May 31	440	466
716A	N Cascades*	Apr. 1 - May 31	385	393
717A	Alsea-Stott Mt*	Apr. 1 - May 31	214	450
<mark>722A</mark>	SW Oregon*	<mark>Apr. 1 - May 31</mark>	<mark>4,400</mark>	<mark>NEW</mark>
731A	South Central*	Apr. 15 - May 31	303	221
741	White River Unit	Apr. 1 - May 31	165	241
742	Hood Unit	Apr. 1- May 31	165	64
746A	S Blue Mts*	Apr. 15 - May 31	770	866
752A	Starkey-Ukiah*	Apr. 15 - May 31	<mark>275</mark>	<mark>NEW</mark>
754A	Mt Emily-Walla Walla*	<mark>Apr. 1 - May 31</mark>	<mark>212</mark>	<mark>NEW</mark>
756	Wenaha Unit	Apr. 15 - May 31	248	512
757A	Sled Springs - Chesnimnus*	Apr. 15 - May 31	275	884
759A	Snake Rvr Unit	Apr. 15 - May 31	440	761
760A	Minam-Imnaha*	Apr. 15 - May 31	248	500
762A	Pine Cr - Keating - Catherine Cr*	Apr. 15 - May 31	440	793
764	Lookout Mt Unit	Apr. 15 - May 31	43	85

YOUTH ONLY CONTROLLED 700 SERIES HUNTS

HUNT#	HUNT NAME	OPEN SEASON	2019 TAGS	2018 1 st Choice Applicants
756T	Wenaha Unit	Apr. 15 - May 31	55	62
757T	Sled Springs-Chesnimnus*	Apr. 15 - May 31	88	112
760T	Minam-Imnaha*	Apr. 15 - May 31	55	43

DON'T FORGET TO REPORT

Every hunter who purchased a deer, elk, cougar, bear, pronghorn antelope or turkey tag needs to report. Complete a survey for every tag you purchased — even if you didn't hunt or weren't successful. Visit **myodfw.com/articles/report-your-hunt**

COUGAR SEASONS

General Cougar Regulations

Statewide Season: Jan. 1 - Dec. 31

Mortality Quotas: Cougar Quota Zones will be closed to cougar hunting if the zone quota has been reached. However, quotas are typically not met. See table below for zones and quotas. Quota information is updated regularly at: myodfw.com/big-game-hunting/ species/cougar

Additional Tag: An "additional" cougar tag may be purchased throughout the season; however, hunters must purchase the general season tag prior to the tag sale deadline to be eligible for the additional tag.

Bag Limit: One cougar per tag, except it is unlawful to take spotted kittens or females with spotted kittens.

Mandatory Check for All Cougar

- · Any cougar taken must be presented to an ODFW office within 10 days of the kill to be checked and marked; the person who took the animal is responsible to have it presented.
- Check-in must occur by appointment during normal business hours (Mon. - Fri., 8-5). Please call ahead to make arrangements to have the cougar checked.
- Hunters are required to check the unfrozen hide with skull and proof of sex attached
- To make check-in easier, ODFW biologist request hunters use a stick to hold the mouth open so teeth are easier to access
- Hunters are required to submit the reproductive tract of any female cougar taken (see page 59)
- At check-in, hunters must provide
- Date, and location including Wildlife Management Unit of harvest.

- » Complete hunter information including the issued date and time of a paper tag or the confirmation number of an electronic tag; a completed "Wildlife Transfer Record Form" is an alternative for providing the needed information.
- Hunters must still complete mandatory reporting via the internet.

	COUGAR QUOTA ZONES			
HUNT ZONE*	NAME	QUOTA	MANAGEMENT UNITS	
A	Coast/North Cascade	180	10, 11, 12, 14, 15, 16, 17, 18, 20, 24, 25, 26 27, 39, 41, 42	
В	Southwest Cascades	200	19, 21, 22, 23, 28, 29, 30, 31	
С	Southeast Cascades	80	32, 33, 34, 35, 75, 76, 77	
D	Columbia Basin	100	38, 40, 43, 44, 45	
E	Blue Mountains	270	37, 46, 47, 48, 49, 50, 51, 52, 53, 54, 55, 56, 57, 58, 59, 60, 61, 62, 63, 64	
F	Southeast Oregon	140	36, 65, 66, 67, 68, 69, 70, 71, 72, 73, 74	
	STATEWIDE TOTAL QUOTA:	970		

Hunter Ethics



As a hunter, you are responsible to adopt and follow a personal code of ethics that reflects your values

and your respect for wildlife, hunting and pass on the sport of hunting to those who come after you. Remember the following points to help ensure the future of Oregon's hunting heritage.

Respect Landowners

- Ask for permission to hunt well before you plan on hunting.
- · Leave all gates the way you find them.
- Follow all landowner restrictions.
- Offer to share part of your harvest with the landowner.

Respect the Resource

- Leave the land better than you found it.
- · Adhere to fair chase rules.
- · Know your capabilities and limitations as a marksman.
- Harvest no more than you will use, and take care of what you take.
- · Abide by game laws and regulations.

Report hunting violations to the Oregon State Police at 1-800-452-7888 or dial *OSP (*677).

Respect Others

- Follow safe firearm handling practices and insist your hunting partners do the same.
- Know what is beyond your target. Shot pellets can be fatal to both people and dogs.
- · Don't interfere with another person's hunt.
- If mentoring a youth hunter, be sure to pass on safe, responsible and ethical knowledge and skills.
- Wear hunter orange when hunting. Be Safe - Be Seen.

SMALL GAME HUNTING

Small game species provide a variety of hunting opportunities throughout the state and are an excellent way to introduce new hunters to hunting. Only the appropriate hunting license is necessary to hunt small game (no tags or permits). There are three major categories of small game in Oregon, Western Gray Squirrel, unprotected mammals, and furbearers.

Western Gray Squirrel

The **Western Gray Squirrel** is a "Game Mammal". A hunting license is required to hunt Western Gray Squirrels. Western Gray Squirrels can only be hunted during the seasons listed below.

White River - Hood

Open Season: Sept. 7 - Oct. 13 Bag Limit: 3 squirrels daily. Possession Limit: 6 in possession. Open Area: White Rvr and Hood units.

Western Oregon

Open Season: Aug. 24 - Nov. 6
Bag Limit: 5 squirrels daily.
Possession Limit: 15 in possession.
Open Area: All units west of the eastern
boundary of the Santiam, McKenzie, Indigo,
Sprague and Interstate units. Exception: No
bag limit or closed season in that part of the
Rogue Unit south of Rogue Rvr and S Fork
Rogue Rvr and north of Hwy 140.

Unprotected Mammals

Unprotected mammals are not covered under the game mammal, furbearer, or sensitive species rules. For unprotected mammals, there are no closed seasons or bag limits. However, a hunting license is required and all general hunting regulations still apply. Commonly hunted unprotected mammals include coyote, cottontail rabbits, black-tailed jackrabbit, opossum, nutria, California ground squirrel, and Belding's ground squirrels.

- Coyote: Both mouth blown and electronic call are legal. Note, if calling coyotes and interested in taking a bobcat, fox, bear, or cougar, if they come to the call, it is necessary to have the appropriate licenses and tags. Bear and cougar require tags, Fox and bobcat require a Hunting License for Furbearers; bobcat also require a Bobcat Record Card. (See Furbearers information on this page.)
- · Ground Squirrel Hunting:
 - » In eastern Oregon, the medium sized Belding's ground squirrels (often

referred to as "sage-rats") are typically hunted from February – July, then they return to their burrows, where they spend the next six to eight months. Most "sage-rat" hunting is in pastures and alfalfa fields so getting permission from the landowner is necessary.

- » California ground squirrels ("grey diggers") can be found in western and central Oregon; they are one of the larger ground squirrels. While they can climb, if startled they head for their burrow, which is another way to distinguish California ground squirrels from tree squirrels species that are protected and usually climb a tree to escape. For more information on Oregon's squirrels, check http://www.dfw.state.or.us/species/mammals/squirrels.asp#Top.
- Rabbits and Hares are found throughout Oregon.
 - » Mountain cottontails are found throughout eastern Oregon, primarily in areas with rock outcrops or rimrock where they use the small gaps between rocks to escape.
 - » Black-tailed jackrabbits are primarily hunted in eastern Oregon in the most open, driest "desert" habitats. Blacktailed jackrabbits can also be hunted in the dry habitat around the outside of alfalfa fields where they forage during the night.
 - » Snowshoe Hares inhabit the mountain ranges of Oregon. Some snowshoe hares, particularly in the Coastal Range, may not turn white in the winter. Few people hunt for snowshoes in Oregon, they tend to live at high elevations where access is difficult in the winter. In western Oregon, like the brush rabbit (a small species of cottontail that is rarely hunted), snowshoes take advantage of dense cover to escape. More information on Oregon's rabbits and hares can be found online at myodfw.com/wildlife-viewing/species/pikas-rabbits-and-hares.

Furbearers

"Furbearers" include beaver, bobcat, marten, mink, muskrat, otter, raccoon, red fox and gray fox. To hunt furbearers a Furtaker's License or a Hunting License for Furbearers is required. For seasons, bag limits and more information please refer to the current "Oregon Furbearer Trapping and Hunting Regulations", available at any ODFW office, online at http://www.dfw.state.or.us/resources/hunting/small_game/, or by contacting Oregon Department of Fish and Wildlife, Trapper Education, 4034 Fairview Industrial Dr. SE, Salem, OR 97302; 503-947-6000.

Feral Pigs

Feral Swine, more commonly known as Wild Pigs, are an invasive, non-native species in Oregon that destroy important habitat. Luckily there are very few feral swine in the state and they are located almost entirely on private land.

It is legal to hunt feral swine year round on public land. There are no bag limits and hunters must have a valid hunting license. On private land, feral swine are defined as "predatory animals". Hunting feral swine on private land does not require a hunting license, but you must have landowner permission to act as their agent.

See The Oregon Department of Agriculture Oregon, Administrative Rule 603-010-0055 for the criteria to determine if a pig is considered to be a "feral swine" and legal to harvest.



PREMIUM HUNTS

Ever wish that your deer, elk or antelope season lasted months instead of days or weeks? Or that you could hunt during the rut? Premium Hunts offer you the opportunity for just that! These hunts give any hunter a chance to draw an additional tag available in nearly every unit with existing deer, elk, or pronghorn hunts. With a Premium Hunts tag, you have months-long deer, elk and pronghorn seasons and an either sex, no antler restriction bag limit. There are no preference points associated with these hunts, so every hunter will have the same chance every year in the random draw. The hunts are not once-in-a-lifetime, so can be applied for and drawn again.

Application Deadline Date: May 15. No party applications. Premium hunts are in addition to controlled and general season tags.

Applications: Hunters may submit one hunt application per premium hunt series, and include up to five hunt choices per application. Standard application fee applies. Preference points, landowner preference tags and guide and outfitter tags are not available for these hunts. Residents and non-residents may apply and have equal opportunity to draw.

Tag Sale Deadline: The day before the hunt begins. Standard tag fees apply.

Bag Limit: One animal. Premium Hunt deer tags are good for any species of deer for which there is a hunt in that unit.

Hunt Area: Entire Wildlife Management Unit unless indicated with an asterisk(*) or as restricted on pages 79-86. See page 104 for controlled hunt boundary descriptions.

Private lands will limit access for highlighted hunts. Do not apply unless you have access to a place to hunt.

DEER HUNTS

BAG LIMIT: ONE DEER SEASON: AUG. 1 - NOV. 30

HUNT#	HUNT NAME	2019 TAGS	2018 1 st Choice Applicants
L10	Saddle Mt	1	306
L11	Scappoose	1	201
L12	Wilson	1	256
L14	Trask	1	336
L15	Willamette	1	187
L16	Santiam	1	360
L17	Stott Mt	1	157
L18	Alsea	1	215
L19	McKenzie	1	275
L20	Siuslaw	1	223
L21	Indigo	1	222
L22	Dixon	1	174
L23	Melrose	1	142
L24	Tioga	1	205
L25	Sixes	1	101
L26	Powers	1	171
L27	Chetco	1	120
L28	Applegate	1	368
L29	Evans Cr	1	257
L30	Rogue	1	319
L31	Keno	1	246
L32	Klamath Falls	1	358
L33	Sprague	1	177
L34	Upper Deschutes	1	462
L35	Paulina	1	670
L36	Maury	1	349
L37	Ochoco	1	488
L38	Grizzly	1	457
L39	Metolius	1	1,183
L40	Maupin	1	150
L41	White River	1	775
L42	Hood	1	203
L43	Biggs	1	242
L44	Columbia Basin	1	213

HUNT#	HUNT NAME	2019 TAGS	2018 1 st Choice Applicants
L45	Fossil	1	278
L46	Murderers Cr	1	541
L47	Northside	1	393
L48	Heppner	1	468
L49	Ukiah	1	267
L50	Desolation	1	281
L51	Sumpter	1	311
L52	Starkey	1	291
L53	Catherine Cr	1	254
L54	Mt Emily	1	567
L55	Walla Walla	1	211
L56	Wenaha	1	252
L57	Sled Springs	1	293
L58	Chesnimnus	1	255
L59	Snake River	1	288
L60	Minam	1	226
L61	Imnaha	1	243
L62	Pine Creek	1	281
L63	Keating	1	375
L64	Lookout Mt	1	418
L65	Beulah	1	532
L66	Malheur River	1	386
L67	Owyhee	1	413
L68	Whitehorse	1	550
L69	Steens Mt	1	718
L70	Beatys Butte	1	292
L71	Juniper	1	378
L72	Silvies	1	678
L73	Wagontire	1	324
L74	Warner	1	661
L75	Interstate	1	930
L76	Silver Lake	1	396
L77	Fort Rock	1	504

ELK HUNTS

BAG LIMIT: ONE ELK SEASON: AUG. 1 - NOV. 30

JLAJON. AUU. 1 - NOV. JU			
HUNT#	HUNT NAME	2019 TAGS	2018 1 st Choice Applicants
M10	Saddle Mt	1	738
M11	Scappoose	1	290
M12	Wilson	1	451
M14	Trask	1	567
M15	Willamette	1	130
M16	Santiam	1	313
M17	Stott Mt	1	243
M18	Alsea	1	379
M19	McKenzie	1	246
M20	Siuslaw	1	209
M21	Indigo	1	253
M22	Dixon	1	139
M23	Melrose	1	177
M24	Tioga	1	577
M25	Sixes	1	280
M26	Powers	1	458
M27	Chetco	1	184
M28	Applegate	1	165
M29	Evans Cr	1	133
M30	Rogue	1	244
M31	Keno	1	228
M32	Klamath Falls	1	87
M33	Sprague	1	96
M34	Upper Deschutes	1	251
M35	Paulina	1	198
M36	Maury	1	215
M37	Ochoco	1	905
M38	Grizzly	1	401
M39	Metolius	1	254
M40	Maupin	1	92
M41	White River	1	240
M42	Hood	1	165

HUNT#	HUNT NAME	2019 TAGS	2018 1 st Choice Applicants
M43	Biggs	1	110
M44	Columbia Basin	1	114
M45	Fossil	1	249
M46	Murderers Cr	1	660
M47	Northside	1	523
M48	Heppner	1	692
M49	Ukiah	1	555
M50	Desolation	1	523
M51	Sumpter	1	334
M52	Starkey	1	618
M53	Catherine Cr	1	337
M54	Mt Emily	1	1,779
M55	Walla Walla	1	1,118
M56	Wenaha	1	1,907
M57	Sled Springs	1	850
M58	Chesnimnus	1	600
M59	Snake River	1	540
M60	Minam	1	328
M61	Imnaha	1	415
M62	Pine Creek	1	348
M63	Keating	1	318
M64	Lookout Mt	1	240
M65	Beulah	1	411
M66	Malheur River	1	390
M67	Owyhee/Whitehorse	1	178
M69	Steens Mt/B Butte	1	178
M71	Juniper/Wagontire	1	157
M72	Silvies	1	504
M74	Warner	1	130
M75	Interstate	1	154
M76	Silver Lake	1	231
M77	Fort Rock	1	205

NASP - National Archery in the Schools Program

An in-school archery program for students in grades 4-12.

S3DA - Scholastic 3D Archery

A next-step, community-based archery program for students in grades 3-12.

Contact ODFW's
Archery Education Program to
learn more! | dfw.state.or.us/
education/hunter/archery/



PREMIUM HUNTS

PRONGHORN ANTELOPE HUNTS

BAG LIMIT: ONE PRONGHORN SEASON: AUG. 1 - NOV. 30

HUNT#	HUNT NAME	2019 TAGS	2018 1 st Choice Applicants
N32	Klamath Falls	1	197
N33	Sprague	1	102
N35	Paulina	1	322
N36	Maury	1	294
N37	Ochoco	1	594
N38	Grizzly	1	251
N40	Maupin/W Biggs*	1	88
N44	Col. Basin/E Biggs*	1	108
N45	Fossil/Heppner	1	143
N46	Murderers Cr	1	222
N47	Northside	1	111
N51	Sumpter	1	133
N63	Keating	1	199
N64	Lookout Mt	1	197

HUNT#	HUNT NAME	2019 TAGS	2018 1 st Choice Applicants
N65	Beulah	1	389
N66	Malheur River	1	513
N67	Owyhee	1	536
N68	Whitehorse	1	824
N69	Steens Mt	1	953
N70A	E Beatys Butte*	1	755
N70B	W Beatys Butte*	1	1,277
N71	Juniper*	1	929
N72	Silvies	1	552
N73	Wagontire	1	700
N74	Warner	1	1,225
N75	Interstate	1	347
N77	Fort Rock/Silver Lake	1	293



REPORT WOLF SIGHTINGS

Gray wolves are protected by law throughout Oregon; there is no hunting season. It is unlawful to shoot wolves except in defense of human life or for livestock producers in certain situations. Visit www.odfw.com/wolves to report wolf sightings.

Coyotes:

- Weight: 15-35 pounds
- Shoulder Height: 1 1/2 Feet
- Snout/Muzzle: Long and Pointed
- Ears: Long and Pointed

Taller, pointed ears; narrow pointed face and muzzle.



Adult Coyotes are up to 4 feet long.

Adult Coyote track about 21/2 inches long inches




Wolves:

- Weight: 70-110 pounds
- Shoulder Height: 2 1/2 Feet
- Snout/Muzzle: Large and Blocky
- Ears: Short and Rounded

Shorter, rounder ears; broad, blocky face and muzzle.

Adult Wolves are up to 6 feet long.

Adult Wolf track 4-5 inches long.



31/2-41/2 inches wide

BIG GAME AUCTION HUNTS

2019 AUCTION EVENTS SCHEDULE

2019 AUCTION TAG	ORGANIZATION/CONTACT	DATE & LOCATION
Bighorn Sheep	Wild Sheep Foundation Don Whittaker (503) 947-6325	February 7-9, 2019 Peppermill Resort, Reno, NV
		February 16, 2019, 9:00 P.M. MDT Salt Palace Convention, Salt Lake City, UT
Statewide Elk	Rocky Mountain Elk Foundation, Corvallis Chapter Daniel Beraldo (541) 790-9255	February 16, 2019, 7:30 P.M. PST Boys & Girls Club, Albany, OR
Statewide Elk	Oregon Hunters Association, Redmond Chapter Bryan Cook (971) 270-7035	February 23, 2019, 8:00 P.M. Deschutes Co Fairgrounds, Redmond, OR
Statewide Deer Oregon Bow Hunters		March 2, 2019, 6:30 P.M. PST Deschutes County Fairgrounds, Redmond, OR
Statewide Deer	Safari Club International, Lewis & Clark Chapter James McWhorter (360) 607-1021	March 9, 2019, 8:00 P.M. PST Embassy Suites Convention, Portland, OR
Statewide Elk	Oregon Hunters Association, Yamhill Co Chapter Bryan Cook (971) 270-7035	March 16, 2019, 8:00 P.M. PST Evergreen Aviation & Space Center, McMinnville, OR
Pronghorn Antelope Mule Deer Foundation, Northern Oregon Chapter Ken Hand (541) 281-2224		March 30, 2019, 8:00 P.M. PST Monarch Hotel, Clackamas, OR
Statewide Deer	National Wild Turkey Federation, Central Oregon Jason Preston (541) 693-4597	April 6, 2019, 8:00 P.M. PST Bend Elks Lodge, Bend, OR
Statewide Deer/Elk Combination	Rocky Mountain Elk Foundation, John Day Chapter Daniel Beraldo (541) 790-9255	April 20, 2019, 7:30 P.M. PST Grant Co Fairgrounds, John Day, OR
Rocky Mountain Goat	Foundation for North American Wild Sheep Tom Peterson (503) 816-8124	May 4, 2019, 7:30 P.M. PST Hood River Inn, Hood River, OR
Statewide Elk	Oregon Hunters Association, Oregon Chapter Bryan Cook (971) 270-7035	May 18, 2019, 8:45 P.M. PST Chinook Winds Casino, Lincoln City, OR

Phone bidders should contact the sponsoring organization to register at least 48 hours prior to the scheduled event.

All funds raised by Big Game Auction and Raffle tags directly fund big game management, big game research, and habitat and hunter access projects. All auction and raffle tags are in addition to controlled and general season tags. Any weapon legal for that species may be used.



OREGON BIG GAME AUCTION AND RAFFLE HUNTS REGULATIONS

AUCTION/RAFFLE HUNT	HUNT DATES	HUNT AREA
Deer and Elk	Aug 1 - Nov 30	Statewide or within regional hunt boundaries shown on page 68, except for specific area closures listed on pages 83-86.
Pronghorn Antelope Aug 1 - Nov 30		Anywhere there is an authorized pronghorn antelope season and tags in 2019
Rocky Mountain Goat	Aug 1 - Nov 30	Anywhere there is an authorized Rocky Mountain goat season and tags in 2019 Note: Previous holders of any Oregon Rocky Mountain goat tag are eligible.
Bighorn Sheep	Aug 1 - Nov 30	Anywhere there is an authorized bighorn sheep season and tags in 2019 Note: Previous holders of any Oregon bighorn sheep tag are eligible.

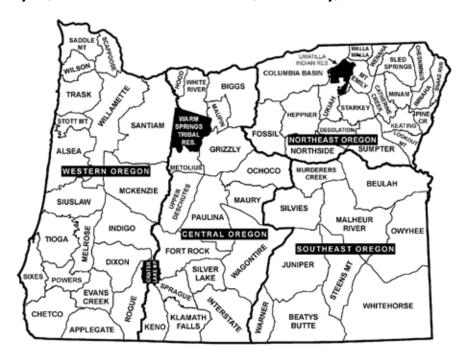
2019 BIG GAME RAFFLE HUNTS

One lucky winner and two alternates will be selected for each hunt at the Annual Oregon Hunters Association Convention May 18, 2019 at Chinook Winds Casino, Lincoln City, OR.

Raffle Hunts Available In 2019

(selected in the order listed below)

- Governor's Statewide Deer & Elk Combination
- 2. Statewide Deer
- 3. Southeast Oregon Deer
- 4. Central Oregon Deer
- 5. Northeast Oregon Deer
- 6. Statewide Elk
- 7. Northeast Oregon Elk
- 8. Central/Southeast Elk
- 9. Western Oregon Elk
- 10. Rocky Mt Goat
- 11. Pronghorn Antelope
- 12. Bighorn Sheep



New in 2019!! The Big Game Raffle Selection will be computerized!!

Raffle Rules:

- Residents and nonresidents may purchase raffle entries.
- There is no limit on the number of entries that may be purchased by any one individual.
- All entries must include an ODFW ID#, name, address, and telephone number.
- Entries cannot be transferred. To purchase entries for another person entries must be purchased under that person's ODFW account.
- All raffle entry sales are non- refundable.
- No mail or fax orders will be accepted.
- One winner and two alternates will be selected for each raffle hunt.
- If an individual is selected as the winner of more than one hunt for the same species, the department will issue that person the first raffle tag selected for that species.
- Individuals who purchase a deer or elk auction tag are not eligible to win a deer or elk raffle tag (and vice versa) for same species.
- Each Raffle Hunt tag will be issued to the name on the winning entry and cannot be transferred.
- All raffle hunt tags are in addition to controlled and general season tags.
- A summary of raffle entry sales by hunt choice can be found at: myodfw.com/ articles/big-game-raffle-and-auction-hunts.

How to Purchase Raffle Entries:

- Raffle entries can be purchased online at: www.odfw.com/articles/ways-buy-license or from any license agent December 1, 2018 – April 30, 2019. Entries may also be purchased between 4:30 – 7:00 pm at the OHA Convention.
- Each entry will receive a unique entry number.
- Each entry will be assigned the ODFW ID#, name, address, and telephone number provided during the purchase.
- The customers receipt will list the Raffle Hunt(s), number of entries, and total cost of the purchase. The random entry numbers will be available online as part of the customers ODFW account.
- All deer and elk entries must have a hunt selection.
- All entries within a package for deer and elk hunts must have the same hunt selection.
 To make multiple hunt choices for deer or elk requires purchasing multiple packages and choosing the hunt for each package.

The Raffle Drawing:

- Selection of winners and alternates will begin at 7:15 pm and will progress in the hunt order described above.
- The winning entrant for each hunt will be selected, followed by the first and second alternates.
- The winner and both alternates for a hunt will be selected prior to drawing the next hunt.
- All entries for a hunt will be sorted electronically by entry numbers.
- The winning entry number will be generated one digit at a time by drawing a number from a random mixing machine.
- Digits will be populated one digit at a time from right to left.

MARKETPLACE

GAME PROCESSING



COMPLETE WILD GAME PROCESSING INCLUDING SMOKED PRODUCTS!

253 West Hermiston Ave, Hermiston, OR

541-567-2011 • eoms@yahoo.com easternoregonmobileslaughter.com



GUNS



Check Out Our...


- Weekly Specials
- ✓ Product Spotlight
- Daily Arrivals

galleryofguns.com

HUNTING PRODUCTS



LAND MANAGEMENT



OUT OF STATE GUIDES



TAXIDERMY/TANNING



CHARITY



Make Hunting & Fishing Dreams Come True! Hunt of a Lifetime is a nonprofit organization that grants hunting and fishing dreams to children, age 21 and under, who have been diagnosed with life threatening illnesses. If you are interested in helping a child live their dream, please contact us for more information.

Toll Free 866.345.4455 HuntofaLifetime.org

MAP AVAILABILITY

There are many online resources available for hunters to determine public vs. private land, wildlife management unit and controlled hunt boundaries, travel management areas, ODFW wildlife areas and see satellite images of your hunting areas.

Visit www.dfw.state.or.us/maps for weblinks to:

- Wildlife Management Unit Boundary Maps
- Select Controlled Hunt Boundary Maps
- ODFW Wildlife

Area Maps
• Access and Habitat Hunting Area

• Travel Management Maps

ODFW produces a statewide wildlife management unit boundary map. This map can be ordered online or is available for sale at ODFW Salem and Region offices. These boundaries can also be viewed at oregonhuntingmap.com

Hunters who successfully draw a controlled hunt for which a map is provided, will be mailed a map prior to the hunt. These hunts are indicated by "[MAP]" in the hunt description; they are also available online.

Access & Habitat and Travel Management Area maps can be downloaded for free as GEOpdf files online. A special App is needed. Avenza is an example of a free App for your smartphone, tablet or computer to follow your location, identify boundaries, and save waypoints while hunting. Many new technologies, such as on Xmaps, are available to hunters via private businesses that produce public land maps and private landowner name/boundary maps for your GPS, smartphone, or computer.

Additional resources for paper maps are available at:

- U.S. Bureau of Land Management Land Maps 503-986-3154 https://www.blm.gov/services/mobile-gis
- U.S. Forest Service Available at their offices or https://www. fs.fed.us/visit/maps

- Oregon Department of Forestry Protection District Maps (available hard copy or GEOpdf; many show Wildlife Management Unit Boundaries)
 503-945-7200 http://www.oregon.gov/ODF/Pages/index.
- Harney County produces printed maps of ODFW Management Units in Central and Southeast Oregon. They can be purchased online at: https://www.co.harney.or.us/

index.php/oregon-hunt-maps

 A number of private companies produce maps for specific wildlife management units. These are available at many sporting goods stores.

Find Great Hunting in Oregon Oregonhuntingmap.com

ODFW has a new hunting map to help you find your next spot. With new features you can:

- ✓ Search by species
- ✓ Search by location
- Show landownership
- ✓ Show property boundaries
- ✓ Find Lat/Long coordinates
- ✓ Show wildlife management units
- ✓ And more!

Because the map is based on Google Maps, you'll be able to scout areas for habital and terrain. Before heading out to the field, check out Oregonhuntingmap.com

aspx

OREGON DEPARTMENT OF FISH AND WILDLIFE





HUNTERS — GET THE STATEWIDE WILDLIFE MANAGEMENT UNIT MAP

A statewide hunting unit map is available from the Oregon Department of Fish and Wildlife. Cost of the unit map is \$5.

This map includes big game unit boundaries and denotes land ownership and landmarks. This map includes a written description of each management unit, along with additional information hunters will find helpful. It is printed in color on high quality, durable paper.

This map can be ordered online at http://www.dfw.state.or.us/resources/hunting/big_game/units/index.asp or visit your local ODFW Office.

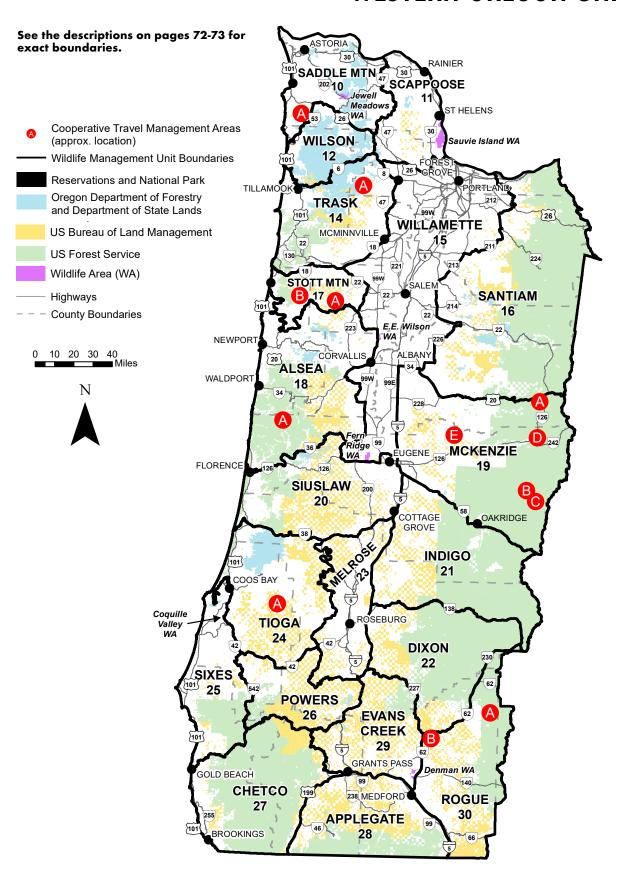








WESTERN OREGON UNIT MAP



WESTERN OREGON WILDLIFE MANAGEMENT UNIT BOUNDARY DESCRIPTIONS

Wildlife Management Units

For the purpose of managing Oregon's wildlife, the state has been divided into separate wildlife management units. Unit numbers are identifiable in smaller subunits by the last 2 digits of the number assigned to the rule description.

Maps are available from the Bureau of Land Management (BLM), National Forest (NF), or Oregon Department of Forestry (ODF), as indicated following each description.

Alsea #18

42% public lands. Beginning at Corvallis; southwest on State Hwy 34 to Decker Rd; southeast on Decker Rd to Bellfountain Rd; south on Bellfountain Rd to Bellfountain; east on Dawson Rd (Co Rd 45200) to State Hwy 99W; south on State Hwy 99W to Monroe; south on Territorial Rd to State Hwy 36; southwest on State Hwy 36 to north shoreline of Triangle Lk; southwest on Triangle Lk shoreline, Lk Cr, Siuslaw Rvr and north shoreline of Siuslaw Bay to Pacific Ocean; north on Pacific Ocean coastline to north shoreline of Siletz Bay; east on north shoreline of Siletz Bay, Siletz Rvr and S Fork of Siletz Rvr to Valsetz; east on Valsetz-Falls City main Co Rd to Falls City; southeast on Bridgeport Rd (No. 864), Gardner Rd (No. 865) and Airlie Rd (No. 7) to State Hwy 99W; south on Hwy 99W to Corvallis, point of beginning. (Maps: Siuslaw NF, Eugene/Salem BLM)

Applegate #28

57% public lands. Beginning at Grants Pass; east and southeast on I-5 to Oregon-California state line; west on state line to US Hwy 199; northeast on US Hwy 199 to Grants Pass, point of beginning. (Maps: Siskiyou NF, Rogue Rvr NF, Medford BLM)

Chetco #27

82% public lands. Beginning at Gold Beach; east on Rogue Rvr to Grants Pass; southwest on US Hwy 199 to Oregon-California state line; west on state line to Pacific Ocean; northwest on Pacific Ocean coastline to Gold Beach, point of beginning. (Maps: Siskiyou NF, Coos Bay/Medford BLM)

Dixon #22

77% public lands. Beginning at Shady Cove; northwest on State Hwy 227 and Douglas Co Rd 1 to Prospect-Days Creek power transmission line at a point approximately 2 mi west of Days Cr; northwest along Prospect-Days Creek, Dixonville-Meridian, Dixonville Loop power transmission line to N Umpqua Rvr; east on N Umpqua Rvr to

Toketee; south on Toketee Rd to State Hwy 138; east and south on Hwy 138 to State Hwy 230; southwest on Hwy 230 to State Hwy 62; southwest on Hwy 62 to Shady Cove, point of beginning. (Maps: Umpqua NF, Rogue Rvr NF, Medford-Roseburg BLM)

Evans Cr #29

43% public lands. Beginning at Grants Pass; northwest on Rogue Rvr to Grave Cr bridge; northeast on Grave Cr-Wolf Cr Rd to I-5 at Wolf Cr; north on I-5 to Canyonville; east and south on Douglas Co Rd 1 and State Hwy 227 to Shady Cove; south on State Hwy 62 to Medford; northwest on I-5 to Grants Pass, point of beginning. (Maps: Umpqua NF, Medford BLM)

Indigo #21

68% public lands. Beginning at Oakridge; southeast on State Hwy 58 to Pacific Crest Trail; south on Pacific Crest Trail to State Hwy 138; north and west on Hwy 138 to Toketee junction; north on Toketee Rd to N Umpqua Rvr; west on N Umpqua Rvr to Dixonville loop power transmission line; north on Dixonville-Albany main power transmission line to Shoestring Rd; east on Shoestring Rd 0.8 mi to London Rd; north on London Rd and South 6th St to 1-5; north on 1-5 to State Hwy 58; southeast on Hwy 58 to Oakridge, point of beginning. (Maps: Willamette NF, Umpqua NF, Eugene/Roseburg BLM)

McKenzie #19

60% public lands. Beginning at Lebanon; east on US Hwy 20 to Pacific Crest Trail; south on Pacific Crest Trail to State Hwy 58; northwest on Hwy 58 to I-5; north on I-5 to State Hwy 34; east on Hwy 34 to Lebanon, point of beginning. (Maps: Willamette NF, Eugene/Salem BLM)

Melrose #23

16% public lands. Beginning at Dixonville power substation; south along Dixonville-Meridian, Dixonville-Days Creek, Prospect-Days Creek power transmission line to Douglas Co Rd 1 at a point approximately 2 mi west of Days Cr; southwest on Douglas Co Rd 1 to Canyonville; south on I-5, 3/4 mi to Grants Pass - Dixonville, Hanna Tap power transmission line; west on Grants Pass-Dixonville, Hanna Tap main power transmission line to Southern Pacific railroad tracks adjacent to the Nickel Mt Rd junction; southwest on SPRR tracks to Union Cr Rd: north on Union Cr Rd to Live Oak Cr Rd; northeast on Live Oak Cr Rd through Horse Prairie to Olalla Cr Rd; north on Olalla Cr Rd to Ireland Rd; west on Ireland Rd to Benedict Rd; north on Benedict Rd to Tenmile; north on Reston, Coos Bay Wagon, Flournoy Valley, and Melrose Rds to Melrose; north and east on Melqua Rd and Ft McKay Rd to Umpqua Rvr; north on Umpqua Rvr to State Hwy 38

at Elkton; east on Hwy 38 to Drain; northeast on State Hwy 99 to Curtin; northeast on I-5 to South 6th St; south on South 6th St to London Rd; south on London Rd to Shoestring Rd; west 0.8 mi on Shoestring Rd to the Alvey-Dixonville power transmission line; south along Alvey-Dixonville, Dixonville Loop power transmission line to Dixonville power substation, point of beginning. (Maps: Roseburg BLM)

Powers #26

49% public lands. Beginning at Grave Cr Bridge on Rogue Rvr; west on Rogue Rvr to Illahee; north on posted FR to Powers; northwest on Powers Hwy to State Hwy 42; east on Hwy 42 to Tenmile; south on Benedict Rd to Ireland Rd; east on Ireland Rd to Olalla Cr Rd; south on Olalla Cr Rd through Horse Prairie to Live Oak Cr Rd; southwest on Live Oak Cr Rd to Union Cr Rd; south on Union Cr Rd to Southern Pacific railroad track; northeast on SPRR tracks to Grants Pass-Dixonville Hanna Tap power transmission line adjacent to Nickel Mt Rd; east on Grants Pass-Dixonville Hanna Tap power transmission line to I-5; south on I-5 to Wolf Cr; south-west on Wolf Cr-Grave Cr Rd to Grave Cr Bridge, point of beginning. (Maps: Siskiyou NF, Medford-Coos Bay-Roseburg BLM)

Rogue #30

57% public lands. Beginning at Medford; north on State Hwy 62 to State Hwy 230; northeast on Hwy 230 to State Hwy 138; south and east on Hwy 138 to Pacific Crest Trail; south on Pacific Crest Trail to boundary of Crater Lk NP; west, south and east on Crater Lk NP boundary to Pacific Crest Trail; south on Pacific Crest Trail; southeast on Forest Trail 993 along Fourmile Lk; south on FR 3661 to State Hwy 140; west on Hwy 140 to FR 3601; south on 3601 to Dead Indian Rd; southwest on Dead Indian Rd to Jackson-Klamath Co line; south on Jackson-Klamath Co line to State Hwy 66; west on Hwy 66 to Copco Rd; south on Copco Rd to Oregon-California state line; west on state line to I-5; north on I-5 to Medford, point of beginning. (Maps: Rogue NF, Medford BLM)

Saddle Mt #10

25% public lands. Beginning at the mouth of Columbia Rvr; east on state line to mouth of Clatskanie Rvr; south on Clatskanie Rvr to Clatskanie; south on State Hwy 47 to Timber-Vernonia Hwy; southwest on Timber-Vernonia Hwy to US Hwy 26; northwest on US Hwy 26 to State Hwy 53 at Necanicum Junction; southwest on Hwy 53 to N Fork Nehalem Rvr; southwest on N Fork Nehalem Rvr and north shoreline of Nehalem Bay to Pacific Ocean; north on Pacific Ocean coastline to state line at mouth of Columbia Rvr, point of beginning. (Maps: ODF-Astoria)

Santiam #16

63% public lands. Beginning at Lebanon; north on Brewster Rd to Lacomb Rd; east on Lacomb Rd to Kowitz Rd; north on Kowitz Rd to Baptist Church Dr; west on Baptist Church Dr to Richardson Gap Rd; north on Richardson Gap Rd to State Hwy 226; northeast on Hwy 226 to State Hwy 22; west on Hwy 22 to Cascade Hwy; north on Cascade Hwy to State Hwy 213 at Silverton; northeast on Hwy 213 to State Hwy 211; northeast on Hwy 211 to Sandy; north on Tenevck Rd to Sandy Rvr; northwest down Sandy Rvr to state line in Columbia Rvr; northeast on state line to Multnomah-Hood Rvr Co line; southeast on Multnomah-Hood Rvr Co line to Lolo Pass; southeast on Pacific Crest Trail to Barlow Pass; west on Hwy 35 to Hwy 26; southeast on Hwy 26 to Hwy 216; west and then south along the west boundary of The Confederated Tribes of Warm Springs Tribal Reservation (CTWSRO) (McQuinn Strip line) to summit of Mt Jefferson; south along the west CTWSRO boundary and the Cascade crest (Jefferson/Linn Co line) to the junction of the Pacific Crest National Scenic Trail (PCT) in T11S, R8E Sec 17 then south on PCT to US Hwy 20/126 at Santiam Pass; PCT west on US Hwy 20 to Lebanon, point of beginning. (The McQuinn Strip portion of White Rvr Unit and Warm Springs Tribal Reservation was closed to public hunting Sept. 21, 1992 until further notice). (Maps: Mt Hood NF, Willamette NF, Salem BLM)

Scappoose #11

9% public lands. Beginning at Vernonia; northeast on State Hwy 47 to Clatskanie; north on Clatskanie Rvr to state line in Columbia Rvr; southeast on state line to Willamette Rvr; southwest on Willamette Rvr to Multnomah Channel; northwest on Multnomah Channel to US Hwy 30 at Sauvie Island bridge; northwest on US Hwy 30 to Cornelius Pass Rd; southwest on Cornelius Pass Rd to US Hwy 26; northwest on US Hwy 26 to State Hwy 6; west on Hwy 6 to Glenwood; northwest on Glenwood-Timber-Vernonia Hwy to State Hwy 47; north on Hwy 47 to Vernonia, point of beginning. (Maps: Salem BLM and Co maps)

Siuslaw #20

40% public lands. Beginning at I-5-Belt Line Rd junction north of Eugene; south on I-5 to Drain junction and State Hwy 99; southwest on Hwy 99 to Drain; west on State Hwy 38 to Umpqua Rvr at Elkton; west on Umpqua Rvr and south shoreline of Winchester Bay to Pacific Ocean; north on Pacific Ocean coastline to north shoreline of Siuslaw Bay; northeast on north shoreline of Siuslaw Bay, Siuslaw Rvr, Lk Cr and north shoreline of Triangle Lk to State Hwy 36; south on Hwy 36 to Poodle Cr junction; south on Poodle Cr Rd to State Hwy 126; east on Hwy

126 to Belt Line Rd; northeast on Belt Line Rd to I-5, point of beginning. (Maps: Siuslaw NF, Coos Bay-Eugene-/Roseburg BLM)

Sixes #25

29% public lands. Beginning at Gold Beach; north on Pacific Ocean coastline to south shoreline of Coos Bay; easterly on south shore of Coos Bay to US Hwy 101; south on US Hwy 101 to State Hwy 42; southeast on Hwy 42 to Powers Hwy; southeast on Powers Hwy to Powers; south on posted FR to Rogue Rvr at Illahee; southwest on Rogue Rvr to Gold Beach, point of beginning. (Maps: Siskiyou NF, Coos Bay BLM)

Stott Mt #17

22% public lands. Beginning at Dallas; south on State Hwy 223 to Gardner Rd (No. 865); northwest on Gardner Rd and Bridgeport Rd (No. 864) to Falls City; west on Valsetz Rd to S Fork of Siletz Rvr; downstream on S Fork of Siletz Rvr, main Siletz Rvr and north shoreline of Siletz Bay to Pacific Ocean; north on Pacific Ocean coastline to mouth of Salmon Rvr; east on Salmon Rvr to State Hwy 18 near Rose Lodge; east on Hwy 18 to State Hwy 22; southeast on Hwy 22 to Perrydale Rd; south on Perrydale Rd to State Hwy 223 at Dallas, point of beginning. (Maps: Siuslaw NF, Salem BLM)

Tioga #24

35% public lands. Beginning at Coquille; north on State Hwy 42 and US Hwy 101 to south shoreline of Coos Bay; southwest on south shoreline of Coos Bay to Pacific Ocean; north on Pacific Ocean coastline to south shoreline of Winchester Bay; east on south shoreline of Winchester Bay and Umpqua Rvr to Ft. McKay Rd; west and south on Ft. McKay and Melqua Rds to Melrose; south on Melrose, Flournoy Valley, Coos Bay Wagon and Reston Rds to Tenmile; west on State Hwy 42 to Coquille, point of beginning. (Maps: ODF-Elliot, Coos Bay BLM)

Trask #14

42% public lands. Beginning at McMinnville; southwest on State Hwy 18 to Salmon Rvr; west on Salmon Rvr to Pacific Ocean; north on Pacific Ocean coastline to north shoreline at mouth of Tillamook Bay; east on north shoreline of Tillamook Bay and Wilson Rvr to State Hwy 6 at Mills Bridge; northeast on Hwy 6 to State Hwy 8 near Gales Cr; southeast on Hwy 8 to State Hwy 47 at Forest Grove; south on Hwy 47 to State Hwy 99W; southwest on Hwy 99W to McMinnville, point of beginning. (Maps: ODF-Tillamook, Siuslaw NF, Salem (BLM)

Willamette #15

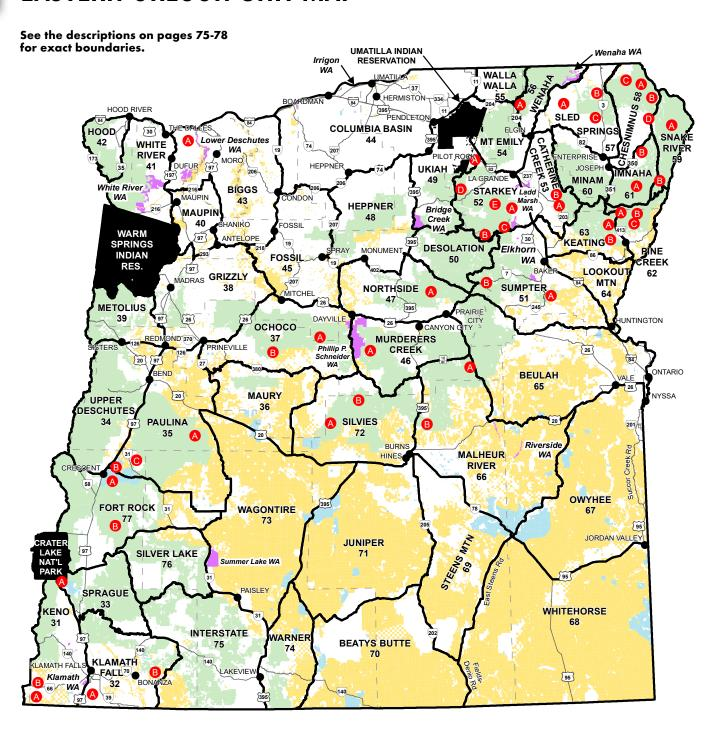
2% public lands. Beginning at Sandy; southwest on State Hwy 211 to State Hwy 213; southwest on Hwy 213 to Cascade Hwy at Silverton;

south on Cascade Hwy to State Hwy 22; east on Hwy 22 to State Hwy 226; south and west on Hwy 226 to Richardson Gap Rd; south on Richardson Gap Rd to Baptist Church Dr; east on Baptist Church Dr to Kowitz Rd; south on Kowitz Rd to Lacomb Rd; west on Lacomb Rd to Brewster Rd; south on Brewster Rd to State Hwy 34; west on State Hwy 34 to I-5; south on I-5 to Belt Line Rd; west and south on Belt Line Rd to State Hwy 126; west on Hwy 126 to Poodle Cr Rd; north on Poodle Cr Rd to State Hwy 36; northeast on Hwy 36 to Territorial Rd near Cheshire; north on Territorial Rd to Monroe; north on State Hwy 99W to Dawson Rd (Co Rd 45200); west on Dawson Rd to Bellfountain; north on Bellfountain Rd to Decker Rd at Invale School; west on Decker Rd to State Hwy 34; northeast on Hwy 34 to Corvallis; north on State Hwy 99W to Airlie Rd (No. 7) at Suver; northwest on Airlie Rd to State Hwy 223; north on Hwy 223 to Perrydale Rd at Dallas; north on Perrydale Rd to State Hwy 22; northwest on Hwy 22 to State Hwy 18; northeast on Hwy 18 to State Hwy 99W; north on Hwy 99W to State Hwy 47; north on Hwy 47 to State Hwy 8; northwest on Hwy 8 to State Hwy 6; east on Hwy 6 to US Hwy 26; southeast on US Hwy 26 to Cornelius Pass Rd; northeast on Cornelius Pass Rd to US Hwy 30; southeast on US Hwy 30 to Multnomah Channel at Sauvie Island bridge; southeast on Multnomah Channel to Willamette Rvr; northeast down Willamette Rvr to state line in Columbia Rvr; southeast on state line to Sandy Rvr; southeast up Sandy Rvr to TenEyck Rd; south on TenEyck Rd to Sandy, point of beginning. (Co maps)

Wilson #12

65% public lands. Beginning on north shoreline at mouth of Tillamook Bay; north on Pacific Ocean coastline to north shoreline of Nehalem Bay; northeast on north shoreline of Nehalem Bay and N Fork Nehalem Rvr to State Hwy 53 bridge; northeast on Hwy 53 to US Hwy 26; southeast on US Hwy 26 to Timber-Glenwood Hwy; south on Timber-Glenwood Hwy to Glenwood; southwest on State Hwy 6 to Wilson Rvr at Mills Bridge; west on Wilson Rvr and north shoreline of Tillamook Bay to mouth, point of beginning. (Maps: ODF-Astoria and Tillamook, Salem (BLM).

EASTERN OREGON UNIT MAP





EASTERN OREGON WILDLIFE MANAGEMENT UNIT BOUNDARY DESCRIPTIONS

Beatys Butte #70

82% public lands. Beginning at Denio; west on Oregon state line to Fort Bidwell-Warner Valley Rd (Lake Co Rd 3-14); north on 3-14 to Adel; north on Co Rd 3-10 through Plush to Co Rd 3-11; east on 3-11 to Hart Refuge and Co Rd 3-12; north and east on 3-12 to Hart Refuge headquarters; east on Hart Mt-Frenchglen Rd (Lake Co Rd 3-12 and Harney Co Rd 412) to Catlow Valley Rd (Harney Co Rd 202); south and east on Catlow Valley Rd to Harney Co Rd 201, 1 mi north of Fields; south on Co Rd 201 through Fields to Denio, point of beginning. Specific hunts do not include Hart Mt NAR. (Maps: Lakeview/Burns BLM)

Beulah #65

57% public lands. Beginning at Vale; southwest on US Hwy 20 to Drewsey-Prairie City Rd near Drewsey; northwest on Drewsey-Prairie City Rd and FR 1663 to the junction with FR 14 near Antelope Mt; northwest on FR 14 and FR 16 to Summit Prairie; north on Co Rd 62 to US Hwy 26; east on Hwy 26 to Ironside; east on Willow Creek Rd to Huntington Junction; east on Huntington Junction Rd/Malheur Line Rd (Durbin Creek), to I-84; southeast on I-84 to Birch Cr near Farewell Bend; east on Birch Cr to Snake Rvr; southeast along Snake Rvr to Nyssa; north on Hwy 201 to Cairo Junction; and west on US Hwy 20 to Vale, point of beginning. (Maps: Vale/Burns BLM, Malheur/ Wallowa-Whitman NF)

Biggs #43

11% public lands. Beginning at Arlington; south on State Hwy 19 to Fossil; southwest on State Hwy 218 to Shaniko; north on US Hwy 97 to Grass Valley; southwest on State Hwy 216 to Tygh Valley; north on US Hwy 197 to Columbia Rvr; east on Columbia Rvr to Arlington, point of beginning. (Maps: Prineville BLM)

Catherine Cr #53

24% public lands. Beginning at Elgin; northeast on State Hwy 82 to Minam; south on Minam Rvr to Wallowa-Whitman NF boundary; west on forest boundary to Point Prominence Rd (62 and 6220); south on Point Prominence Rd to Moss Springs Campground; south and east from Moss Springs Campground on Lodgepole Trail 1920 to Cartwheel Ridge Trail 1907; north and east on Cartwheel Ridge Trail 1907 to the divide between Catherine Cr and Minam Rvr drainages and south to Meadow Mt; generally southeast on the divide between Catherine Cr and the Minam Rvr drainages past Burger Butte to Granite Butte; generally south on the divide between Catherine Cr and Eagle Cr drainages to Flagstaff Butte; west on FR 7700582 to FR 77; west on FR 77 to FR 7740; south on 7740 to 7740050; south and west on 7740050 to Big Cr; south along Big Cr to FR 67; west on FR Rd 67

to Big Cr Rd 71; southwest and northwest on Big Cr Rd 71 to Medical Springs; southwest on State Hwy 203 to Powder Rvr; northwest on Powder Rvr to I-84 at N Powder; north on I-84 to State Hwy 82 at La Grande; northeast on Hwy 82 to Elgin, point of beginning. (Maps: Wallowa-Whitman NF, Vale BLM, ODF)

Chesnimnus #58

48% public lands. Beginning at Joseph; north on State Hwy 82 to Crow Cr Rd; north on Crow Cr Rd to Chesnimnus Cr; northwest on Chesnimnus Cr to Joseph Cr; northeast on Joseph Cr to Oregon-Washington state line; east and southeast along state line to Snake Rvr; southeast on Snake Rvr to mouth of Imnaha Rvr; southwest on Imnaha Rvr to Imnaha; southwest on Imnaha Hwy to Joseph, point of beginning. (Maps: Wallowa-Whitman NF, Vale BLM)

Columbia Basin #44

5% public lands. Beginning at Condon; north on State Hwy 19 to Oregon-Washington state line at Arlington; northeast on state line to State Hwy 11; southwest on Hwy 11 to Pendleton; southwest on US Hwy 395 to State Hwy 74; southwest on Hwy 74 to Heppner; southwest on State Hwy 207 to State Hwy 206; west on Hwy 206 to Condon, point of beginning. (Co maps)

Desolation #50

87% public lands. Beginning at Dale on US Hwy 395; southeast on N Fork John Day Rvr to Big Cr; northeast on Big Cr to Meadow Cr; northeast on Meadow Cr to FR 5225 at Forks Guard Station: northwest on 5225 to Granite-Ukiah Rd 52; southeast on Granite-Ukiah Rd 52 to Anthony Lks Rd 73; northeast on Anthony Lakes Rd to Summit of Blue Mts west of Anthony Lakes; south along summit of Blue Mts. to the Summit of Anthony Lakes Ski Area (junction of Grant, Baker, and Union counties); southwest on summit of Blue Mts. (Baker/Grant county line) to Hwy 7; southwest along Hwy 7 to Co Rd 20; northwest on Co Rd 20 to US Hwy 395; north on Hwy 395 to Dale, point of beginning. (Maps: Umatilla National Forest, Malheur NF, Prineville BLM, ODF)

Fort Rock #77

65% public lands. Beginning at Silver Lake; west on State Hwy 31 to Klamath Marsh-Silver Lk Rd; west on Klamath Marsh Rd to Williamson Rvr; west and south on Williamson Rvr returning to Klamath Marsh Rd; west on Klamath Marsh Rd to US Hwy 97; west on Scott Cr Rd 66 one mi to Sand Cr; southwest on Sand Cr to Crater Lk NP boundary; north and west on Crater Lk NP boundary to Pacific Crest Trail; north on Pacific Crest Trail to State Hwy 58; southeast on Hwy 58 to Crescent Cr; north on Crescent Cr to Co Rd 61 to Crescent; east on Co

Rd 61 to Crescent; north on Hwy 97 to Gilchrist main logging Rd one mi north of Gilchrist; east on Gilchrist main logging Rd 9775 to State Hwy 31 between milepost 16 and 17; southeast on Hwy 31 to Lk Co Rd 5-10 at Horse Ranch; 22 mi east and south on Lk Co Rd 5-10 to junction with Lk Co Rd 5-14; east on Lk Co Rd 5-14 to Lk Co Rd 5-14F at Christmas Valley; southwest on Lk Co Rd 5- 14F to State Hwy 31, 9 mi east of Silver Lake; west on Hwy 31 to Silver Lk, point of beginning. (Maps: Deschutes/ Winema/ Fremont NF, Lakeview BLM)

Fossil #45

16% public lands. Beginning at Fossil; north on Hwy 19 to Condon; east on State Hwy 206 to State Hwy 207; south on Hwy 207 to State Hwy 19; southeast on Hwy 19 to US Hwy 26; west on Hwy 26 to Bridge Cr near Mitchell; northwest on Bridge Cr to John Day Rvr; northwest on John Day Rvr to State Hwy 218 at Clarno; northeast on Hwy 218 to Fossil, point of beginning. (Maps: Umatilla NF, Prineville BLM, ODF)

Grizzly #38

28% public lands. Beginning at Redmond; north on US Hwy 97 to Crooked Rvr; north on Crooked Rvr and Deschutes Rvr to S Junction; northeast on S Junction Co Rd to Hwy 97 and US Hwy 197; south on Hwy 97 to Antelope Cr Rd; northeast on Antelope Cr Rd to Antelope; east on Hwy 218 to John Day Rvr at Clarno; southeast on John Day Rvr to Bridge Cr; southeast on Bridge Cr to US Hwy 26 near Mitchell; southwest on Hwy 26 to Prineville; west on US Hwy 126 to Redmond, point of beginning. (Maps: Ochoco NF, Prineville BLM)

Heppner #48

34% public lands. Beginning at Heppner; northeast on State Hwy 74 to US Hwy 395; south on Hwy 395 to Long Cr-Monument Rd; northwest on Long Cr-Monument Rd to N Fork John Day Rvr at Monument; southwest on N Fork John Day Rvr to State Hwy 19 at Kimberly; northwest on Hwy 19 to State Hwy 207; north on Hwy 207 to Heppner, point of beginning. (Maps: Umatilla NF, ODF)

Hood #42

65% public lands. Beginning at Hood Rvr; southwest on State Hwy 35 to Barlow Pass (Pacific Crest Trail); northwest on Pacific Crest Trail to Lolo Pass; northwest on Hood Rvr-Multnomah Co line to Columbia Rvr near Bonneville; east on Columbia Rvr to Hood Rvr, point of beginning. (Maps: Mt Hood NF)

Imnaha #61

74% public lands. Beginning at Joseph; northeast on Imnaha Hwy to Imnaha; south and west on Imnaha Ryr and S Fork

EASTERN OREGON WILDLIFE MANAGEMENT UNIT BOUNDARY DESCRIPTIONS

of Imnaha Rvr to Hawkins Pass; north on W Fork Trail to Wallowa Lk; north on State Hwy 82 to Joseph, point of beginning. (Maps: Wallowa-Whitman NF)

Interstate #75

56% public lands. Beginning at Bly; west on State Hwy 140 to Beatty; north on Godowa Springs Rd to Sprague Rvr; west on Sprague Rvr one mi to Sycan Rvr; upstream north and east on Sycan Rvr to Pikes Crossing; east on FR 30 to FR 28; east on 28 to FR 29; east on 29 to State Hwy 31; southeast on Hwy 31 to Valley Falls; south on US Hwy 395 to Oregon-California state line; west on state line to Lost Rvr; northwest on Lost Rvr to East Langell Valley Rd; north on East Langell Valley Rd; northeast on Gerber Rd to Bly, point of beginning. (Maps: Fremont NF, Lakeview BLM)

Juniper #71

89% public lands. Beginning at Burns; east 2 mi on State Hwy 78 to State Hwy 205; south on Hwy 205 through Frenchglen to Hart Mt Rd (Harney Co Rd 412 and Lake Co Rd 3-12); west on Hart Mt Rd to Flagstaff Lk Rd (Lake Co Rd 3-11); west on Flagstaff Lk Rd to Hogback Rd (Lake Co Rd 3-10); northwest on Hogback Rd to US Hwy 395; northeast on Hwy 395 to US Hwy 20; east on Hwy 20 to Burns; point of beginning. Specific hunts do not include Hart Mt NAR. (Maps: Lakeview/Burns BLM)

Keating #63

58% Public lands. Beginning at N Powder; northeast and southeast on Powder Rvr to State Hwy 203; northeast on Hwy 203 to Medical Springs; southeast and northeast on Big Cr Rd 71 and FR 67; north on Big Cr to FR 7740050; east and north on FR 7740050 to FR 7740 and to FR 77; east on 77 to Flagstaff Butte Rd 7700582; east on Rd 7700582 to Flagstaff Butte; north on the divide between Catherine Cr and Eagle Cr drainages to Granite Butte; east on summit of Eagle Mts. to Hawkins pass; south to Jackson Peak; south to Krag Peak; south and east to Crater Lake; north and east to Red Mt; north and east to Blue Cr Trail (1865) north of Cornucopia; south on Blue Cr trail to Pine Cr; south and east on Pine Cr to State Hwy 86; southwest on Hwy 86 to Old Richland-Halfway Hwy (Sag Rd); south on Sag Rd to Powder Rvr arm of Brownlee Reservoir; west on Powder Rvr to Hwy 86 near Goose Cr; west on Hwy 86 to I-84; north on I-84 to N Powder; point of beginning. (Maps Wallowa-Whitman NF; Vale BLM)

Keno #31

41% public lands. Beginning at Klamath Falls; south on US Hwy 97 to Oregon-California state line; west on state line to Copco Rd; north on Copco Rd to State Hwy 66; east on Hwy 66

to Jackson-Klamath Co line; north on Jackson-Klamath Co line to Dead Indian Rd; northeast on Dead Indian Rd to FR 3601; north on 3601 to State Hwy 140; east on Hwy 140 to FR 3661; north on 3661 to Fourmile Lk; northwest on Forest Trail 993 to Pacific Crest Trail; north on Pacific Crest Trail to south boundary of Crater Lk NP; east on south boundary of Crater Lk NP to State Hwy 62; southeast on Hwy 62 to Hwy 97; south on Hwy 97 to Klamath Falls, point of beginning. (Maps: Winema NF)

Klamath Falls #32

35% public lands. Beginning at Klamath Falls; north on US Hwy 97 to Williamson Rvr; north on Williamson Rvr to confluence of Sprague Rvr; east on Sprague Rvr to Godowa Springs Rd north of Beatty; south on Godowa Springs Rd to State Hwy 140 at Beatty; east on Hwy 140 to Bly; southwest on Gerber Rd to East Langell Valley Rd; south on East Langell Valley Rd to Lost Rvr; southeast on Lost Rvr to Oregon-California state line; west on state line to US Hwy 97; northeast on Hwy 97 to Klamath Falls, point of beginning. (Maps: Winema NF, Fremont NF)

Lookout Mt #64

38% public lands. Beginning at junction of I-84 and State Hwy 86 northeast of Baker; east on Hwy 86 to Powder Rvr near Goose Cr; east on Powder Rvr to Snake Rvr; southwest on Snake Rvr to Birch Cr at Farewell Bend; west on Birch Cr to I-84; northwest on I-84 to Hwy 86, point of beginning. (Maps: Vale BLM, ODF)

Malheur Rvr #66

69% public lands. Beginning at Burns; north on US Hwy 395 to Seneca; east on Logan Valley Co Rd (FR 16) to FR 14; southeast on FR 14 to FR 1663 near Antelope Mt; south on 1663 and Otis Valley Rd (Harney Co Rd 304) to Drewsey; south on Drewsey Rd (Harney Co Rd 305) to US Hwy 20; east on Hwy 20 to Harper; southwest on Harper-Follyfarm Rd (Malheur Co Rds 585 and 513) to state Hwy 78 near Follyfarm; northwest on State Hwy 78 to Burns, point of beginning. (Maps: Malheur NF, Burns and Vale BLM)

Maupin #40

9% public lands. Beginning at Maupin; north on US Hwy 197 to Tygh Valley; northeast on State Hwy 216 to Grass Valley; south on Hwy 97 to Shaniko; southeast on State Hwy 218 to Antelope; southwest on Antelope Cr Rd to Hwy 97; north on Hwy 97 to Hwy 197 and S Junction Rd; southwest on S Junction Rd to Deschutes Rvr at S Junction; northeast on Deschutes Rvr to Maupin, point of beginning. (Maps: Prineville BLM)

Maury #36

56% public lands. Beginning at Brothers on

US Hwy 20; northwest on Hwy 20 to State Hwy 27; north on Hwy 27 to Prineville Dam; east on Prineville Reservoir, Crooked Rvr and Beaver Cr to Paulina; east on main Co Rd to Grindstone Cr Rd; southeast on Grindstone Cr Rd to Twelvemile Cr Rd; west on Twelvemile Cr Rd to Camp Cr-Glass Buttes Rd; south on Camp Cr-Glass Buttes Rd to US Hwy 20 near Glass Buttes; northwest on Hwy 20 to Brothers, point of beginning. (Maps: Ochoco NF, Prineville BLM)

Metolius #39

66% public lands. Beginning at Sisters; west on State Hwy 242 to Pacific Crest Trail; north on Pacific Crest Trail to to the junction of the "crest of the Cascades" with the Pacific Crest National Scenic Trail (PCT) in T11S R8E Sec 17; north on the Crest of the Cascades to the south boundary of Warm Springs Tribal Reservation; east on Warm Springs Tribal Reservation boundary following Jefferson Cr and Metolius Rvr to Lk Billy Chinook; south on Lk Billy Chinook to Crooked Rvr; southeast on Crooked Rvr to US Hwy 97; south on Hwy 97 to Redmond; west on State Hwy 126 to Sisters, point of beginning. (Maps: Deschutes NF, Prineville BLM)

Minam #60

74% public lands. Beginning at Minam; southeast on State Hwy 82 to head of Wallowa Lk; southwest on W Fork Trail to Hawkins Pass; southwest on summit of Eagle Mts to Granite Butte; northwest on summit separating Big Minam and Catherine Cr drainages past Burger Butte and Meadow Mt to Cartwheel Ridge Trail 1907; west on Cartwheel Ridge Trail to Lodgepole Trail 1920; north on Lodge Pole Trail to Moss Springs; north on Point Prominence Rd to boundary of Wallowa-Whitman NF; north and east on Forest boundary to Minam Rvr; north on Minam Rvr to Hwy 82 at Minam, point of beginning. (Maps: Wallowa-Whitman NF, Vale BLM)

Mt Emily #54

44% public lands. Beginning at Pendleton; northeast on State Hwy 11 to Weston; southeast on State Hwy 204 to Elgin; southwest on State Hwy 82 to I-84; northwest on I-84 to Pendleton, point of beginning. (Maps: Umatilla NF, Wallowa-Whitman NF, ODF)

Murderers Cr #46

65% public lands. Beginning at Dayville; east on US Hwy 26 to Prairie City; southeast on Co Rd 62 to Summit Prairie; west on Logan Valley Co Rd 16 to Seneca; south on US Hwy 395 to FR 37; southwest on 37 to FR 3750; west on 3750 to S Fork John Day Rvr; northwest on S Fork John Day Rvr to Dayville, point of beginning. (Maps: Malheur NF, Prineville BLM, ODF)

Northside #47

41% public lands. Beginning at John Day; northwest on US Hwy 26 to State Hwy 19; north on Hwy 19 to N Fork John Day Rvr at Kimberly; northeast on N Fork John Day Rvr to Long Cr Rd at Monument; southeast on Long Cr Rd to Long Cr; north on US Hwy 395 to Co Rd 20; southeast on Co Rd 20 to State Hwy 7; south on Hwy 7 to US Hwy 26; southwest on Hwy 26 to John Day, point of beginning. (Maps: Malheur NF, Prineville BLM, ODF)

Ochoco #37

54% public lands. Beginning at Prineville; northeast on US Hwy 26 to Dayville; south on S Fork John Day Rvr to Pine Cr Rd; west on Pine Cr Rd to Suplee; west on Co Rd to Paulina; west on Beaver Cr, Crooked Rvr and Prineville Reservoir to State Hwy 27 at Prineville Dam; northwest on Hwy 27 to Prineville, point of beginning. (Maps: Ochoco NF, Prineville BLM)

Owyhee #67

82% public lands. Beginning at Nyssa; south on Oregon-Idaho state line to Jordan Valley-Silver City Rd; west on Jordan Valley-Silver City Rd to Jordan Valley; southwest on US Hwy 95 to State Hwy 78; northwest on Hwy 78 to Follyfarm; northeast on Follyfarm-Harper Rd to Harper; east on US Hwy 20 to Cairo Junction, south on Hwy 20/26 to Nyssa, point of beginning. (Maps: Vale BLM)

Paulina #35

76% public lands. Beginning at Redmond; east on State Hwy 126 to Prineville; southeast on State Hwy 27 to US Hwy 20; northwest on Hwy 20 to Millican-Lk Rd 2-1/2 mi east of Millican; southeast and south on Millican-Lk Rd past Dickerson Well and Janes Well (Lk Co Rd 5-12D) to intersection of Lk Co Rd 5-12B; east on Lk Co Rd 5-12B to intersection of Lk Co Rd 5-14C; south on Lk Co Rd 5-14C to junction of Lk Co Rd 5-14; 2 mi east of Christmas Valley; west on Lk Co Rd 5-14 13 mi to junction with Lk Co Rd 5-10; 22 mi north and west on Lk Co Rd 5-10 to State Hwy 31; northwest on Hwy 31 to Gilchrist main logging Rd 9775 between MP 16 and 17; west on Gilchrist main logging Rd to US Hwy 97; northeast on Hwy 97 to Redmond, point of beginning. (Maps: Deschutes NF, Prineville/Lakeview BLM)

Pine Cr #62

76% public lands. Beginning at Cornucopia; north on Blue Cr trail (1865) to summit of Eagle Mts; west and south on summit of Eagle Mts to Red Mt; west and south on summit of Eagle Mts to Crater Lake; north and west on summit of Eagle Mts to Krag Peak; north on summit of Eagle Mts to Jackson Peak; north to Hawkins Pass; east and north on S Fork Imnaha Rvr and

Imnaha Rvr to Dry Cr; southeast on Dry Cr and northeast on N Fork Dry Cr to Summit Rd; north and northeast on Summit Rd to Thirty-two Point Cr; east on Thirty-two Point Cr to Snake Rvr; south on Snake Rvr to mouth of Powder Rvr; west on Powder Rvr arm of Brownlee Reservoir to Old Richland-Halfway Hwy (Sag Rd); north on Sag Rd to Hwy 86; northeast on Hwy 86 to Pine Cr; northwest on Pine Cr to Cornucopia, point of beginning. (Maps: Wallowa-Whitman NF, Vale BLM, ODF)

Silver Lake #76

60% public lands. Beginning at Silver Lk; southeast on State Hwy 31 to FR 29; west on 29 to FR 28; west on 28 to FR 30; west on 30 to Pikes Crossing; downstream north and southwest on Sycan Rvr to Powers Crossing (Teddy Powers Meadow); northwest on Rd 44 to Yamsey Guard Station at head of Williamson Rvr; north and west on Williamson Rvr to Klamath Marsh-Silver Lk Rd; east on Klamath Marsh Rd through Bear Flat to Hwy 31; east on Hwy 31 to Silver Lake, point of beginning. (Maps: Winema NF, Fremont NF, Lakeview BLM)

Silvies #72

67% public lands. Beginning at Burns; west on US Hwy 20 to Glass Buttes-Camp Cr Rd near Glass Buttes; north on Glass Buttes-Camp Cr Rd to Twelvemile Cr Rd; east on Twelvemile Cr Rd to Grindstone Cr Rd; northeast on Grindstone Cr Rd to Paulina-Suplee Rd; southeast on Paulina-Suplee Rd to Suplee; east on Pine Cr Rd to S Fork John Day Rvr; southeast on S Fork John Day Rvr to FR 3750 at Bear Cr; east on 3750 to FR 37; northeast on 37 to US Hwy 395; south on Hwy 395 to Burns, point of beginning. (Maps: Ochoco NF, Malheur NF, Burns BLM)

Sled Springs #57

21% public lands. Beginning at Wallowa; west on State Hwy 82 to Elgin; northeast on Grande Ronde Rvr to Oregon-Washington state line; east along state line to Joseph Cr; southwest on Joseph Cr to Chesnimnus Cr; southeast on Chesnimnus Cr to Crow Cr Rd; south on Crow Cr Rd to Hwy 82; northwest on Hwy 82 to Wallowa, point of beginning. (Maps: Wallowa-Whitman NF, Vale BLM, ODF)

Snake Rvr #59

92% public lands. Beginning at confluence of Imnaha and Snake Rvr; southeast on Snake Rvr to Thirty-two Point Cr; southwest on Thirty-two Point Cr to Summit Rd; southwest and northwest on Summit Rd to N Fork Dry Cr; southwest on N Fork Dry Cr and northwest on Dry Cr to Imnaha Rvr; north on Imnaha Rvr to Snake Rvr, point of beginning. (Maps: Wallowa-Whitman NF)

Sprague #33

72% public lands. Beginning at Chiloquin; south on Williamson Rvr to US Hwy 97; north on Hwy 97 to State Hwy 62; northwest on Hwy 62 to Crater Lk NP boundary; east and north on Crater Lk NP boundary to Sand Cr; east on Sand Cr to Scott Cr Rd 66; east on Scott Cr Rd one mi to Hwy 97; east on Klamath Marsh-Silver Lk Rd to Williamson Rvr; upstream north, east and south on Williamson Rvr to Yamsey Guard Station; southeast on FR 44 to Sycan Rvr at Powers Crossing; south on Sycan Rvr to Sprague Rvr; west on Sprague Rvr to Williamson Rvr at Chiloquin, point of beginning. (Maps: Winema NF)

Starkey #52

67% public lands. Beginning on I-84 at State Hwy 82 at La Grande; southeast on I-84 to North Powder; west on N Powder Rvr Ln to Ellis Rd; south on Ellis Rd to Anthony Lks Rd; west on Anthony Lks Rd 73 to Anthony Lks; west past Anthony Lks to Granite-Ukiah Rd 52; northwest on Granite-Ukiah Rd 52 to Tower Mt Rd 5226; east and north on Tower Mt Rd 5226 past Tower Mt and Frazier Forest Camp to State Hwy 244 (FR 59); east on Hwy 244 (FR 59) to FR 5900230 at Four Corners Forest Camp; north on Rd 5900230 to 2100040, north on Rd 2100040 to FR 21; north on 21 to FR 2135; northeast on 2135 to FR 2135400; northeast on FR 2135400 to Kamela; east on Summit Rd to I-84; southeast on I-84 to Hwy 82, point of beginning. (Maps: Wallowa-Whitman NF, Vale BLM, ODF)

Steens Mt #69

64% public lands. Beginning at the junction of State Hwy 78 and State Hwy 205, 2 mi east of Burns; southeast on Hwy 78 to East Steens Rd (Harney Co Rd 201) near Follyfarm; southwest on East Steens Rd through Andrews to Catlow Valley Rd (Harney Co Rd 202) junction, 1 mi north of Fields; west and north on Catlow Valley Rd to Hwy 205 at Frenchglen; north on Hwy 205 to Hwy 78, point of beginning. (Maps: Burns BLM)

Sumpter #51

45% public lands. Beginning at Ironside; northwest on US Hwy 26 to Austin junction; northeast on State Hwy 7 to summit of Blue Mountains (Tipton Summit); northeast on Blue Mt summit (Baker/Grant county line) to the Summit of Anthony Lks Ski Area (junction of Grant, Baker, and Union counties); north along the Blue Mt summit to Anthony Lks Rd 73; northeast on Anthony Lks Rd to Ellis Rd; north on Ellis Rd to North Powder River Ln; east on North Powder River Ln to I-84 at North Powder; southeast on I-84 to Malheur Line Rd (Durbin Creek) overpass; west on Malheur Line

EASTERN OREGON WILDLIFE MANAGEMENT UNIT BOUNDARY DESCRIPTIONS

Rd/Huntington Rd to Huntington Junction; west on Willow Creek Rd to Ironside, point of beginning. (Maps: Malheur NF, Wallowa-Whitman NF, Vale BLM, ODF)

Ukiah #49

35% public lands. Beginning at Pendleton; southeast on I-84 to Mt Emily exit; west on Co Rd to Kamela; southwest on FR 2135400 to FR 2135; southwest on 2135 to FR 21; southwest on 21 to 2100040, south on 2100040 to FR 5900230; south on 5900230 to State Hwy 244 (FR 59) at Four Corners Forest Camp; west on Hwy 244 (FR 59) approximately 2 mi to Tower Mt Rd 5226; south and east on Tower Mt Rd 5226 past Frazier Forest Camp and Tower Mt to Silver Butte Rd 5225; south on Silver Butte Rd 5225 to Meadow Cr; southwest on Meadow Cr to Big Cr; southwest on Big Cr to N Fork John Day Rvr; northwest on N Fork John Day Rvr to US Hwy 395; north on Hwy 395 to Pendleton, point of beginning. (Maps: Umatilla NF, Wallowa-Whitman NF, Vale BLM, ODF)

Upper Deschutes #34

75% public lands. Beginning at Bend; southwest on US Hwy 97 to Crescent; west on Klamath Co Rd 61 to Crescent Cr; southwest on Crescent Cr to State Hwy 58; northwest on Hwy 58 to Pacific Crest Trail; north on Pacific Crest Trail to US Hwy 242; east on Hwy 242 to Sisters; east on State Hwy 126 to Redmond; southwest on US Hwy 97 to Bend, point of beginning. (Maps: Deschutes NF)

Wagontire #73

85% public lands. Begin- ning on US Hwy 20, 2-1/2 mi east of Millican; southeast on Hwy 20 to US Hwy 395; southwest on Hwy 395 to State Hwy 31 at Valley Falls; northwest on Hwy 31 to Lk Co Rd 5-14F, 9 mi east of Silver Lk; northeast on Lk Co Rd 5-14F to Lk Co Rd 5-14 at Christmas Valley; east 2 mi on Lk Co Rd 5-14 to junction with Lk Co Rd 5-14C, 2 mi east of Christmas Valley; north and northeast on Lk Co Rd 5-14C to junction with Lk Co Rd 5-14D; continue north on Lk Co Rd 5-14C to intersection of Lk Co Rd 5-12B; west on Lk Co Rd 5-12B to Junction of Lk Co Rd 5-12D; north on Lk Co Rd 5-12D past Janes Well and Dickerson Well to Hwy 20, point of beginning. (Maps: Lakeview / Prineville/Vale BLM)

Walla Walla #55

33% public lands. Beginning at Weston; north on State Hwy 11 to Oregon-Washington state line; east on state line to FR 64; southwest on 64 to Tollgate; northwest on State Hwy 204 to Weston, point of beginning. (Only specific hunts include Mill Cr Watershed.) (Maps: Umatilla NF, Vale BLM, ODF)

Warner #74

70% public lands. Beginning at Lakeview; northeast on US Hwy 395 to Fort Bidwell-Warner Valley Rd north of Abert Lk; south on Fort Bidwell-Warner Valley Rd through Plush and Adel to Oregon-California state line; west on state line to Hwy 395; north on Hwy 395 to Lakeview, point of beginning. (Maps: Fremont NF, Lakeview BLM)

Wenaha #56

70% public lands. Beginning at Troy; southwest on Grande Ronde Rvr to Elgin; northwest on State Hwy 204 to Tollgate; northeast on FR 64 to Oregon-Washington state line; east on state line to Grande Ronde Rvr; southwest on Grande Ronde Rvr to Troy, point of beginning. (Maps: Umatilla NF, ODF)

Whitehorse #68

90% public lands. Beginning at Follyfarm; southeast on State Hwy 78 to US Hwy 95; northeast on Hwy 95 to Jordan Valley; east on Jordan Valley-Silver City Rd to Oregon-Idaho state line; south on Oregon-Idaho state line to the Oregon-Nevada state line; west on the Oregon-Nevada state line to Denio; northeast on Co Rd 201 through Fields and Andrews to Follyfarm, point of beginning. (Maps: Burns/ Vale BLM)

White Rvr #41

43% public lands. Beginning at The Dalles; east on Columbia Rvr to US Hwy 197; south on Hwy 197 to Deschutes Rvr at Maupin; south on Deschutes Rvr to north boundary of Warm Springs Tribal Reservation boundary; west on northern Warm Springs Tribal Reservation boundary (McQuinn Strip line) to Hwy 216 and Hwy 26; northwest on Hwy 26 to Hwy 35; northeast on Hwy 35 to Hood Rvr; east on Columbia Rvr to The Dalles; point of beginning. (The McQuinn Strip portion of White Rvr Unit and Warm Springs Tribal Reservation was closed to public hunting Sept. 21, 1992 until further notice). (Maps: Mt Hood NF, Prineville BLM)



Through cooperative agreement, motor vehicle use, including electric assisted bicycles, is limited to specific roads for dates and areas listed below. Maps of most areas will be available by Sept. We do not carry maps of areas that are easily plotted on forestry maps. Old maps should not be relied on because roads open to vehicles may change.

There are two methods of posting roads for motorized travel:

- 1. Negative marking in which closed roads are marked by signs, gates, berms, designated on maps, etc.
- 2. Positive marking in which open roads are marked by round green reflectors (areas below where round green reflectors are used are highlighted in green), orange carsonite posts, designated on maps, etc.

A TMA may use more than one method, for example TMAs with positive markings may also use signs for some situations, such as confusing intersections. No person shall shoot from or across a public Rd or railroad right-of-way, except that persons legally hunting on closed Rds within Cooperative Travel Management Areas (TMAs) are not violating current prohibitions on shooting from or across a public Rd. The same is true for other Rds closed to use of motor vehicles by the public (See WA Regs. pages 83-86). There are additional travel management programs being implemented by other public agencies and private landowners. ODFW has no information for Rd closures not listed on these pages. Hunters need to contact the land management agency or landowner to determine the extent of such closures before going hunting.

^{*} Signifies TMAs that have maps.

	COOPERATIVE TRAVEL MANAGEMENT AREAS				
AREA#	UNIT(S)	CLOSURE NAME	EFFECTIVE PERIOD	LOCATION	
10A*	Saddle Mt, Scappoose, Trask and Wilson	N Coast Access Area	3 days prior to the opening of archery season through close of all bull elk rifle seasons. Access may be closed during extreme fire danger.	All gated, posted and/or barrier closed Rds within Saddle Mt, Scappoose, Trask and Wilson units. Cooperators require: day use only on private lands, no ATV use on private and designated state lands, no vehicle may block any Rd or gate.	
14A*	Trask	Upper Tualatin-Trask	3 days prior to the opening of buck deer rifle season through the close of all bull elk rifle seasons	60 sq mi in Townships 1S and 1 & 2N, Ranges 5 & 6W.	
17A*	Stott Mt-Alsea	Stott Mt-N Alsea	1 day prior to opening of archery season through the close of all bull elk rifle seasons. Access may be closed during extreme fire danger.	All gated, posted and/or barrier closed Rds within the Alsea Unit north of US Hwy 20 and west of State Hwy 223 (Kings Valley Hwy); and in the Stott Mt Unit. Cooperators require: day use only on private lands, no ATV use on private and designated state lands, no vehicle may block any Rd or gate.	
17B*	Trask, Stott, Alsea	Hancock Forest Management NW TMA	Year Round. Motorized Vehicle access only on green dot posted roads, except during fire levels 3, 4, or active logging operations. Walk in only at fire level 3. No public access at fire level 4.	Hancock Forest Management Lands in the Trask, Stott Mt, and Alsea units. Day use only, no ATV use, no camping on private lands, no vehicle may block any Rd or gate, no fires.	
18A	Alsea	Mid-Coast	Permanent	Open Rds in the Siuslaw NF lands south of US Hwy 20 and north of State Hwy 126 are designated on the Siuslaw NF Motor Vehicle Use Map. However, additional Rds may be posted as closed as part of the Cooperative TMA or for administrative purposes.	
19A	McKenzie	Smith Ridge	Permanent	8 sq mi in Townships 13 & 14S, Ranges 6 & 7E.	
19B	McKenzie	Chucksney Mt	Permanent Permanent	2 sq mi in Township 19S, Range 5-1/2E.	
19C 19D	McKenzie McKenzie	Skookum Flat Scott Cr	Permanent Permanent	8 sq mi in Townships 19 & 20S, Range 6E. 51 sq mi in Townships 14, 15 and 16S, Ranges 6 & 7E. Individual gated, barricaded and posted Rds. Refer to informational signs as you enter area.	
19E*	McKenzie	Wendling TMA	Operational from the opening of the Western Oregon General Deer Rifle Season until two days after the season closes. Motorized vehicle access on roads posted with orange carsonite posts, except closed to all access during IFPL level 3 or above, and active operations areas.	Giustina Land and Timber and Giustina Resources properties located in the McKenzie WMU in the Tree Farm, Gate Creek, and Mt Hagen blocks. Day use only, no OHV use, no camping, no vehicle may block any road or gate, and no fires allowed.	
24A*	Tioga	Coos Mountain Access Area	Permanent	Approx. 89 sq mi in Unit 24 and Townships 25, 26 & 27S, Ranges 9, 10 & 11W.	

COOPERATIVE TRAVEL MANAGEMENT AREAS

AREA# UNIT(S) CLOSURE NAME EFFECTIVE PERIOD LOCATION	
30A* Rogue, Dixon Upper Rogue Gascade elk season through the close of general Cascade elk season Rogue, Dixon, Evans Cr Jackson Jacks	
Sugar Street Suga	Cascades Ranger
Fort Rock Interstate, Keno, Klamath Falls, Rogue, Silver Lake, Sprague 32A Klamath Goodlow Mt 33A Sprague 32A Sprague 32A Sprague 32B Klamath Sprague 32B Klamath Sprague 32C Sun Cr 32B Sun Cr 32B Sprague 32B Sun Cr 32B Sprague 32B Sprague 32B Sprague 32B Sun Cr 32B Sprague 32B Sprague 32B Sprague 32B Sprague 32B Sprague 32B Sprague 33B Sprague 34B Sprague 35D Sprague 35D Sprague 36B Sprague 37B Sprague 37B Sprague 38B Sprague 39B Sprague 30B Sprague 31B Sprague 31B Sprague 31B Sprague 32B Sprague 32B Sprague 33B Sprague 34B Sprague 35D Sprague 35D Sprague 36B Sprague 37B Sprague 36B Sprague 37B Sprague 37B Sprague 37B Sprague 38B Sprague 39B Sprague 30B Sprague 30B Sprague 30B Sprague 31B Sprague 31B Sprague 31B Sprague 31B Sprague 32B Sprague 32B Sprague 33B Sprague 34B Sprague 35D Sprague 35D Sprague 35D Sprague 35D Sprague 36B Sprague 37B Sprague 38B Sprague 37B Sprague 37B Sprague 37B Sprague 37B Sprague 3	
Interstate, Keno, Klamath Falls, Rogue, Silver Lake, Sprague 32A Klamath Lower Klamath Hills 32B Klamath Goodlow Mt 33A Sprague 32A Valuina 32B Fox Butte 32B Fox Butte	ges 4, 5 & 6E.
32B Klamath Goodlow Mt Dec. 1 - Mar. 31 17 sq mi in Townships 38 & 39S, Range 33A Sprague Sun Cr Nov. 1 - June 30 14 sq mi in Township 32S, Ranges 6 & 7 35A* Paulina Fox Butte Susson through the close of the controlled buck deer rifle season through the close of the controlled buck deer season 55C* Paulina Spring Butte Permanent Spring Butte Permanent 30 sq mi in Townships 23 & 24S, Range 11 E. 37A* Ochoco Rager South Boundary Permanent 47 sq mi Ochoco NF land Paulina District. 32B Klamath Goodlow Mt Dec. 1 - Mar. 31 17 sq mi in Townships 38 & 39S, Range 6 & 7 3 days prior to opening of controlled buck deer season 14, 15, & 16E. 35B* Paulina Spring Butte Permanent 30 sq mi in Townships 23 & 24S, Range 11 E. 3 days prior to opening of controlled buck deer rifle season through the close of the Rocky Mt bull elk second season 47 sq mi Ochoco NF land Paulina District. 47 sq mi Ochoco National Forest along boundary of the Lookout Mountain Ra Townships 15 and 16S; Ranges 20, 21 ard 143A Biggs Lower Deschutes Permanent 28 sq mi along lower 37 mi of Deschute	lls, Sprague, Units within the
Sun Cr Nov. 1 - June 30 3 days prior to opening of controlled buck deer rifle season through the close of the controlled buck deer season 35A* Paulina Fox Butte	
35A* Paulina Fox Butte 3 days prior to opening of controlled buck deer rifle season through the close of the controlled buck deer season 35B* Paulina Timbers Permanent Permanent 30 sq mi in Townships 20, 21, 22, 23, 8 14, 15, & 16E. 25 sq mi in Townships 23 & 24S, Range 35C* Paulina Spring Butte Permanent 30 sq mi in Townships 23 & 24S, Range 11 E. 3 days prior to opening of controlled buck deer rifle season through the close of the Rocky Mt bull elk second season Rager Ochoco Rager South Boundary Permanent South Boundary Permanent Permanent 210 sq mi in Townships 20, 21, 22, 23, 8 14, 15, & 16E. 25 sq mi in Townships 23 & 24S, Range 11 E. 36 sq mi in Townships 23 & 24S, Range 11 E. 37A* Ochoco Rager Ar sq mi Ochoco National Forest along boundary of the Lookout Mountain Ra Townships 15 and 16S; Ranges 20, 21 ar 28 sq mi along lower 37 mi of Deschute	ges 12 & 13E.
35A*PaulinaFox Buttebuck deer rifle season through the close of the controlled buck deer season210 sq min Hownships 20, 21, 22, 23, 8 14, 15, & 16E.35B*PaulinaTimbersPermanent25 sq mi in Townships 23 & 24S, Range35C*PaulinaSpring ButtePermanent30 sq mi in Township 23S, Range 11 E.37A*OchocoRager3 days prior to opening of controlled buck deer rifle season through the close of the Rocky Mt bull elk second season352 sq mi. All Ochoco NF land Paulina District.37B*OchocoSouth Boundary47 sq mi Ochoco National Forest along boundary of the Lookout Mountain Ra Townships 15 and 16S; Ranges 20, 21 ar43ABiggsLower DeschutesPermanent28 sq mi along lower 37 mi of Deschute	₹ 7-1/2E.
35C* Paulina Spring Butte Permanent 30 sq mi in Township 23S, Range 11 E. 37A* Ochoco Rager South Boundary Permanent 30 sq mi in Township 23S, Range 11 E. 37A* Ochoco Rager South Boundary Permanent 352 sq mi. All Ochoco NF land Paulina District. 47 sq mi Ochoco National Forest along boundary of the Lookout Mountain Ra Townships 15 and 16S; Ranges 20, 21 ard 28 sq mi along lower 37 mi of Deschutes	, & 24S, Ranges
37A* Ochoco Rager 3 days prior to opening of controlled buck deer rifle season through the close of the Rocky Mt bull elk second season 37B* Ochoco South Boundary Permanent 352 sq mi. All Ochoco NF land Paulina District. 47 sq mi Ochoco National Forest along boundary of the Lookout Mountain Ra Townships 15 and 16S; Ranges 20, 21 ard 28 sq mi along lower 37 mi of Deschutes	ges 9 & 10E.
37A* Ochoco Rager buck deer rifle season through the close of the Rocky Mt bull elk second season 37B* Ochoco South Boundary Permanent Permanent Biggs Lower Deschutes Permanent District. 47 sq mi Ochoco National Forest along boundary of the Lookout Mountain Ra Townships 15 and 16S; Ranges 20, 21 ard 28 sq mi along lower 37 mi of Deschute	Ξ.
37B* Ochoco South Boundary Permanent boundary of the Lookout Mountain Ra Townships 15 and 16S; Ranges 20, 21 ar 28 sq mi along lower 37 mi of Deschutes	na Ranger
	Ranger District.
County access Rd to Kloan.	tes Rvr except
3 days prior to opening of archery deer and elk season through the close of controlled buck deer rifle season and 3 days prior to opening of controlled Rocky Mt bull elk first season through close of Rocky Mt bull elk second season. 3 days prior to opening of archery deer and elk season through the close of controlled Buck deer rifle season and 3 days prior to opening of controlled Rocky Mt bull elk first season through close of Rocky Mt bull elk second season.	& 17S, Ranges
3 days prior to opening of controlled buck deer rifle season through the close of controlled buck deer rifle season and 3 days prior to opening of controlled Rocky Mt bull elk first season through close of Rocky Mt bull elk second season 3 days prior to opening of controlled Buck deer rifle season and 3 days prior to opening of controlled Rocky Mt bull elk first season through close of Rocky Mt bull elk second season	Ranges 31, 32, &
49A Ukiah Meacham 3 days prior to opening of archery season through May 31 Approx. 41 sq. mi in Units 49, 52, and 5 1 & 2S, Township 1N, Ranges 34, 35, and 5	
3 days prior to opening of controlled 51A* Sumpter Dark Canyon Dark Canyon 20 sq mi in Townships 11 & 12S, Range of the last elk season	ges 40 & 41E.
51B* Sumpter Patrick Cr 3 days prior to opening of controlled buck deer season through the close of the last elk season and May 1 through June 30 8 sq mi in Townships 10 & 11S, Ranges	es 35-1/2 & 36E.
3 days prior to the opening of the general deer and elk archery season through the close of Rocky Mt bull elk second season. 3 days prior to the opening of the general deer and elk archery season through the close of Rocky Mt bull elk second season.	≿ 38E.

	COOLERATIVE TRAVEL MANAGEMENT AIREAS				
AREA#	UNIT(S)	CLOSURE NAME	EFFECTIVE PERIOD	LOCATION	
52B*	Starkey	Trail Cr	3 days prior to opening of Rocky Mt bull elk first season through close of Rocky Mt bull elk second season	29 sq mi in Townships 6 & 7S, Ranges 35-1/2 & 36E.	
52C*	Starkey	Indian Cr-Gorham Butte	See 52A	24 sq mi in Townships 6 & 7S, Ranges 36 & 37E.	
52D*	Starkey	Starkey Exp Forest Enclosure	Permanent	40 sq mi in Townships 3 & 4S, Range 34E.	
52E*	Starkey	Dry Beaver-Ladd Canyon	Permanent	125 sq mi in Townships 4, 5, & 6S, Ranges 35, 36, 37, & 38E.	
53A	Catherine Cr	Hall Ranch	3 days prior to the opening of Rocky Mt bull elk first season through Apr. 30	3 sq mi in Township 5S, Range 41E.	
53B*	Catherine Cr	Little Catherine Cr	3 days prior to opening of archery season through May 31	22 sq mi in Townships 3, 4 & 5S, Ranges 40 & 41E.	
56A	Walla Walla, Wenaha, Mt Emily	Walla Walla, Wenaha, Mt Emily	Permanent	All gated, posted and closed Rds in Walla Walla Ranger District of Umatilla NF.	
57A*	Sled Springs	Noregaard	3 days prior to opening of archery season through May 31	175 sq mi in west one-third of Sled Springs WMU	
57B*	Sled Springs	Shamrock	3 days prior to opening of archery season through May 31	20 sq mi in Township 4N, Range 44E.	
57C*	Sled Springs	Whiskey Cr	3 days prior to opening of archery season through May 31	45 sq. mi. in Townships 2 & 3N, Ranges 43, 44, & 45E.	
58A	Chesnimnus	Chesnimnus	3 days prior to 1st Chesnimnus rifle bull season through end of the 2nd Chesnimnus rifle bull season	That part of Chesnimnus Unit in Wallowa-Whitman NF.	
58B*	Chesnimnus	Cemetery Ridge Ridge Rd	Permanent	Cemetery Ridge Rd north of the south boundary of Section 4, Township 3N, Range 48E.	
58C*	Chesnimnus	Wildhorse Ridge- Teepee Butte*	3 days prior to opening of archery season through end of elk rifle season	Posted and gated Rds N of 46 Rd in Chesnimnus Unit closed.	
58D	Chesnimnus, Imnaha, Snake Rvr, Pine Cr	Hells Canyon National Recreation Area	Permanent	Those parts of Chesnimnus, Imnaha, Snake Rvr & Pine Cr units in Wallowa and Baker counties that are closed by the Hells Canyon National Recreation Area.	
59A	Snake River	Lord Flat Trail (#1774)	3 days prior to opening of archery season through the end of all elk rifle seasons	15~mi of Rd in Townships $1S$, $1~&~2N,$ Ranges $49~&~50E.$	
59B	Snake River	PO Saddle Rd	3 days prior to opening of archery season through June 15th	3 mi of Rd in Townships 3 & 4S, Range 48E.	
61A*	Imnaha	Grouse-Lick Crs	3 days prior to opening of Rocky Mt bull elk first season through close of Rocky Mt bull elk second season	100 sq mi in Townships 2, 3, 4, & 5S, Ranges 46, 47, & 48E.	
61B	Imnaha	Clear Lake Ridge	3 days prior to opening of archery season through Dec. 1	5 sq mi in Township 2S, Range 47E, Sec. 3 & 4 and Township 1S, Range 47E, Sec. 28, 15, 33, 34, & 22.	
62A*	Pine Cr, Keating	Mehlhorn	Permanent	26 sq mi in Township 6S, Ranges 45 & 46E.	
62B*	Pine Cr	Lake Fork-Dutchman	3 days prior to opening of archery season to end of all elk rifle seasons and from May 1 to July 1	42 sq mi in Township 6 & 7S, Ranges 46 & 47E.	
62C*	Pine Cr	Okanogan-Fish	3 days prior to opening of buck deer rifle season to end of all elk rifle seasons and from May 1 to July 1	20 sq mi in Townships 6 & 7S, Ranges 46 & 47E.	
63A*	Keating	Summit Point	Permanent	14 sq mi in Townships 6 & 7S, Ranges 44 & 45E.	
63B*	Keating	Eagle Cr	Dec. 1 - Apr. 15 3 days prior to opening of controlled buck deer rifle season through the close of controlled buck deer rifle	17 sq mi in Townships 7 & 8S, Ranges 44 and 45E. 46 sq mi in Townships 16, 17, & 18S, Ranges 32-1/2,	
66A*	Malheur Rvr	Conroy-Cliff	season and 3 days prior to opening of controlled Rocky Mt bull elk first season through close of Rocky Mt bull elk second season	34, & 35E.	

COOPERATIVE TRAVEL MANAGEMENT AREAS

AREA#	UNIT(S)	CLOSURE NAME	EFFECTIVE PERIOD	LOCATION
66B*	Malheur Rvr	Devine Ridge-Rattlesnake	See 66A effective period	59 sq mi in Townships 20 & 21S, Ranges 31, 32, & 32-1/2E.
72A*	Silvies	Dairy C	See 66A effective period	98 sq mi in Townships 19, 20, 21, & 22S, Ranges 24, 25, & 26E.
72B*	Silvies	Burnt Cabin	See 66A effective period	22 sq mi in Townships 18 & 19S, Ranges 26 & 27E.
77A*	Fort Rock	Walker Rim	3 days prior to opening of controlled buck deer season through the close of controlled buck deer season	113 sq mi in Townships 24, 25, & 26S, Ranges 8, 9, & 10E.
77C	Fort Rock	Sugarpine Mt	Permanent	40 sq mi in Township 28, Ranges 9 & 10E.

ACCESS AND HABITAT "WELCOME TO HUNT", "ACCESS AREA" REGULATIONS

The Department, through the Access and Habitat (A&H) Program, provides hunting access to approximately 35 "Access Areas" on private land.

In Access Areas funded by the Access and Habitat Program that are Welcome to Hunt, hunters are required to follow the area regulations printed on the map produced by the Oregon Department of Fish and Wildlife for each Access Area. Specific regulations for each Access Area can be found through the Oregon Hunting Map at: http://www.oregonhuntingmap.com.

Maps are also available in map boxes at TMA entrances, local District ODFW offices, and at ODFW HQ in Salem.

Natural Resources Conservation Service (NRCS) grant provides access to 250,000 acres of Northeast Oregon timberlands. Access & Habitat license dollars along with funds from the NRCS are providing year round public access to 250,000 acres of private timberlands managed by Hancock Forest Management in northeast Oregon. The purpose of the NRCS Voluntary Public Access and Habitat Incentive Program grant, funded by the 2014 Farm Bill, is to encourage owners and operators of privately –held farm, ranch and forest land to voluntary make that land available for access to the public for wildlife dependent recreation including hunting, fishing and wildlife viewing.

WILDLIFE TRANSFER RECORD

When a game mammal or part thereof is transferred to the possession of another person, a written record (use form below) describing the game mammal or part being transferred indicating the name and address of the person who tagged the animal shall accompany such transfer and shall remain with such game mammal or part so long as the same is preserved.

Hunter/Person Transferring Wildlife:

Name:	_ Address:		
Phone:	_Date of Birth:		
Tag Purchase Date and Time for paper tags: _		Confirmation Number for electronic tags:	
WMU:	_Harvest Date:		
Signature:			
		☐ Entire carcass ☐ Parts List Parts	
Transferred to:			
Name:	_Address:		
Phone:			

REGULATIONS FOR WILDLIFE AREAS, REFUGES AND SPECIAL AREAS

		WILDLIFE AREAS, REFUGES AND SPECIAL AREAS
UNIT(S)	AREA NAME	REGULATION
10, 12	Jewell Meadows WA (Clatsop Co)	All areas posted as "Refuge" are closed to public entry. The Beneke Tract is open to hunting only during game mammal and game bird seasons. Posted portions of the Beneke tract are closed to public entry during any open Saddle Mt Unit elk season except for black-tailed deer hunting only during the general western Oregon rifle season with a valid unused tag. The Humbug Tract is open to hunting only during game mammal and game bird seasons. It is unlawful to shoot firearms and bows from or across open fields during any open Wilson Unit elk season. ODFW parking permit is required (see page 86 for more information).
11	Sauvie Island WA (Multnomah and Columbia Cos)	Open to archery hunting for black-tailed deer Aug. 24 - Sept. 22, except Oak Island (Multnomah-Columbia Co) is closed to deer hunting and Sturgeon Lk Refuge is closed to all hunting. Rabbit hunting is allowed in the North Unit only during Sept. 1 – Jan. 31, 2020. Free daily hunt permits are required and are available at self-service check stations located at Sauvie Island WA headquarters, Willow Bar parking lot off Reeder Rd and North Unit parking lot. Hunters must check in and out daily. Closed to hunting for furbearers, predators, unprotected and protected wildlife (except black-tailed deer, rabbit, crow, Eurasian collared dove and game birds. Use of rifles, handguns and crossbows prohibited at all times. ODFW parking permit is required (see page 86 for more information).
12	Gods Valley WA (Clatsop Co)	Vehicles restricted to travel on county roads.
14, 17	Cascade Head - Lincoln City Area (Lincoln-Tillamook Cos) (Portions of Stott Mt and Trask units)	The Cascade Head - Lincoln City Area is closed to hunting with centerfire rifles, muzzleloaders, or handguns. Hunting is restricted to archery and shotguns only during authorized seasons, except for department approved emergency hunts. Hunters using shotguns for elk shall use slugs (single projectile) only. Area boundary: Beginning at Pacific Ocean and Siletz River mouth, east along the north of shoreline of the Siletz Rvr to Drift Cr Rd (milepost 1 on Hwy 229); north on Drift Cr Rd to Anderson Cr Rd; north on Anderson Cr Rd to Schooner Cr Rd; west on Schooner Cr Rd to Forest Rd 2200; north and east on FR 2200 to FR 1726; west on FR 1726 to FR 2100; northeast on FR 2100 to the powerline crossing; north along the powerline to State Hwy 18; west on Hwy 18 to Old Scenic Hwy 101; north on Old Scenic Hwy 101 to Three Rocks Rd; west on Three Rocks Rd to US Hwy 101; north on Hwy 101 to FR 1861; west on FR 1861 to Harts Cove trailhead; west on Harts Cove trail to the Pacific Ocean; south along the coastline to the Siletz River, point of beginning.
15	E.E. Wilson WA (Benton Co)	Open to big game hunting during authorized seasons, except closed to archery deer hunting when youth pheasant hunts are in progress. (See current Oregon Game Bird Regulations.) Rabbit hunting is permitted from Nov. 1 through Feb. 28. Hunting by permit only. Permits are available at self-service stations located on the area. Hunters must check in and out daily. Use of rifles, handguns and crossbows prohibited at all times. The possession or use of shot other than federally-approved non-toxic shot is prohibited. Non-toxic shot restrictions do not apply to big game hunting. ODFW parking permit is required (see page 86 for more information).
15, 20	Fern Ridge WA (Lane Co)	Open to big game hunting during authorized seasons (see current Oregon Game Bird Regulations). Free daily hunting permits are required for all units and are available at self-service stations located at area access points. Hunters must check in and out daily. Hunters limited to muzzleloaders, shotguns and archery equipment only; discharging rifles and handguns prohibited. ODFW parking permit is required (see page 86 for more information).
15	William Finley NWR (Benton Co)	All hunters must obtain a refuge permit and check in and out daily. Information about deer and elk hunting locations, seasons, weapon restrictions, and applications instructions are available at the refuge office at 541-757-7236, or on their website.
15	Willamette Rvr Greenway	Hunting is permitted with shotguns or bows and arrows only, during authorized seasons on Willamette Rvr Corridor Greenway parcels, except in those parcels where hunting is prohibited.
15	Government Island State Recreation Area (Multnomah Co)	Oregon Parks and Recreation Department prohibits trespass above mean high water mark on their ownerships. Discharge of rifles, handguns, shotguns with slugs or buckshot, and bows is prohibited.
16	Sandy Rvr Delta (Multnomah Co)	This area, bounded by the Sandy Rvr on the west, I-84 on the south and Columbia Rvr on the north is owned and managed by the USFS. The area is closed to all hunting, except the portion of the area north and east of the BPA powerline is open to waterfowl hunting with shotgun only. Lands below the mean high water line of the Columbia Rvr or Sandy Rvr are not affected by this regulation.
18	Tami Wagner WA (Lincoln Co) Dunes National	Open for wilidlife-oriented public use unless otherwise excluded or restricted by the following rules: discharge of any firearm is prohibited except as authorized during game bird and game mammal seasons. Camping is prohibited except by ODFW access permit. Unauthorized motor vehicle use is prohibited. Phone 541-867-4741. Use of rifles and handguns prohibited for all hunting in that part of Siuslaw Unit west of Hwy 101 and north of
20	Dunes National	Ose of times and natinguits promotice for all numbing in that part of siusiaw Only west of they for and not in of

Recreation Area

Tahkenitch Cr.

REGULATIONS FOR WILDLIFE AREAS, REFUGES AND SPECIAL AREAS

WILDLIFE AREAS, REFUGES AND SPECIAL AREAS

North Bank Habitat			WILDLII L AKLAS, KLI UULS AND SI LCIAL AKLAS
North Bank Habitat 21, 23 Angement Area (Dunning Ranch Area) (Douglas Co) Dean Cr Elk Viewing Area (Douglas Co) Dean Cr Elk Viewing Area (Douglas Co) Area (Douglas Co) South Slough National Area (Douglas Co) South Slough National South Slough National South Slough National South Slough National South Slough National Coage Revery 25, 26, 27 Coquille Valley WA Coquille Valley WA Coquille Valley WA South Slough National	UNIT(S)	AREA NAME	REGULATION
Dean Cr Elk Viewing Area (Douglas Co) South Slough National Estuarine Reserve South Slough National Estuarine Reserve 25. 26, 27 Zouth Slough National Estuarine Reserve 26. 27 Zouth Slough National Estuarine Reserve 27 Zouth Slough National Estuarine Reserve Zouth Slough National State of the State	21, 23	Management Area (Dunning Ranch	area by hunters possessing a controlled hunt tag for the area. Elk hunting will be allowed for hunters who possess a valid NBHMA controlled hunt tag in addition to a valid elk tag. All BLM lands located in T25S, R5W, Sections 35, 36; T26S, R5W, Sections 1, 2, 11, 12, 13, 14; T25S, R4W, Sections 31,32, 33; T26S, R4W, Sections 4, 5, 6, 7, 8, 18 (6,500 acres located approximately 8 mi northeast of Roseburg). The use of bait for
Estuarine Reserve 25, 26, 27 25, 26, 27 25, 26, Rogue Rvr Area 26 27 27 28 29 20 20 20 20 20 20 20 20 20	24		All Bureau of Land Management lands within or adjacent to T22S, R11W (including Spruce Reach Island located adjacent to Hwy 38 and between the outlets of Koapke and Hinsdale Sloughs) are closed to hunting. Also, other lands located with in the following boundary are closed to hunting during all deer and elk seasons that pertain to this area: Beginning at the intersection of Schofield Rd. and Hwy 38, south on Schofield Rd. to it's intersection with Hakki Ridge Rd., east on Hakki Ridge Rd. to the crest of Hakki Ridge, east along the crest of Hakki Ridge to it's intersection with the BLM boundary located in T22S, R11W, Section 4, easterly
1.4 mi of Rogue Rvr Area 1.4 mi of Rogue Rvr in the wild rvr section from Grave Cr downstream to Watson Cr is closed to all hunting except during authorized seasons. Free daily hunting/access permit required and must be possessed at all times by users and must be completed and returned at end of day. Discharging of firearms is prohibited except as authorized during game bird and game mammal seasons. All dogs must be on a leash except when used in the pursuit or retrieval of game during authorized game bird seasons or by access permit issued by ODFW. No person shall possesses or use any shot other than federally-approved nontoxic shot at any time, except for big game huntres using buckshot or slugs. Discharge of firearms into, from or across Safety Zones is prohibited. Posted refuges are closed to public access except to retrievel awfully taken wildlife during authorized dunting seasons, or by access permit issued by ODFW. Camping and/or open fires are prohibited. Pomman WA (Jackson Co)	25		
and returned at end of day. Discharging of firearms is prohibited except as authorized during game bird and game mammal seasons. All dogs must be on a leash except when used in the pursuit or retrieval of game during authorized game bird seasons or by access permit issued by ODFW. No person shall possess or use any shot other than federally-approved nontoxic shot at any time, except for big game hunters using buckshot or slugs. Discharge of firearms into, from or across Safety Zones is optibited. 28 Oregon Caves National Monument and Preserve 29 Denman WA (Jackson Co) 30 Elman WA (Jackson Co) 31 Klamath WA (Klamath Co) 32 Lost Rv Winter Range 33 Bear Valley NWR (Rlamath Co) 34 Closed to all public entry except walk-in deer hunting prior to Nov. 1. Closed to all motor vehicle use Poc. 1 - Apr. 15. 50 sq. mi. in T395, R11, 11-1/2 and 12E. 31 Closed to all motor vehicle use Dec. 1 - Apr. 15. 50 sq. mi. in T39, 40 and 41S, R12 and 13E. 32 Close thuse Co) 33 Prineville Reservoir WA (Crook Co.) 34 Prineville Reservoir WA (Crook Co.) 35 Aborda Prineville Reservoir WA (Crook Co.) 36 Cabin Lake-Silver Lake Winter Range 37 Prineville Reservoir WA (Crook Co.) 38 Rimrock Springs WA 39 Rimrock Springs WA 30 Returned Springs WA 30 Returned Springs WA 30 Returned Springs WA 30 Returned Springs WA 31 Metolius Wildlife Refuge (Deschutes Co.) 32 Close to all hunting. injuring, taking, killing, or destroying any wild bird or mammal on public land is prohibited within the rim of Newberry Crater in: T21S, R12E; T22S R12E; T21S, R13E; T22S, R13E (approximately 15 sq mi). 35 Aborda Prineville Reservoir WA (Crook Co.) 36 Cabin Lake-Silver Lake Winter Range 37 Prineville Reservoir WA (Crook Co.) 38 Prineville Reservoir WA (Crook Co.) 39 Prineville Reservoir WA (Crook Co.) 40 Prineville Reservoir WA (Crook Co.) 41 Public Approximately (See Page 86 for more information). 42 Prineville Reservoir WA (Crook Co.) 43 Prineville Reservoir WA (Crook Co.) 44 Prineville Reservoir WA (Crook Co.) 45 Prineville Reser		Rogue Rvr Area	1/4 mi of Rogue Rvr in the wild rvr section from Grave Cr downstream to Watson Cr is closed to all hunting
National Monument and Preserve Denman WA (Jackson Co) Riamath WA (Klamath Co) Bear Valley NWR (Klamath Co) Lost Rvr Winter Range Tumalo Winter Range Newberry Crater Wildlife Refuge (Deschutes Co) Prineville Reservoir WA (Crook Co.) Time Walter Range Sabara (Preserve Wildlife Refuge (Deschutes Co.) Cabin Lake-Silver Lake Winter Range Rimrock Springs WA Short Day (Done of the Miller) (Done to public access and hunting of big game and game bird seasons. The use of rifles and handguns prohibited at all times. All hunters must check in and out daily at self-service check stations located at area access points. ODFW parking permit is required (see page 86 for more information). Riller Island Unit is closed to all big game hunting. ODFW parking permit is required (see page 86 for more information). Closed to all public entry except walk-in deer hunting prior to Nov. 1. Closed to all motor vehicle use year round. 6 sq. mi. in T40s, R7 and 8E. Closed to all motor vehicle use Dec. 1 - Apr. 15. 6 sq mi in T39S, R11, 11-1/2 and 12E. Closed to all motor vehicle use Nov. 1 - Apr. 15. 50 sq. mi. in T39S, R11, 11-1/2 and 12E. Closed to all deer and elk hunting. Restricted motor vehicle use Dec. 1 - Mar. 31. 125 sq mi in T15, 16, 17, 18 and 19S, R10, 11E. All hunting, injuring, taking, killing, or destroying any wild bird or mammal on public land is prohibited within the rim of Newberry Crater in: T21S, R12E; T22S R12E; T21S, R13E; T22S, R13E (approximately 15 sq mi). Open to public access and hunting of big game and game birds during authorized seasons. Motorized vehicle travel is restricted to designated open roads. This area is closed to motorized vehicle access from Nov. 15 or Dec. 1 as posted at each gate through April 15 annually. That part of the Ochoco and Maury Unit as follows: 5 square miles in Township 16S, Range 17E. Restricted motor vehicle use Dec. 1 - Mar. 31. 342 sq mi in T23, 24, 25, 26, 27, 28 and 29S, R11, 12, 14, 15 and 16E. Closed to all hunting, injuring, taking, killing, or destroyi	25		and returned at end of day. Discharging of firearms is prohibited except as authorized during game bird and game mammal seasons. All dogs must be on a leash except when used in the pursuit or retrieval of game during authorized game bird seasons or by access permit issued by ODFW. No person shall possess or use any shot other than federally-approved nontoxic shot at any time, except for big game hunters using buckshot or slugs. Discharge of firearms into, from or across Safety Zones is prohibited. Posted refuges are closed to public access except to retrieve lawfully taken wildlife during authorized hunting seasons, or by access permit issued
Definition Wa (Jackson Co) Glackson Co	28	National Monument	hunting permitted in the original 480 National Monument. For maps and other information contact the
Klamath WA (Klamath Co) Miller Island Unit is closed to all big game hunting. ODFW parking permit is required (see page 86 for more information).	29		prohibited at all times. All hunters must check in and out daily at self-service check stations located at area
Klamath Co Found. 6 sq. mi. in T40S, R7 and 8E.	31		Miller Island Unit is closed to all big game hunting. ODFW parking permit is required (see page 86 for more
32 Bryant Mt 33, 77 Klamath Marsh NWR 34 Tumalo Winter Range 35 Newberry Crater Wildlife Refuge (Deschutes Co) 36,37 Prineville Reservoir WA (Crook Co.) 36,37 Cabin Lake-Silver Lake Winter Range 38 Rimrock Springs WA 39 Metolius Wildlife Range 39 Metolius Wildlife Refuge (Jefferson Co) 40	31		
33, 77 Klamath Marsh NWR 34 Tumalo Winter Range Newberry Crater Wildlife Refuge (Deschutes Co) Prineville Reservoir WA (Crook Co.) So, 76, 77 Lake Winter Range Rimrock Springs WA Rimrock Springs WA So, 76, 77 Lake Winter Range Rimrock Springs WA So, 76, 77 Lake Winter Range Rimrock Springs WA Solon Day Fossil Beds National Monument Metolius Wildlife Refuge (Jefferson Co) Metolius Wildlife Refuge (Jefferson Co) Klamath Marsh NWR Closed to all deer and elk hunting. Restricted motor vehicle use Dec. 1 - Mar. 31. 125 sq mi in T15, 16, 17, 18 and 19S, R10, 11E. All hunting, injuring, taking, killing, or destroying any wild bird or mammal on public land is prohibited within the rim of Newberry Crater in: T21S, R12E; T22S R12E; T21S, R13E; T22S, R13E (approximately 15 sq mi). Open to public access and hunting of big game and game birds during authorized seasons. Motorized vehicle travel is restricted to designated open roads. This area is closed to motorized vehicle access from Nov. 15 or Dec. 1 as posted at each gate through April 15 annually. That part of the Ochoco and Maury Unit as follows: 5 square miles in Township 16S, Range 17E. Restricted motor vehicle use Dec. 1 - Mar. 31. 342 sq mi in T23, 24, 25, 26, 27, 28 and 29S, R11, 12, 14, 15 and 16E. Closed to all hunting. Closed to all hunting and trapping. All hunting, injuring, taking, killing, or destroying any wild bird or mammal on public land is prohibited within T12 and 1713S, R9E, bounded by FR 1420 and 1419 on the west, FR 1400 on the south and east and FR 1420-400, Metolius Rvr and posted boundary from Metolius Rvr to Rd 1400 on the north. (36 CFR 261.58(v)). (approx. 5 sq mi)	32	Lost Rvr Winter Range	Closed to all motor vehicle use Dec. 1 - Apr. 15. 6 sq mi in T39S, R11, 11-1/2 and 12E.
Tumalo Winter Range Newberry Crater Wildlife Refuge (Deschutes Co) Prineville Reservoir WA (Crook Co.) Cabin Lake-Silver Lake Winter Range Restricted motor vehicle use Dec. 1 - Mar. 31. 125 sq mi in T15, 16, 17, 18 and 19S, R10, 11E. All hunting, injuring, taking, killing, or destroying any wild bird or mammal on public land is prohibited within the rim of Newberry Crater in: T21S, R12E; T22S R12E; T21S, R13E; T22S, R13E (approximately 15 sq mi). Open to public access and hunting of big game and game birds during authorized seasons. Motorized vehicle travel is restricted to designated open roads. This area is closed to motorized vehicle access from Nov. 15 or Dec. 1 as posted at each gate through April 15 annually. That part of the Ochoco and Maury Unit as follows: 5 square miles in Township 16S, Range 17E. Restricted motor vehicle use Dec. 1 - Mar. 31. 342 sq mi in T23, 24, 25, 26, 27, 28 and 29S, R11, 12, 14, 15 and 16E. Closed to all hunting. Closed to all hunting. Closed to all hunting, injuring, taking, killing, or destroying any wild bird or mammal on public land is prohibited within T12 and T13S, R9E, bounded by FR 1420 and 1419 on the west, FR 1400 on the south and east and FR 1420-400, Metolius Rvr and posted boundary from Metolius Rvr to Rd 1400 on the north. (36 CFR 261.58(v)). (approx. 5 sq mi)	32	Bryant Mt	Closed to all motor vehicle use Nov. 1 - Apr. 15. 50 sq. mi. in T39, 40 and 41S, R12 and 13E.
Newberry Crater Wildlife Refuge (Deschutes Co) All hunting, injuring, taking, killing, or destroying any wild bird or mammal on public land is prohibited within the rim of Newberry Crater in: T21S, R12E; T22S R12E; T21S, R13E; T22S, R13E (approximately 15 sq mi). Open to public access and hunting of big game and game birds during authorized seasons. Motorized vehicle travel is restricted to designated open roads. This area is closed to motorized vehicle access from Nov. 15 or Dec. 1 as posted at each gate through April 15 annually. That part of the Ochoco and Maury Unit as follows: 5 square miles in Township 16S, Range 17E. Restricted motor vehicle use Dec. 1 - Mar. 31. 342 sq mi in T23, 24, 25, 26, 27, 28 and 29S, R11, 12, 14, 15 and 16E. Refuge (Jefferson Co) All hunting, injuring, taking, killing, or destroying any wild bird or mammal on public land is prohibited within T12 and T13S, R9E, bounded by FR 1420 and 1419 on the west, FR 1400 on the south and east and FR 1420-400, Metolius Rvr and posted boundary from Metolius Rvr to Rd 1400 on the north. (36 CFR 261.58(v)). (approx. 5 sq mi)	33, 77	Klamath Marsh NWR	Closed to all deer and elk hunting.
Wildlife Refuge (Deschutes Co) Prineville Reservoir WA (Crook Co.) Prineville Reservoir WA (Crook Co.) State of the Ochoco and Maury Unit as follows: 5 square miles in Township 16S, Range 17E. Restricted motor vehicle use Dec. 1 - Mar. 31. 342 sq mi in T23, 24, 25, 26, 27, 28 and 29S, R11, 12, 14, 15 and 16E. Rimrock Springs WA Sa, 43, John Day Fossil Beds National Monument Metolius Wildlife Refuge (Jefferson Co) Weithin the rim of Newberry Crater in: T21S, R12E; T22S R12E; T21S, R13E; T22S, R13E (approximately 15 sq mi). Open to public access and hunting of big game and game birds during authorized seasons. Motorized vehicle access from Nov. 15 or Dec. 1 as posted at each gate through April 15 annually. That part of the Ochoco and Maury Unit as follows: 5 square miles in Township 16S, Range 17E. Restricted motor vehicle use Dec. 1 - Mar. 31. 342 sq mi in T23, 24, 25, 26, 27, 28 and 29S, R11, 12, 14, 15 and 16E. Closed to all hunting. Closed to all hunting and trapping. All hunting, injuring, taking, killing, or destroying any wild bird or mammal on public land is prohibited within T12 and T13S, R9E, bounded by FR 1420 and 1419 on the west, FR 1400 on the south and east and FR 1420-400, Metolius Rvr and posted boundary from Metolius Rvr to Rd 1400 on the north. (36 CFR 261.58(v)). (approx. 5 sq mi)	34	Tumalo Winter Range	•
Prineville Reservoir WA (Crook Co.) Prineville Reservoir WA (Crook Co.) That part of the Ochoco and Maury Unit as follows: 5 square miles in Township 16S, Range 17E. Restricted motor vehicle use Dec. 1 - Mar. 31. 342 sq mi in T23, 24, 25, 26, 27, 28 and 29S, R11, 12, 14, 15 and 16E. Rimrock Springs WA John Day Fossil Beds National Monument Metolius Wildlife Refuge (Jefferson Co) Metolius Wildlife Refuge (Jefferson Co) Have dis restricted to designated open roads. This area is closed to motorized vehicle access from Nov. 15 or Dec. 1 as posted at each gate through April 15 annually. That part of the Ochoco and Maury Unit as follows: 5 square miles in Township 16S, Range 17E. Restricted motor vehicle use Dec. 1 - Mar. 31. 342 sq mi in T23, 24, 25, 26, 27, 28 and 29S, R11, 12, 14, 15 and 16E. Closed to all hunting. Closed to all hunting and trapping. All hunting, injuring, taking, killing, or destroying any wild bird or mammal on public land is prohibited within T12 and T13S, R9E, bounded by FR 1420 and 1419 on the west, FR 1400 on the south and east and FR 1420-400, Metolius Rvr and posted boundary from Metolius Rvr to Rd 1400 on the north. (36 CFR 261.58(v)). (approx. 5 sq mi)	35	Wildlife Refuge	within the rim of Newberry Crater in: T21S, R12E; T22S R12E; T21S, R13E; T22S, R13E (approximately 15 sq mi).
35, 76, Cabin Lake-Silver Lake Winter Range 38 Rimrock Springs WA 38, 43, John Day Fossil Beds National Monument Metolius Wildlife Refuge (Jefferson Co) Restricted motor vehicle use Dec. 1 - Mar. 31. 342 sq mi in T23, 24, 25, 26, 27, 28 and 29S, R11, 12, 14, 15 and 16E. Closed to all hunting. Closed to all hunting and trapping. All hunting, injuring, taking, killing, or destroying any wild bird or mammal on public land is prohibited within T12 and T13S, R9E, bounded by FR 1420 and 1419 on the west, FR 1400 on the south and east and FR 1420-400, Metolius Rvr and posted boundary from Metolius Rvr to Rd 1400 on the north. (36 CFR 261.58(v)). (approx. 5 sq mi)	36,37		travel is restricted to designated open roads. This area is closed to motorized vehicle access from Nov. 15 or
38, 43, John Day Fossil Beds National Monument Metolius Wildlife Refuge (Jefferson Co) All hunting, injuring, taking, killing, or destroying any wild bird or mammal on public land is prohibited within T12 and T13S, R9E, bounded by FR 1420 and 1419 on the west, FR 1400 on the south and east and FR 1420-400, Metolius Rvr and posted boundary from Metolius Rvr to Rd 1400 on the north. (36 CFR 261.58(v)). (approx. 5 sq mi)			Restricted motor vehicle use Dec. 1 - Mar. 31. 342 sq mi in T23, 24, 25, 26, 27, 28 and 29S, R11, 12, 14, 15 and
38, 43, 45, 47 John Day Fossil Beds National Monument Closed to all hunting and trapping. Metolius Wildlife Refuge (Jefferson Co) All hunting, injuring, taking, killing, or destroying any wild bird or mammal on public land is prohibited within T12 and T13S, R9E, bounded by FR 1420 and 1419 on the west, FR 1400 on the south and east and FR 1420-400, Metolius Rvr and posted boundary from Metolius Rvr to Rd 1400 on the north. (36 CFR 261.58(v)). (approx. 5 sq mi)	38		Closed to all hunting.
Metolius Wildlife Refuge (Jefferson Co) All hunting, injuring, taking, killing, or destroying any wild bird or mammal on public land is prohibited within T12 and T13S, R9E, bounded by FR 1420 and 1419 on the west, FR 1400 on the south and east and FR 1420-400, Metolius Rvr and posted boundary from Metolius Rvr to Rd 1400 on the north. (36 CFR 261.58(v)). (approx. 5 sq mi)		John Day Fossil Beds	Ç
39 Metolius Winter Range Restricted motor vehicle use Dec. 1 - Mar. 31. 101 sq. mi. in T11, 12,13 and 14S, R11 and 12E.	39		and T13S, R9E, bounded by FR 1420 and 1419 on the west, FR 1400 on the south and east and FR 1420-400, Metolius
	39	Metolius Winter Range	Restricted motor vehicle use Dec. 1 - Mar. 31. 101 sq. mi. in T11, 12,13 and 14S, R11 and 12E.

WILDLIFE AREAS, REFUGES AND SPECIAL AREAS

IIIII	AREAMAGE	Projection of the projection o
UNIT(S)	AREA NAME	REGULATION
41	White Rvr WA	The Wildlife Area lands north of Forest Road 27 are closed to the public from December 1 through March 31. Motor vehicle travel is only allowed in parking areas, designated campsites, and open roads. No cross country travel or off road motor vehicle use is allowed, except by permit or for administrative use. ATV/OHV and snowmobile use are prohibited on all area lands except for administrative use. Camping is prohibited except in designated campsites or by permit, and may not exceed 14 days in a 30-day period. Campfires and open burning prohibited except in designated campsites. Fires are prohibited during designated fire closures. Dogs are prohibited from running at large except during authorized bird hunting seasons. ODFW parking permit is required (see page 86 for more information).
43	Lower Deschutes WA	Open to the discharge of firearms only while hunting of big game and game birds during authorized seasons, except that discharge of firearms is prohibited within the Wild and Scenic waterway boundary from the third Saturday in May through August 31. Access by foot, boat, or bicycle only. Camping is allowed on the Woosley tract from three days prior to the opening of controlled buck deer season through February 28, and may not exceed 14 days per stay. Public access to the Woosley tract is only allowed from the Deschutes River through adjacent Bureau of Land Management lands.
44	Cold Springs Refuge (Umatilla Co)	Closed to deer and elk hunting except by permit during emergency hunts specific to the refuge.
44	Irrigon, Coyote Springs, and Power City (Morrow- Umatilla Cos)	Use of rifles and handguns prohibited at all times. Big game hunting is prohibited at Coyote Springs. ODFW parking permit is required (see page 86 for more information).
44	Umatilla Refuge (Morrow-Umatilla Cos)	Closed to deer and elk hunting except by permit during controlled hunts or emergency hunts specific to the refuge.
44	Willow Cr WA	Discharge of firearms is prohibited except during game bird, game mammal, furbearer seasons, or for the hunting of nongame, non-protected wildlife. ODFW parking permit is required (see page 86 for more information) .
45, 48	Heppner RHA	Heppner Regulated Hunt Area: Open fires and camping prohibited in posted areas. Approximately 63 square miles in Townships 2, 3, 4, and 5 South, Ranges 25, 26, 27 and 28 East. Closed to all motor vehicle use year-round unless posted otherwise.
46	Phillip W Schneider WA (Grant Co.)	Open to public access and hunting Apr. 15 - Jan. 31. Motorized vehicle travel restricted to open rds. Some rds closed seasonally from Dec. 1 - Apr. 14. Entry by permit only Feb. 1 - Apr. 14; including BLM land within exterior boundaries of the area. ODFW parking permit is required (see page 86 for more information).
49	Bridge Cr WA	Open to public access and hunting Apr. 15 - Nov. 30. Motorized vehicle travel restricted to open rd. A portion of the public access rd is closed for vehicular travel following the closure of Rocky Mt Elk 2nd Season. Entry by permit only Dec. 1 - Apr. 14. 20 sq mi in Townships 5 & 6S, Ranges 31 & 32E in southwest corner of Ukiah Unit.
49	McKay Cr Refuge (Umatilla Co)	Closed to deer and elk hunting.
51, 52	Elkhorn WA (Baker- Union Cos)	Open to public access Apr. 11 - Nov. 30, or by permit. Roth Tract closed to all hunting; an entry permit is required at all times of the year. Motorized vehicle travel restricted to open rds. Permanent Rd closure: 7 sq mi in T6S, R38E. ATV and snowmobile use is prohibited on all area lands except for administrative use or by permit. ODFW parking permit is required (see page 86 for more information).
52	Ladd Marsh WA (Union Co)	All land north and east of Foothill Rd are open to big game hunting Wed., Sat., Sun. and Federal holidays August 1 through January 31. The use of centerfire rifles and handguns is prohibited. A free daily access permit is required. All safety zones and refuge areas are closed to all hunting. All lands west of Foothill Rd are closed to all entry Feb. 1 - Mar. 31, except by access permit issued by ODFW. ODFW parking permit is required (see page 86 for more information).
52	Starkey Experimental Forest Enclosure (Union Co)	A posted 1/4-mi wide buffer zone on NF surrounding the Experimental Forest enclosure is closed to all hunting with a centerfire rifle or bow. The enclosure is open to deer and elk hunting only by permit during controlled hunts. The main study area is open to hunting of other species during authorized seasons. The 12-foot right-of-way along each side of all 8-foot-high perimeter and internal game fences is closed to all motorized travel. Public entry is allowed only through the main gate. The Experimental Forest is closed to all public entry during the winter closure, which runs from Nov. 15 - April 30. Premium hunts, mandatory harvest incentive tag, take a friend hunting tag, and big game auction and raffle tag holders are not eligible to hunt in this area.
52	Spring Cr Winter Range	Closed to all motor vehicle use Dec. 15 - Apr. 30. 14 sq mi in T2 and 3S, R36E.
52	McCarty Winter Range	Closed to all motor vehicle use Dec. 15 - Mar. 31. 12 sq mi in T4 and 5S, R34 and 35E.

REGULATIONS FOR WILDLIFE AREAS, REFUGES AND SPECIAL AREAS

WILDLIFE AREAS, REFUGES AND SPECIAL AREAS

UNIT(S)	AREA NAME	REGULATION
55	Mill Cr Watershed (Umatilla Co)	Closed to all access and hunting except during specific hunt dates by USFS permit and ODFW controlled hunt tag (255A). Entry at any other time is prohibited. Each tag holder will be permitted to have one person accompany them during the hunt. After the kill, up to three people may assist the tag holder to remove the elk.
56	Wenaha WA (Wallowa Co)	Open to public access and hunting from April 1 through December 31, except by access permit issued by ODFW. Exceptions: Year-round public access is permitted at designated camping areas, (headquarters and Griz Flat), on department land along the Wenaha Rvr, and between the Grande Ronde Rvr Rd and the Grande Ronde Rvr from the Redmond grade bridge below Troy to the mouth of Wildcat Cr. Motorized vehicle travel restricted to open rds. Camping is restricted to areas designated for that use. Permanent Rd closure: 17 sq mi in T5 and 6N, R42 and 43E along eastern edge of Umatilla Forest in northeast corner of Wenaha Unit.
	Enterprise Wildlife Area (Wallowa Co)	Open to hunting seven days a week. Except those posted portions of the area lying south of the Union Pacific Railroad line and the entire Marr Tract are closed to all hunting.
65, 67	Snake Rvr Islands (Malheur Co)	Closed to hunting with rifles. Please visit www.fws.gov/refuge/Deer_Flat/visit/plan_your_visit.html for regulations on the islands of the Deer Flat National Wildlife Refuge.
66	Riverside WA (Harney & Malheur Cos)	Open to hunting and fishing. Camping is prohibited. Open fires are prohibited. Motorized vehicle travel is only allowed on open road or parking areas.
71	Malheur NWR (Harney Co)	Parts of the refuge in Blitzen Valley west of State Hwy 205 are open during authorized deer and pronghorn antelope seasons.
70, 71	Hart Mt NAR (Lake Co)	Parts of the refuge will be open for hunting as prescribed under chukar season, controlled pronghorn antelope, bighorn sheep, deer archery hunting and muzzleloader deer. The refuge is open for pronghorn antelope Mandatory Reporting Incentive tag holders pronghorn Premium Hunt tag holder, and pronghorn and bighorn sheep auction and raffle tag holders, but is closed for A&H auction and raffle and Mandatory Reporting Incentive and Premium Hunt tags deer and elk tag holders. A U.S. Fish and Wildlife Service permit is required for anyone conducting commercial outfitting or guiding on the refuge. Special use permit applications must be received by the Hart Mountain National Antelope Refuge office no later than July 1. Information on open areas and special regulations are available at the refuge (541-947-2731).
73	Summer Lake WA (Lake Co)	Portions of the Area are open to public access and hunting during authorized big game and game bird hunting seasons. It is unlawful to discharge firearms except during game mammal and game bird hunting seasons or by permit. Centerfire rifles and handguns are prohibited for game mammal hunting east of Hwy 31. Closed to game mammal hunting with firearms during any pheasant, quail or waterfowl hunting seasons east of State Hwy. 31 and posted refuges areas are closed to hunting. Motorized vehicle travel restricted to open rds and some rds may be closed prior to and during waterfowl hunting seasons. Hunters must obtain a daily hunting permit. Check out at the end of the day or following two consecutive days is required. Permits and area maps are available at Headquarters (1.1 mi south of the town of Summer Lake). ODFW parking permit is required (see page 86 for more information). Please note: The area south of Thousand Springs Lane (Lake Co. Road 4-17), except the Foster Place unit and specified open rds and campgrounds may be closed to access seven days prior to general waterfowl hunting seasons.
75	Lost Rvr Winter Range	Closed to all motor vehicle use Dec. 1 - Apr. 15. 6 sq mi in T41S and R14E.

DISPLAY YOUR PARKING PERMIT AT WILDLIFE AREAS

Don't forget to display the parking permit that comes with your hunting license on your vehicle at the following wildlife areas: Coyote Springs, Ken Denman, EE Wilson, Elkhorn, Fern Ridge, Irrigon, Jewell Meadows, Klamath, Ladd Marsh, Phillip W. Schneider, Power City, Sauvie Island, Summer Lake, White River and Willow Creek.

A free annual permit comes with the purchase of an annual hunting license, combination license, or Sports Pac. All other wildlife area users need to purchase a permit. Permits are available where fishing and hunting licenses are sold and on the ODFW website (myodfw.com/articles/buying-odfw-wildlife-area-parking-permit).



DFFINITIONS

"Adult Hunting License" is a resident or nonresident hunting license, resident combination angler's and hunting license, disabled veteran's angling and hunting license, pioneer's angling and hunting license, or senior citizen's angling and hunting license.

"Agricultural Lands" are lands not less than 10 acres in extent that have been cultivated and planted or irrigated to domestic crops that are currently in use. Isolated home gardens, abandoned farmsteads, logged lands, range lands and tree farms are not included in this definition.

"Antler Point" is a point at least 1 inch in length measured from tip of point to nearest edge of beam. This definition applies only to the 3-point elk and spike only elk bag limits.

"Antlerless Deer" means doe (female deer) or deer fawn (young of the year).

"Antlerless Elk" means cow (female elk) or elk calf (young of the year).

"Bait" for hunting game mammals means any substance placed to attract an animal by its sense of smell or taste, including, but not limited to, food items or minerals (such as salt). Applying a scent or attractant to one's body or clothing while worn is not baiting.

"Brace Height" is the distance from the back of the bow's riser at the handgrip to the string when the bow is at rest.

"Broadhead" see Unbarbed Broadhead.

"Buck deer" means a male deer with at least one visible antler.

"Buck Pronghorn" means a male pronghorn antelope with visible horns and a dark cheek patch below the ear.

"Bull elk" for the purposes of a bag limit definition, means a male elk with at least one visible antler.

"Carcass" means the skinned or unskinned body, with or without entrails, of a game bird or game mammal.

"Cervid" means any member of the family cervidae (deer), including gametes or hybrids.

"Closed Season" is any time and place when it is not authorized to take a specific species, sex, or size of wildlife.

"Controlled Hunt" is a season where the number or distribution of hunters is limited through a public drawing or other means.

"Doe or fawn pronghorn", for the purpose of pronghorn bag limits, means a female pronghorn without a dark cheek patch below the ear, or a pronghorn fawn (young of the year) of either sex.

"Drone" means an unmanned flying machine; an unmanned water-based vehicle; or any other vehicle that is able to operate in the air, in or under the water or on land, either remotely or autonomously, and without a human occupant.

"Eligible Hunter" is someone who will be 12 years of age by the time they hunt.

"ELS" is an online licensing system available on personal devices, at all locations that sell Oregon's Hunting and Angling licenses. Licenses and tags are electronic or can be printed on plain paper at time of purchase.

"Furbearers" are beaver, bobcat, fisher, marten, mink, muskrat, otter, raccoon, red fox and gray fox.

"Game Mammals" are pronghorn antelope, bighorn sheep, black bear, cougar, deer, elk, moose, Rocky Mt goat and western gray squirrel.

"General Season" is any season open to the holder of a valid hunting license and appropriate game mammal tag without restriction as to the number of participants.

"Hunt" means to take or attempt to take any wildlife by means involving the use of a weapon or with the assistance of any mammal or bird. Informational Note: As per ORS 161.405 "Attempt" described: A person is guilty of an attempt to commit a crime when the person intentionally engages in conduct which constitutes a substantial step toward commission of the crime.

"Immediate Family" means a landowner's spouse, domestic partner, children, father, mother, brother, sister, step-children and grandchildren. For the purpose of Landowner Preference, "immediate family" also includes brother-in-law and sister-in-law.

"Inedible" means unfit for human consumption.

"Landowner" means a person who holds title in trust or in fee simple to 40 or more contiguous acres of land provided that a recorded deed or contract of ownership shall be on file in the county in which the land is located; and/or a corporation or Limited Liability Company (LLC) holding title in fee simple to 40 or more contiguous acres of land provided that the corporation or LLC shall be registered with the State of Oregon; and/or a partnership holding title in fee simple to 40 or more contiguous acres of land. Persons who hold title as part of a time share are not eligible for landowner preference.

"Muzzleloader" is any single barreled (shotguns may be double barreled) long gun meant to be fired from the shoulder and loaded from the muzzle with an open ignition system and open or peep sights. This includes: open ignition in-line percussion; sidelock, under-hammer, top-hammer and mule ear percussion; sidelock flintlock and wheelock ignition systems. Matchlock ignition systems are not allowed.

ABBREVIATIONS KEY

Ave = Avenue

ATV = All terrain vehicle

BLM = Bureau of Land

Management **Blvd** = Boulevard

Co = County

Cos = Counties

Cr = Creek

Dr = Drive

ELS= Electronic Licensing System

FR = Forest Road

HIP = Harvest

Information Program

Hwy = Highway I = Interstate Highway ID = Identification

Lk = LakeLn = Lane

Mi = Mile

Mt = Mountain

NAR = National Antelope

NP = National Park

NF = National Forest

NWR = National Wildlife

Refuge

ODA = Oregon Dept. of

Agriculture **ODF** = Oregon Dept. of

Forestry ODFW = Oregon Dept. of Fish & Wildlife

POS = Point of Sale

 $\mathbf{R} = \text{Range}$

RHA = Regulated Hunt

Area

Rd = Road

Rvr = River

S = Section

Sq Mi = Square Miles

T = Township

UCAP = Upland Coop.

Access Program

USFS = U.S. Forest Service USFWS = U.S. Fish and

Wildlife Service

WA = Wildlife Area

WMU = Wildlife Management Unit

DEFINITIONS

"One deer" means a buck, doe, or fawn deer.

"One elk" means a bull, cow, or calf elk.

"Open Ignition" is an ignition system where the percussion cap, frizzen, or flint is visible and exposed to the weather at all times and is not capable of being closed or covered by any piece of the weapon.

"Possession" means holding any wildlife or parts thereof in custody and any person who counsels, aids, or abets another person holding such wildlife is deemed equally in possession.

"Predatory Animals" (as defined in ORS 610.002) means coyotes, rabbits, rodents and feral swine which are or may be destructive to agricultural crops.

"Protected Mammals and Birds" are any game mammal, game bird, furbearer, Threatened or Endangered species, fisher, ringtail cat, fringed myotis, Townsend's bigeared bat, pallid bat, silver-haired bat, western small-footed myotis, long-eared myotis, long-legged myotis, yuma myotis, pika (cony), pygmy rabbit, white-tailed jackrabbit, white-tailed antelope squirrel, Washington ground squirrel, northern flying squirrel, chickaree (pine squirrel), golden-mantled ground squirrel, chipmunks, white-footed vole, all marine mammals and all nongame birds except European starling, house sparrow, Eurasian collared dove, and rock pigeon.

"Pursue" means the act of trailing, tracking, or chasing wildlife in an attempt to locate, capture, catch, tree, or kill any game mammal, game bird or furbearer.

"Resident" is any person who has; (a) has resided in Oregon for a period of at least six consecutive months immediately prior to the date of making application for a license, tag, or permit; (b) Members of the uniformed services of the United States who: (i) Are permanently assigned to active duty in this state, and their spouse and dependent children, (ii) Reside in this state while assigned to duty at any base, station, shore establishment or other facility in this state, (iii) Reside in this state while serving as members of the crew of a ship that has an Oregon port or shore establishment as its home port or permanent station. (c) Aliens attending school in Oregon under a foreign student exchange program.

"Sabot" is a carrier, bushing or device in which a projectile of a smaller caliber is centered so as to permit firing the projectile within a larger caliber weapon. Cloth, paper or felt patches used with round balls are not considered a sabot.

"Shotgun" is a smooth bore firearm, designed for firing birdshot and intended to be fired from the shoulder, with a barrel length of 18 inches or more and with an overall length of 26 inches or more. Exception: Shotguns equipped with rifled slug barrels are considered shotguns when used for hunting pronghorn antelope, black bear, cougar, deer, or elk when centerfire rifles or shotguns are legal weapons.

"Spike Deer" is a deer with spike (unbranched) antlers.

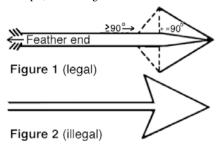
"Spike elk" for the purposes of a bag limit definition, means a bull elk with at least one visible unbranched antler (a brow tine is not considered an antler branch under spike only elk regulations).

"Tag" is a document authorizing the taking of a designated kind of mammal at a specified time and place.

"Take" means to kill or obtain possession or control of any wildlife.

"Three (3) point plus (+) elk" for the purposes of a bag limit definition, means a bull elk having 3 points or more on 1 antler including the brow tine.

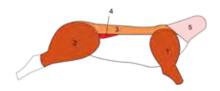
"Unbarbed Broadhead" is a fixed position arrowhead where the rear edge of the blade(s) forms an angle with the arrow shaft to which it is attached of 90° or greater. Broadheads with moveable blades that fold/collapse when withdrawn are considered unbarbed. Both of the dashed lines (Figure 1) designate an unbarbed broadhead. Blades with rear edges that form an angle of less than 90 degrees in the direction of the arrow tip (Figure 2, for example) are not legal.



"Unprotected Mammals and Birds" means European starling, house sparrow, Eurasian collared dove, rock pigeon and any mammal species for which there are no closed seasons or bag limits. However, all general hunting regulations and licensing laws still apply. Common unprotected mammals include coyote, badger, gophers, moles, mountain beaver, marmots, porcupine, skunks, cottontails, black-tailed jackrabbit, rats, mice, opossum, nutria and weasels.

"Visible Antler" means a velvet or hardened antler that is visible above the hairline on the skullcap and is capable of being shed.

"Waste" means to allow any edible portion of any game mammal (except cougar) or game bird to be rendered unfit for human consumption, or, to fail to retrieve edible portions except internal organs of such game mammals or game birds from the field. Entrails, including the heart and liver, are not considered edible. "Edible portion" of game mammals means 1) the meat of the front quarters as far down as the knees, 2) meat of the hindquarters as far down as the hocks, the meat along the backbone including the 3) loins (back-strap), and 4) tenderloins, for elk it also includes 5) the meat of the neck. See figure below.



"Weapon" means any device used to take or attempt to take wildlife.

"Wildlife" means fish, wild birds, amphibians, reptiles, wild mammals and feral swine.

"Wildlife Unit" means a geographic area described in the section, Wildlife Management Unit Boundary Descriptions, pages 71-78.

BUCK DEER HUNT DESCRIPTIONS

100 Series Hunt Descriptions

Hunt descriptions with [MAP] following the description, maps can be found on our website at myodfw.com/big-game-hunting/areas.

HUNT 100M: N Muzzleloader - 40% public lands. Units 15, and 19: All of Unit 14 except Cascade Head - Lincoln City Area see page 83 under Unit 14); That part of Unit 21 in the Willamette Rvr drainage north of the following line: beginning along the eastern edge of the Indigo Unit at the Pacific Crest Trail, south on the Pacific Crest Trail to Trail 3641, westerly on Trails 3641, 3643 and 1407 to FS Rd 770, westerly on FRs 770, 2154, 236, 436 to FR 3810, northwest on 3810 to junction of FR 3810 and 5851, north on 5851 to trail 1407, north on 1407 to FR 5850, north and west on 5850 to 745; westerly along FRs 745, 2213, 767, 2212 (Champion Saddle) and county Rd 2460 (Sharps Cr Rd) to BLM Rd 23-1-12; southwest on BLM Rds 23-1-12 and 23-1-13 to BLM Rd 23-3-5.4 (Big River Rd); northwest on BLM Rd 23-3-5.4 to the unit boundary at London Rd [Maps: USFS Umpqua NF, Willamette NF, Umpqua NF – Diamond Lake Ranger District].

HUNT 119A: W High Cascade - 100% public lands. Approximately 1,900 sq mi. Parts of units 16, 19, 21, 22, 30, 31 and 77 as follows: Within wilderness boundaries of Rogue-Umpqua Divide and Sky Lks Wilderness areas and beginning at Detroit; northeast on Breitenbush Rd 46 to FR 4660; east on 4660 to FR 4661; north and east on 4661 to FR 5732; north on 5732 to FR 5730; northwest on 5730 to FR 57; east on 57 to FR 58; north on 58 to FR 5850; north on 5850 to Linney Cr; north on Linney Cr to Salmon Rvr; northwest on Salmon Rvr to FR 2618; north on 2618 to Hwy 26; east and south on Hwy 26 to north boundary at Warm Springs Reservation; northwest on north reservation boundary through Bear Springs to Clear Lk Butte; west and south on the west boundary of the Confederated Tribes of the Warm Springs Reservation (CTWSRO) to the summit of Mt Jefferson; south along the west CTWSRO boundary and the Cascade crest (Jefferson/Linn Co. line) to the junction of the "crest of the Cascades" with the Pacific Crest National Scenic Trail (PCT) in T11S R8E Sec 17; then south on the PCT to Hwy 20/126 at Santiam Pass; south on Pacific Crest Trail to Southern Pacific Railroad track north of Diamond Peak; southeast on Southern Pacific Railroad track to FR 60; southwest on 60 to Pacific Crest Trail at Windigo Pass; south on Pacific Crest Trail to the boundary of Mt Thielsen Wilderness near Tolo Mt; east and south on eastern

wilderness boundary to Pacific Crest Trail near Summit Rock in S36, T28S, R5-1/2E; south on Pacific Crest Trail to Hwy 138; west and north on Hwy 138 to FR 60; northeast on 60 to FR 700; northwest on 700 to FR 770; north on 770 to FR 2154; east on 2154 to FR 362; north on 362 approximately 3/4 mi to FR 2153; north on 2153 to FR 21; west and north on 21 to FR 23; northwest on 23 to FR 5875; north on 5875 to Hwy 58; west on Hwy 58 to FR 5871; north on 5871 to FR 2408; northwest on 2408 to FR 24; east on 24 to FR 1934; north on 1934 to FR 19; east and north on 19 to FR 410; south on 410 to FR 2639; east on 2639 to FR 2638; north on 2638 to Hwy 126; east on Hwy 126 to FR 2654; north on 2654 to FR 15; north on 15 to Hwy 20; west on Hwy 20 to Sheep Cr Rd (FR 2047); north and east on 2047 to FR 2266; east on 2266 to Hwy 22; north and west on Hwy 22 to Detroit, the point of beginning. [MAP]

HUNT 121M: S Indigo - 73% public lands. That part of Unit 21 south of the following line: beginning along the eastern edge of Unit 21 at the Pacific Crest Trail; south on the Pacific Crest Trail to Trail 3641; westerly on Trails 3641, 3643 and 1407 to FS Rd 770; westerly on FRs 770, 2154, 236, 436 to FR 3810; northwest on 3810 to junction of FR 3810 and 5851; north on 5851 to Trail 1407; north on 1407 to FR 5850; north and west on 5850 to 745; westerly along FRs 745, 2213, 767, 2212 (Champion Saddle) and County Rd 2460 (Sharps Creek Rd) to BLM Rd 23-1-12; southwest on BLM Rds 23-1-12 and 23-1-13 to BLM Rd 23-3-5.4 (Big River Rd); northwest on BLM Rd 23-3-5.4 to the unit boundary at London Rd. [Maps: USFS Umpqua NF, USFS-Umpqua NF Diamond Lake Ranger District [Map]

HUNT 123A and 123R1: Umpqua - 50% public lands. Unit 23 and those parts of units 21, 22 and 24 within Douglas Co (not including the BLM North Bank Habitat Mgt Area). Hunters with 123R1 tag may continue to hunt in Wetern Oregon late season archery hunts and must follow the bag limit as outlined on page 27.

HUNT 123B, 123M2 and 123R2: N Bank Habitat - 100% public lands. No motorized vehicles allowed within the hunt area. N Bank Habitat Mgt Area (Dunning Ranch) - 6,500 acres located approximately 8 mi northeast of Roseburg. Open Area: BLM lands located in T25S, R5W, sections 35 and 36; T26S, R5W, sections 1, 2, 11-14; T25S, R4W, sections 31-33; T26S, R4W, sections 4-8, 18. Hunters with 123R2 unfilled tag after Sept. 25, may continue to hunt in Western Oregon late season archery hunts and must follow the bag limit as outlined on page 27. [MAP]

HUNT 123M1: Melrose-N Sixes - 8% public lands. Unit 23 and that portion of Unit 25 north of the following line: From the mouth of Sixes Rvr upstream following Sixes Rvr and Middle Fork Sixes Rvr to NF boundary in Section 13, T32S, R13W; east and north along NF boundary to Salmon Cr; northeast on Salmon Cr to Powers Hwy.

Hunt 131R: Keno Unit Bow - 41% public lands. Unit 31. This tag is not valid for the General Deer Archery hunting Season. This would be your only archery season deer opportunity.

HUNT 141A: Hood-White Rvr - 100% public lands. Units 41 and 42 within the Mt Hood Forest Boundary.

HUNT 141M: Hood-N White River - 50% public lands. Unit 42 and that part of Unit 41 north of Dufur Mill Rd (FR44).

HUNT 141T: The Dalles Watershed -

100% public lands. That part of Unit 41 as follows: 22 sq mi in Unit 41 southwest of The Dalles within the boundaries of The Dalles Watershed. This area is closed to motor vehicles. Entry is allowed only by a valid City of The Dalles permit, only for the duration of the hunt. Any entry into watershed at other times or by persons other than tag holder and two accompaning adult is prohibited. The City of The Dalles entry permit will be limited to the youth with a valid ODFW controlled hunt tag and two adults, 21 years or older, who may not hunt. Early season snows may make this hunt challenging. [MAP]

HUNT 143A: E Biggs - 15% public lands. That part of Unit 43 east of John Day Rvr.

HUNT 143B: W Biggs - 15% public lands. That part of Unit 43 west of John Day Rvr.

HUNT 145M: Flatiron - 100% public lands. All public lands within Unit 45.

HUNT 148M: Ditch Cr - 100% public lands. All public lands within Unit 48.

HUNT 151M: Baker - 45% public lands. Units 51, 62, 63 and 64.

HUNT 152A: Starkey - 67% public lands. Unit 52 excluding the Starkey Experimental Forest and Range fenced enclosure and a 1/4-mi buffer outside the exterior 8-ft fence.

HUNT 152B: Starkey Exp. Forest - 100% public lands. That part of Unit 52 as follows: approximately 30 sq mi of Starkey Experimental Forest and Range enclosure located within Unit 52. A 1/4-mi buffer along all 8-ft high fences, the 900-acre feed area, 1,500-acre Campbell Flat and 3,600-acre

BUCK DEER HUNT DESCRIPTIONS

intensive timber management area are closed to all hunting, except as permitted by ODFW research personnel prior to any hunt. Hunters shall agree to participate in research Collections and activities, which will include a general questionnaire about the hunting experience. This tag is valid in the Starkey Unit, outside the Experimental Forest and Range enclosure from Oct. 3-9. See hunt description for 152A for boundary. [MAP]

HUNT 153M: Union Co - 50% public lands. Unit 52, and those parts of units 53, 54, 56 and 57 within Union Co, excluding Starkey Experimental Forest and Range fenced enclosure and a 1/4-mi buffer outside the exterior 8-ft fence.

HUNT 154A: E Mt Emily - 41% public lands. That part of Unit 54 south and east of FR 31 (Summit Rd).

HUNT 154B: W Mt Emily - 40% public lands. That part of Unit 54 north and west of FR 31 (Summit Rd).

HUNT 155A: Walla Walla Unit - 39% public lands. Unit 55 except for the Mill Cr Watershed. See 255A for Mill Cr. Watershed hunt description.

HUNT 156M: N Wenaha - E Sled Springs - 50% public lands. That part of Unit 56 beginning at Troy; southwest on Grande Ronde Rvr to Alder Cr; northwest on Alder Cr to FR 62; north on 62 to FR 6413; west on 6413 to FR 64; north on FR 64 to Oregon-Washington state line; east on state line to Grande Ronde Rvr; southwest on Grande Ronde Rvr to Troy; and that portion of the Unit 57 east of the Wallowa Rvr from the Minam bridge to Rondowa and east and south of Unit 57 boundary downstream along the Grande Ronde Rvr to the Oregon-Washington state line.

HUNT 156R2: N Wenaha Bow - 90% public lands. That part of Unit 56 beginning at Troy; southwest on Grande Ronde Rvr to Alder Cr; northwest on Alder Cr to FR 62; north on 62 to FR 6413; west on 6413 to FR 64; north on FR 64 to Oregon-Washington state line; east on state line to Grande Ronde Rvr; southwest on Grande Ronde Rvr to Troy, point of beginning.

HUNT 157A: Lower Wallowa Valley - 0% public land. Beginning at Enterprise, north on Hwy 3 to Leap Lane; northwest on Leap Lane to south fork of Whiskey Cr; west on south fork of Whiskey Cr to Whiskey Cr Rd; west on Whiskey Cr Rd to Troy Rd; north on Troy Rd to Dry Cr; southwest on Dry Cr to Rock Cr; south on Rock Cr to Wallowa River and Union Pacific Railroad; southeast on Union Pacific Railroad to Chamberlin Ditch; southeast on

Chamberlin Ditch to Bear Cr; south on Bear Cr to south boundary of section 22; east on south boundary section 22 to Sasser Landing Strip Rd; east on Sasser Landing Strip Rd to PPL powerline; east on PPL powerline to Sunrise Rd; north on Sunrise Rd to Hwy 82; east on Hwy 82 to Enterprise, point of beginning.

HUNT 165A: SE Beulah - 35% public lands. That part of Unit 65 east and south of the following line: Beginning at junction of Hwy 20 and Harper-Bonita Rd; north on Bonita Rd to Hwy 26; east and south on Hwy 26 to Indian Gulch Rd near Cow Valley Butte; northeast on Indian Gulch Rd to Willow Creek Rd; east on Willow Creek Rd to Huntington Junction; east on Huntington Rd/Malheur Line Rd to I-84; southeast on I-84 to Birch Cr near Farewell Bend; east on Birch Cr to Snake Rvr.

HUNT 166M: N Malheur - 80% public lands. That part of Unit 66 north of US Hwy 20.

HUNT 167A: NE Owyhee - 44% public lands. That portion of Unit 67 east and north of the following line: Beginning on Hwy 20 at Vines Hill (MP 231.5) south then east on BLM Rd. 7326-0-00 approximately 20 miles to Twins Springs Rd (BLM 7320-0-00). South on Twin Springs Rd. approximately 4 miles to the PP&L Transmission line at Sourdough Gulch (T22S R43E Sec 23) easterly on PP&L transmission line approximately 22 miles to the Oregon State Line near Graveyard Point (T23S R46E Sec 18). [MAP]

HUNT 168A: Trout Cr Mts - 95% public lands. That part of Unit 68 south of Whitehorse Ranch Rd; west of Hwy 95; and east of Fields-Denio Rd. [MAP]

HUNT 168B: E Whitehorse - 80% public lands. Unit 68 excluding that area described for Hunt 168A.

HUNT 168R1: Trout Cr Mts Traditional - 95% public lands. That part of Unit 68 south of Whitehorse Ranch Rd and west of US Hwy 95. Restricted to long bows and recurve bows only. Compound bows prohibited. [MAP]

HUNT 168M: NE Whitehorse - 95% public lands. That part of Unit 68 north and east of the mainstem Owyhee Rvr.

HUNT 168R2: SE Whitehorse - 95% public lands. That part of Unit 68 south of the mainstem of the Owyhee River and east of Hwy 95. This tag is not valid for the General Deer Archery Season. This would be your only archery season deer opportunity.

HUNT 169A: Steens Mt - 80% public lands. Unit 69 excluding Malheur NWR and a

40-acre BLM shooting closure adjacent to the community of Frenchglen.

HUNT 170A: Beatys Butte - 90% public lands. Unit 70 excluding Hart Mt NAR.

HUNTS 170M, 170R1, 170R2, and 170R3: Hart Mt - That part of units 70 and 71 within the boundaries of Hart Mt NAR. Within the refuge boundary are scattered private inholdings; landowner permission is required to hunt these private inholdings. Archery tags are not valid for the General Deer Archery Season. This would be your only archery season deer opportunity.

HUNT 171A: N Juniper - 45% public lands. That part of Unit 71 north of the following line: Beginning on US Hwy 395 near MP 17, east on Iron Mt Rd to Double O Rd; east on Double O Rd to State Hwy 205. Excluding Malheur NWR.

HUNT 171B: S Juniper - 96% public lands. That part of Unit 71 south of the following line: Beginning on US Hwy 395 near MP 17, east on Iron Mt Rd to Double O Rd; east on Double O Rd to State Hwy 205. Excluding Hart Mt NAR, that part of Malheur NWR north of Foster Flat Rd, the Oregon State Park adjacent to Frenchglen and a 120-acre BLM shooting closure surrounding the Frenchglen community.

HUNT 171M: Juniper - 90% public lands. That part of Unit 71 beginning at junction of State Hwy 205 and Rock Cr Ln - Co Rd #412 (Hart Mt Rd); west on Rock Cr Ln to Riecken Corner; north on the Rd from Riecken Corner to Foster Flat Rd; west on Foster Flat Rd to Muncy Lk Rd; north on Muncy Lk Rd to Buzzard Cr; down Buzzard Cr to Iron Mt Rd; east on Iron Mt Rd to Double O Rd; east on Double O Rd to State Hwy 205; south on Hwy 205 to point of beginning. Excluding Malheur NWR lands north of Foster Flat Rd, the Oregon State Park adjacent to Frenchglen and a 120-acre BLM shooting closure surrounding the Frenchglen community. [MAP]

HUNT 174A and 174R1: N Warner - 60% public lands. That part of Unit 74 north of State Hwy 140.

HUNT 174B and 174R2: S Warner - 35% public lands. That part of Unit 74 south of State Hwy 140.

HUNT 176M: Silver Lake - E Fort Rock - 66% public lands. Unit 76 and that part of Unit 77 east of US Hwy 97.

ANTLERLESS DEER HUNT DESCRIPTIONS

600 Series Hunt Descriptions

Hunt descriptions with [MAP] following the description, maps can be found on our website at myodfw.com/big-game-hunting/areas.

HUNT 614 and 614T1: Trask Unit - 42% public lands. All of Unit 14. There are specific weapon restrictions in the Cascade Head – Lincoln City area of the Trask Unit. See page 83.

HUNT 614T2: Upper Tualatin-Trask - 25% public lands. That part of Unit 14 as follows: 64 square miles in Unit 14 northwest of Gaston within the boundaries of the Upper Tualatin-Trask Travel Management Area. Entry is allowed only by Stimson Lumber Company through the mainline gate during the open hunt days. Entry will be limited to the youth with a valid ODFW controlled hunt tag and two adults, 21 years or older, who may not hunt. [MAP]

HUNT 616A1: NW Santiam - 22% public lands. That part of Unit 16 outside of the western exterior boundary of the Mt Hood NF and Willamette NF beginning at the junction of Hwy 22 and Hwy 226; west on Hwy 22 to Cascade Hwy; north on Cascade Hwy to State Hwy 213 at Silverton; northeast on Hwy 213 to State Hwy 211; northeast on Hwy 211 to Hwy 26 at Sandy; east on Hwy 26 to Teneyck Rd; north on Teneyck Rd to Sandy River; northwest down Sandy River to I-84; northeast on I-84 to Benson State Park and Mt Hood NF boundary; south along the western exterior boundary of the Mt Hood NF and Willamette NF to Hwy 22; west on Hwy 22 to Hwy 226; point of beginning. [MAP]

HUNT 616A2 and 616T: SW Santiam - 30% public lands. That part of Unit 16 beginning at Lebanon, north on Brewster Rd to Lacomb Rd; east on Lacomb Rd to Kowitz Rd; north on Kowitz Rd to Baptist Church Dr; west on Baptist Church Dr to Richardson Gap Rd; north on Richardson Gap Rd to State Hwy 226; northeast on Hwy 226 to State Hwy 22, east on Hwy 22 to the western exterior boundary of the Willamette NF; south along the western exterior boundary of the Willamette NF to State Hwy 20; west on Hwy 20 to Lebanon, point of beginning.

HUNT 617 and 617T: Stott Mt Unit - 22% public lands. All of Unit 17. There are specific weapon restrictions in the Cascade Head - Lincoln City area of the Stott Mt Unit. See page 83.

HUNT 619: W McKenzie - 5% public lands. All of Unit 19 excluding Willamette NF lands.

HUNT 620A and 620T1: N Siuslaw - 60% public lands. That part of Unit 20 in Lane Co.

HUNT 620B: S Siuslaw - 40% public lands. That part of Unit 20 in Douglas Co.

HUNT 620C: Camas Swale - 7% public lands. 255 sq mi. That part of Unit 20 east of Territorial Hwy. [MAP]

HUNT 620T1: N. Siuslaw - 60% public lands. That part of Unit 20 in Lane County

HUNT 620T2: Territorial - 100% private lands. 6.9 sq. mi in Unit 20 two mi west of Curtin. Giustina Resources and Seneca Jones Timber Co lands located within T21S, R5W, Sections 2, 11, 12, 13, 14, 23, 24, 25 and 26. Youths and accompanying adult(s) must register with the landowner, agree to the conditions of access and check in and out daily with security. [MAP]

HUNT 621A: Dorena -23% public lands. 415 sq mi in northwest corner of Unit 1beginning at Cottage Grove; north on I-5 to State Hwy 58; southeast on Hwy 58 to Willamette NF boundary; west then south on Forest boundary to BLM Rd 23-1-13; west on 23-1-13 to 23-3-5.4 (Big Rvr Rd); northwest on Big Rvr Rd, London Rd, and S 6th St to I-5; north on I-5 to Cottage Grove, point of beginning. [MAP]

HUNT 621B: Calapooya - 15% public lands. Those parts of units 21 and 23 beginning at Roseburg; north on I-5 to S. 6th St. at Cottage Grove, south on S. 6th St. and London Rd. to Big Rvr Rd 23-3-5.4; southeast on 23-3-5.4 to Rock Cr Rd 26-3-1; southwest on 26-3-1 to Hwy 138; west on Hwy 138 to Roseburg, point of beginning. [MAP]

HUNT 621T: N Indigo - 65% public lands. 1,055 sq mi. in that part of the Unit 21 in the Willamette Rvr drainage (includes Middle Fork Willamette Rvr, Brice Cr, Sharps Cr, Mosby Cr, Big Rvr, Little Rvr and Lost Cr). [MAP]

HUNT 622A: W Dixon - 44% public lands. That part of Unit 22 beginning at Dixonville; north on Hwy 138 to FR 27 (Little Rvr Rd); east on 27 to FR 2719 (Black Cr Rd); south on 2719 to FR 28; southwest on 28 to Co Rd 1 at Tiller; west on 1 to the Dixonville-Nickel Mt powerline at Days Cr; north on powerline to Dixonville, point of beginning. [MAP]

HUNT 623A: Central Melrose - 2% public lands. All of Unit 23 excluding those portions described as follows: Northwest portion bounded by I-5 and Hwy 138 and southwest portion bounded by I-5 and Hwy 42.

HUNTS 623B1, 623B2, and 623B3: N Bank Habitat Area - 100% public lands. No motorized vehicles allowed within the hunt area. N Bank Habitat Mgt Area (Dunning Ranch) - 6,500 acres located approximately 8 mi northeast of Roseburg. Open Area: BLM lands located in T25S, R5W, sections 35 and 36; T26S, R5W, sections 1, 2, 11, 12, 13, 14; T25S, R4W, sections 31, 32, 33; T26S, R4W, sections 4, 5, 6, 7, 8, 18. These hunts are exclusively for Master Hunters and requires collecting biological samples from deer. [MAP]

HUNTS 623T1 and 623T2: N Bank HabitatMgt Area - 100% public lands. IMPORTANT NOTICE: Youth hunters participating in these hunts and adults accompanying them are required to review a video prior to hunting. Please call the ODFW Roseburg office at 541-440-3353 to make arrangements to obtain the video. The video can also be reviewed online at www.dfw. state.or.us/images/video_gallery/north_ bank_HMA_2.asp. Hunters are required to collect biological samples from deer. No motorized vehicles allowed within the hunt area. OPEN AREA: The N Bank Habitat Mgt Area (Dunning Ranch) - 6,500 acres located approximately 8 mi northeast of Roseburg. All BLM lands located in T25S, R5W, sections 35 and 36; T26S, R5W, sections 1, 2, 11-14; T25S, R4W, sections 31-33; and T26S, R4W, sections 4-8, 18. [MAP]

HUNT 623T3: Melrose - That part of Unit 23, excluding the BLM N Bank Habitat Mgt Area.

HUNT 625T: N Sixes - 8% public lands. That part of Unit 25 north of the following line: From the mouth of Sixes Rvr upstream following Sixes Rvr and Middle Fork Sixes Rvr to NF boundary in Section 13, T32S, R13W; east and north on NF boundary to Salmon Cr; northeast on Salmon Cr to Powers Hwy. Note: The majority of deer during this hunt are concentrated on private lands. Do not apply unless you have access to a place to hunt.

HUNT 628A: W Applegate - 57% public lands. 590 sq mi. That part of Unit 28 west of the Jackson-Josephine Co line.

HUNT 632T2: S Bryant Youth - 100% private lands. 4 sq. mi in Unit 32, 5 miles east of Malin. Basin View Ranch lands in T41S R13E Sec 15,16, 21, 22, 23, 24. Youth hunters and accompanying adults will be required to check in with the landowner prior to hunting. [MAP]

HUNT 638A: Lower Willow Cr Agri - 14% public lands. That part of Units 38 and 39; Beginning at confluence of Deschutes Rvr and Trout Cr; east on Trout Cr to Hwy 97; south on Hwy 97 to Dogwood Rd; east on Dogwood Rd to powerlines; south on powerlines to Willow Cr; south on Willow Cr to powerlines; west on powerlines to CRNG's west boundary; south on west boundary to BOR's north boundary at Haystack Reservoir; west on BOR

ANTLERLESS DEER HUNT DESCRIPTIONS

boundary to Jericho Ln; west on Jericho Ln to Hwy 97; south on Hwy 97 to Norris Rd; east on Norris Rd to CRNG's west boundary; south on CRNG's boundary to the Crooked Rvr; south on the Crooked Rvr to Smith Rock State Park; south and east on State Park boundary to Deschutes Co boundary; north on Co boundary to CRNG; east and north on CRNG boundary to Hwy 26; south on Hwy 26 to Elliot Rd; west and south on Elliot Rd to O'Neil Hwy; west on O'Neil Hwy to Hwy 97; south on Hwy 97 to Hwy 126; west on Hwy 126 to Deschutes Rvr; north on Deschutes Rvr to Trout Cr, point of beginning. [MAP]

HUNT 640T: Mid-Columbia Private - Private lands within units 40, 41, 42 and that part of Unit 43 west of the John Day Rvr.

HUNT 641A: The Dalles Orchard - 0% public land. That part of Unit 41 within 1 mi of commercial orchards beginning at The Dalles south on Hwy 197 to south boundary of section 32 (T1N, R13E); west on section lines 9.5 mi; north on section lines 3.75 mi to Browns Cr Rd; northeast on Browns Cr Rd to intersection with Chenowith Rd; northeast on Chenowith Rd and follow Chenowith Creek to its intersection with I-84; east on I-84 to intersection of Hwy 197, point of beginning. [MAP]

HUNT 641B: Wamic Bench - 2% public lands. Beginning at Hwy 197 at Shadybrook Rd., south along 197 to the White River, west along the river to the White River Wildlife Area game fence, north along the White River Wildlife Area eastern boundary to Shadybrook Rd., south and east along Shadybrook Rd. to point of beginning.

HUNT 642A: Hood Unit-Hood Rvr Valley - 50% public lands. All of Unit 42 and that portion of Unit 41 beginning at the intersection of Hwy 35 and I-84; east on I-84 to the transmission lines at MP83; follow transmission lines west to Husky Rd; south on Husky rd to Fir Mountain Rd.; south on Fir Mt Rd. to USFS Rd 17; south on USFS Rd 17 to USFS Rd 44; west on USFS rd 44 to Hwy 35; north on Hwy 35 to beginning.

HUNT 643A: E Biggs - 15% public lands. That part of Unit 43 east of John Day Rvr.

HUNT 643B: W Biggs - 15% public lands. That part of Unit 43 west of John Day Rvr.

HUNTS 644A1, 644A2, and 644A3: Umatilla NWR - 100% public lands. That part of Umatilla NWR in Morrow Co. Note: only a portion of the refuge will be available for hunting as selected by Umatilla NWR personnel. Hunters should contact Umatilla NWR for hunt area description. [MAP] **HUNTS 644B1 and 644B2: N Columbia Basin** - 2% public lands. That part of Unit 44 north of I-84.

HUNT 644C: S Columbia Basin - 2% public lands. That part of Unit 44 south of I-84.

HUNT 644T1: Umatilla NWR - 100% public lands. Shotgun and muzzleloader only. That part of the Umatilla NWR located in Morrow Co. Note: only a portion of the refuge will be available for hunting as selected by Umatilla NWR personnel. Hunters should contact Umatilla NWR for hunt area description.

HUNT 644T2: Umatilla Co. Private - 0% public lands. All of Umatilla Co outside the exterior boundaries of the NF.

HUNT 645A: N Fossil Hunt - 10% public lands. That part of Unit 45 north of State Hwy 19.

HUNT 647A: John Day Valley - 5% public lands. Those parts of units 37, 46 and 47 within 1 mi on either side of Hwy 26 from Picture Gorge east to Prairie City and within 1 mi on either side of Hwy 395 north of Hwy 26 to Little Beech Cr.

HUNT 647B: Middle Fork John Day - 72% public lands. Those parts of units 47 and 50 within 1 mi on either side of Grant Co Rd 20 from the junction of Hwy 7 west to the FS boundary. [MAP]

HUNT 648A: Heppner Private - 0% public lands. All private lands in Unit 48 north and west of N Fork John Day Rvr.

HUNT 648T: Morrow Co - 0% public lands. Those parts of units 48 and 44 in Morrow Co. This hunt is on private lands only. If you are not familiar with the area and/or the landowners, you may contact the Heppner District Office at 541-676-5230.

HUNTS 649A1 and 649A2: N Ukiah - 0% public lands. That part of Unit 49 outside the exterior boundary of the NF and north of Hwy 244. [MAP]

HUNT 649B: W Blue Mts - 0% public lands. Those parts of units 44, 49 and 55 outside the exterior boundary of the NF, that part of Unit 54 north and west of FR 31 which is outside the exterior boundary of the NF and that part of units 45 and 48 north of FR's 53 and 21 outside the exterior boundary of the NF.

HUNTS 651T1 and 651T2: Baker - Private lands within units 51, 62, and 63.

HUNT 654A: Rawhide - 0% public lands. That part of Unit 54 north of the Umatilla Rvr and west of the eastern boundary of R35E (Longitude W 118° 22') outside of the exterior boundary of the Umatilla Indian Reservation. [MAP]

HUNT 655A: Orchards - 0% public lands. That part of Unit 55 outside the exterior boundary of Umatilla NF.

HUNTS 655B1 and 655B2: Walla Walla - 0% public lands. That part of Unit 55 west of the eastern boundary of R36E (Longitude W 118° 14.5'). [MAP]

HUNTS 657A1 and 657A2: Flora - 0% public lands. That part of Unit 57 beginning at the intersection of Joseph Cr and the Oregon-Washington state line; south on Joseph Cr to Wallowa-Whitman Forest Boundary; west along the south edge of Township 5 North to Courtney Cr; west and northwest on Courtney Cr to the Grande Ronde Rvr; northeast on the Grande Ronde Rvr to Oregon-Washington state line; east on state line to Joseph Cr, point of beginning. [MAP]

HUNTS 657B1 and 657B2: N Wallowa Valley - 0% public lands. That part of Unit 57 beginning at Enterprise, north on Hwy 3 to Leap Ln; northwest on Leap Ln to Gaston Rd; west on Gaston Rd to south fork of Whiskey Cr in Section 11; northwest on south fork of Whiskey Cr to Whiskey Cr Rd; west on Whiskey Cr Rd to west section boundary of Section 4; north on section line to Bear Wallow Rd; west on Bear Wallow Rd to Powwatka Rd; north on Powwatka Rd to Dry Cr; southwest on Dry Cr to Promise Rd; south on Promise Rd to Hwy 82; southeast on Hwy 82 to Enterprise, point of beginning. [MAP]

HUNT 657C: Upper Swamp Cr - 0% public lands. That part of Unit 57 beginning at Enterprise; north on Hwy 3 to Co Rd 646 (Swamp Cr Ln); southeast on Swamp Cr Ln to Co Rd 797 (Elk Mt Rd); northeast on Elk Mt Rd to Crow Cr Rd; south and west on Crow Cr Rd to Hwy 82; northwest on Hwy 82 to Enterprise, point of beginning. [MAP]

HUNT 657D: Prairie Cr - 0% public lands. Those parts of units 57, 58, and 60 beginning at Enterprise; south on Hwy 82 to Ira Pratt Rd; east on Ira Pratt Rd to Crow Cr Rd; east of Crow Cr Rd to Klages Rd; south on Klages Rd to Bicentennial Ln; west on Bicentennial Ln to Dobbin Rd; south on Dobbin Rd to Imnaha Hwy; west on Imnaha Hwy to W. Wallowa Ave; west on W. Wallowa Ave to Airport Ln. to Hurricane Cr Rd; north on Hurricane Cr. Rd to Enterprise; point of beginning.

HUNTS 660A1, 660A2, and 660A3: Upper Wallowa Valley - 0% public lands. Those parts of units 58, 60 and 61 beginning at Enterprise; south on Hwy 82 to Crow Cr Rd; east on

Crow Cr Rd to Silver Lake Ditch; south along Silver Lake Ditch to Bicentennial Rd; east on Bicentennial Rd to section line separating sections 24 and 19; south along section line to Daggett Ln to Little Sheep Hwy; west on Little Sheep Hwy to Tucker Down Rd; south on Tucker Down Rd to Kinney Lk Rd; east on Kinney Lk Rd to Kinney Lk; south, then west on big game fence to its end above Wallowa Lk; from end of game fence directly west to Hwy 82; north on Hwy 82 to Ski Run Rd; south on Ski Run Rd to Moonshine Ditch; west on Moonshine Ditch to Hurricane Cr; across Hurricane Cr to Upper Alder Slope Ditch; northwest on Upper Alder Slope Ditch to Black Marble Ln; west on Black Marble Ln to Lime Quarry Rd; north on Lime Quarry Rd to upper Alder Slope Ditch; northwest on Alder Slope Ditch to Bennett Gulch; north on Bennett Gulch to Hwy 82; east on Hwy 82 to Enterprise; point of beginning. [MAP]

HUNT 660B: South Wallowa Valley - 0% public lands. That part of Unit 60 beginning at Wallowa, southeast on Hwy 82 to Sunrise Rd; south on Sunrise Rd to PPL powerline; west on PPL powerline to Sasser Landing Strip Rd; generally west on Sasser Landing Strip Rd to Bear Cr; north on Bear Cr to Chamberlin Ditch; northwest on Chamberlin Ditch to Union Pacific Railroad; northwest on Union Pacific Railroad to mouth of Rock Cr on Wallowa Rvr; north on Rock Cr to Hwy 82; southeast on Hwy 82 to Wallowa, point of beginning.

HUNT 665A: SE Beulah Agri - 15% Public Land. No centerfire rifles are allowed for hunting on private land unless permission is obtained from landowner. That part of unit 65 as follows: Beginning at Nyssa North on the Snake River to Birch Creek, upstream on Birch Creek to I-84, SE on I-84 to Jacobsen Gulch Road, West on Jacobsen Gulch Road to Alkali Flat Road Southwest on Alkali

Flat Road to Section 13, Northwest parallel to Willow Creek drainage to a point in the center of section 3 1.5 miles N of Jameson, due South to N Road K, south on North Road K to 14th Ave West., West on 14th Ave West to Gum Cr Road, West on Gum Cr Road to Hope Flat-Gum Cr Road, South on Hope Flat-Gum Creek Road to the south line of Sec 22, West on section lines 1.6 miles, south 12 miles on section lines thru hope spring to Hwy 20 East on Hwy 20 to Hwy 201 S on Hwy 201 to Nyssa. [MAP]

HUNT 665T: Malheur Co - 5% Public Land. That part of unit 65 and 67 as follows: Any private land with landowner permission and public lands within the following boundary: Beginning at Nyssa North on the Snake River to Birch Creek, upstream on Birch Creek to I-84, SE on I-84 to Jacobsen Gulch Road, West on Jacobsen Gulch Road to Alkali Flat Road Southwest on Alkali Flat Road to Section 13 Northwest parallel to Willow Creek drainage to a point in the center of section 3 1.5 miles n of Jameson, due South to N Road K, south on North Road K to 14th Ave West., West on 14th Ave West to Gum Cr Road, West on Gum Cr Road to Hope Flat-Gum Cr Road, South on Hope Flat-Gum Creek Road to the south line of Sec 22, West on section lines 1.6 miles, south 12 miles on section lines thru hope spring to Hwy 20 East on Hwy 20 to JH canal East (downstream) on JH canal to Sandhollow Road, NE on Sand hollow road to Lyle Blvd Southeast on Lytle Blvd to Enterprise Ave due West on Enterprise Ave to end, due West on section lines 4.5 miles, due South on section lines 9 miles, due East on section lines 4 miles, dues South on section lines 8 miles to PPL power line, South East on PPL power line to OR/ID state line, North on Stateline to Nyssa, point of beginning. [MAP]

HUNT 667A: NE Owyhee Agri - 10% Public Land. No centerfire rifles are allowed for

hunting on private land unless permission is obtained from landowner. That part of Unit 67 as follows: Beginning at Nyssa North on Hwy 201 to Hwy 20 at Cairo Junction, West on Hwy 20 to JH canal East (downstream) on JH canal to Sandhollow Road, NE on Sandhollow road to Lyle Blvd Southeast on Lytle Blvd to Enterprise Ave due West on Enterprise Ave to end, due West on section lines 4.5 miles, due South on section lines 4 miles, due South on section lines 8 miles, to PPL power line, South East on PPL power line to OR/ID state line, North on Stateline to Nyssa, point of beginning. [MAP]

HUNT 675T: Paisley - This hunt occurs exclusively on private land, outside but within 2 miles of the Paisley city limits in Unit 75. Prior to the hunt, successful applicants will be provided with a list of landowners where a hunt may be arranged.

HUNT 679A and 679T: Harney Basin - 45% public lands. Parts of units 66, 69, 71 and 72 as follows: That part of Unit 66 south of US Hwy 20 and west of Crane-Buchanan Rd. In Unit 69, that part north of the following line: Beginning at Hwy 78 near Princeton; south on Lavea Bed Rd (Co Rd 404) to Diamond Ln (Co Rd 409); west on Diamond Ln to Hwy 205. In Unit 71, that part north of the following line: Beginning on Us Hwy 395 near MP 17; east on Iron Mt Rd to Double O Rd; east on Double O Rd to Hwy 205. Excluding Malheur NWR. In Unit 72, that part south and east of the following line: Beginning at the intersection of US Hwy 395 and 500KV Powerline 6 mi north of Burns; west on 500KV Powerline to its intersection with Foley Rd (Co Rd 121); south on Foley to West Loop Rd; continue south to intersection of Radar Ln (Co Rd 124); west on Radar Ln to the Hines Logging Road (Co Rd 127/FS Rd 47); south to Hwy 20/395. [MAP]

ELK HUNT DESCRIPTIONS

200 Series Hunt Descriptions

Hunt descriptions with [MAP] following the description, maps can be found on our website at myodfw.com/big-game-hunting/areas.

HUNT 200M1: NW Cascades - Units 16 and 19 and that part of Unit 21 in the Willamette Rvr Drainage north of the following line: Beginning along the eastern edge of Unit 21 at the Pacific Crest Trail; south on the Pacific Crest Trail to Trail 3641; westerly on Trails 3641, 3643 and 1407

to FS Rd 770; westerly on FRs 770, 2154, 236, 436 to FR 3810; northwest on 3810 to junction of FR 3810 and 5851; north on 5851 to trail 1407; north on 1407 to FR 5850; north and west on 5850 to 745; westerly along FRs 745, 2213, 767, 2212 (Champion Saddle) and Co Rd 2460 (Sharps Cr Rd) to BLM Rd 23-1-12; southwest on BLM Rds 23-1-12 and 23-1-13 to BLM Rd 23-3-5.4 (Big Rvr Rd); northwest on BLM Rd 23-3-5.4 to the unit boundary at London Rd. [MAPS: USFS Umpqua NF, Willamette NF, Umpqua NF-Diamond Lake Ranger District]

HUNT 200M2: SW Cascades - Units 22, 29, 30 and that part of Unit 21 south of the following

line: Beginning along the eastern edge of Unit 21 at the Pacific Crest Trail; south on the Pacific Crest Trail to Trail 3641; westerly on Trails 3641, 3643 and 1407 to FS Rd 770; westerly on FRs 770, 2154, 236, 436 to FR 3810; northwest on 3810 to junction of FR 3810 and 5851; north on 5851 to Trail 1407; north on 1407 to FR 5850; north and west on 5850 to 745; westerly along FRs 745, 2213, 767, 2212 (Champion Saddle) and Co Rd 2460 (Sharps Cr Rd) to BLM Rd 23-1-12; southwest on BLM Rds 23-1-12 and 23-1-13 to BLM Rd 23-3-5.4 (Big Rvr Rd); northwest on BLM Rd 23-3-5.4 to the unit boundary at London Rd. [MAPS:USFS Umpqua NF, Umpqua NF-Diamond Lake Ranger District].

ELK HUNT DESCRIPTIONS

HUNTS 210A1 and 210A2: Onion Peak - 6% public lands. Those parts of units 10 and 12 beginning at mouth of Nehalem Bay; north on coast line to Hwy 101 at Seaside; south on Hwy 101 to Hwy 26; east on Hwy 26 to Hwy 53 at Necanicum Junction; south on Hwy 53 to Hwy 101; south on Hwy 101 to mouth of Nehalem Bay, point of beginning. [MAP]

HUNTS 210B1 and 210B2: Lewis & Clark - 0% public lands. That part of Unit 10 beginning at Seaside; north on Hwy 101 to Hwy 202; southeast on Hwy 202 to Hwy 103; south on Hwy 103 to Hwy 26; west on Hwy 26 to Hwy 101, north on Hwy 101 to Seaside, point of beginning. [MAP]

HUNT 210C1 and 210C2: Upper Nehalem - 18% public lands. 184 sq mi in units 10 and 11 within the first two mi either side of the following Rds: Starting at Timber Junction on Hwy 26; north on Timber Rd to Hwy 47; north on Hwy 47 to Hwy 202; west on Hwy 202 to Jewell; southwest on Hwy 103 to Hwy 26. Jewell WA lands are closed to hunting. [MAP]

HUNT 210D: Lower Columbia - 28% public lands. Hunters must complete the Master Hunter Program prior to applying for this hunt. 81 sq mi in Unit 10 beginning at the mouth of Clatskanie Rvr; south on Clatskanie Rvr to State Hwy 47 at Clatskanie; south on Hwy 47 to BPA transmission line, west on BPA transmission line to Knappa-Svensen R.F.P.D. boundary; west on Knappa-Svensen R.F.P.D. boundary to Akerstadt Rd; north on Akerstadt Rd to Hillcrest Rd; northwest on Hillcrest Rd to Old Hwy 30; west on Old Hwy 30 to Market Rd; south on Market Rd to George Hill Rd; southeast on George Hill Rd to Knappa-Svensen R.F.P.D. boundary, west on Knappa-Svensen R.F.P.D. boundary to John Day-Fernhill R.F.P.D. boundary; west on John Day-Fernhill R.F.P.D. to BPA transmission line; west on BPA transmission line to Pipeline Rd; southeast on Pipeline Rd to Walluski Way; southwest on Walluski Way to Labiski Rd; west on Labiski Rd to Walluski Lp Rd; west on Walluski Lp Rd to Hwy 202; north on Hwy 202 to BPA transmission line; west on BPA transmission line to Youngs Bay; north on east shore of Youngs Bay to Columbia Rvr; east on Columbia Rvr to Clatskanie Rvr, point of beginning. [MAP]

HUNT 210E: Young's Rvr - 3% public lands. 40 sq mi in Unit 10 within 1 mi west of Hwy 202 from Astoria District ODF Office to southern junction of Walluski Lp Rd and within 1 mi of the following Rds: Hwy 202 from southern junction of Walluski Lp Rd to Klaskanine Fish Hatchery; Lewis and Clark Rd from Miles Crossing to junction with Lewis and Clark Mainline just north of CZ Camp; Fort Clatsop Rd south of Fort Clatsop parking lot; Tucker Cr Rd and Logan Rd from

Hwy 101 Alternate to Lewis and Clark Rd; Young's Rvr Lp Rd from Miles Crossing to junction with Olney Ln; Olney Ln to junction with Hwy 202. [MAP]

HUNTS 210F1 and 210F2: Camp McGregor - 16% public lands. That part of Unit 10 within the following boundary: Beginning at Sunset Rest Area on Hwy 26 at MP 29; east along Hwy 26 to McGregor Rd; east and north along McGregor Rd to NoFo Rd; south along NoFo Rd to the ODF/Private land boundary at section 36; east to the Clatsop/ Columbia county line; north along the county line and including NW 1/4 of section 30 to the southern boundary of section 18; east to the southeastern corner of section 17; north to Eastside Grade Rd; north on Eastside Grade Rd to Rock Cr; east along Rock Cr to the Columbia Rvr Mainline; north on the Columbia Rvr Mainline to Deep Cr; west and south along Deep Cr to the NE corner of section 19; west to the Clatsop/Columbia co line; south along the co line to the T4N/5N boundary; west along the T4N/5N line to the NW corner of S1 of T4N, R7W; southwest to Hwy 26 at MP 24; southeast along Hwy 26 to Sunset Rest Area, point of beginning. [MAP]

HUNTS 210G1 and 210G2: Central Saddle Mt - 100% public lands. Approximately 153 sq. mi. in Unit 10. All Oregon Department of Forestry administered lands within the following boundary: beginning at the Hwy 26 junction with Hwy 103, southeast on Hwy 26 to Rock Creek (just west of Sunset Rest Area), northeast down Rock Creek to the Clatsop/ Columbia county line, north on Clatsop/Columbia county line to Hwy 30, west on Hwy 30 to Hwy 202 at Astoria, southeast on Hwy 202 to Ebsen Rd (just west of Jewell Meadows Wildlife Area). northeast on Ebsen Rd to Sarajarvie Ridge Rd, northeast then southeast on Sarajarvie Ridge Rd to Beneke Rd, northeast on Beneke Rd to Walker Cr Rd, northeast on Walker Cr Rd to Crawford Ridge Rd, south on Crawford Ridge Rd to Hwy 202, west on Hwy 202 to Hwy 103 at Jewell, southwest on Hwy 103 to junction with Hwy 26, point of beginning. [MAP]

HUNTS 211A1, 211A2, 211A3 and 211A4: North Plains - 6% public lands. That part of Unit 11 beginning at Hwy 26 and Cornelius Pass Rd junction; west on Hwy 26 to Hwy 47; north on Hwy 47 to Fisher Rd; northeast on Fisher Rd to Bacona Rd; north on Bacona Rd to John Lee Rd; east on John Lee Rd to Buxton Lookout Rd: north on Buxton Lookout Rd to Bacona Rd; east on Bacona Rd to Shermans Mill Rd; southeast on Shermans Mill Rd to Fern Flat Rd; north on Fern Flat Rd to Greener Rd; west on Greener Rd to Burgdorfer Rd; east on Burgdorfer Rd to Pumpkin Ridge Rd; south on Pumpkin Ridge Rd to Smoke Ranch Rd; northeast on Smoke Ranch Rd to Dixie Mountain Rd; southeast on Dixie Mountain

Rd to Rocky Point Rd; east on Rocky Point Rd to Skyline Rd; southeast on Skyline Blvd Rd to Cornelius Pass Rd; south and west on Cornelius Pass Rd to Hwy 26, point of beginning. [MAP]

HUNT 211B: N Central Scappoose - 5% public lands. That part of Unit 11 beginning at Scappoose, northwest on the Scappoose-Vernonia Hwy to Hwy 47; north on Hwy 47 to Clatskanie; north on Clatskanie Rvr to state line in Columbia Rvr; southeast on state line to Willamette Rvr; southwest on Willamette Rvr to Multnomah Channel; northwest on Multnomah Channel to Hwy 30 at Sauvie Island bridge; northwest on Hwy 30 to Scappoose, point of beginning.

HUNT 211C: Banks - Beginning at the intersection of Hwy 26 and Hwy 47; west on Hwy 26 to Timber Rd; south on Timber Rd to the Hwy 6 junction; east on Hwy 6 to Hwy 47; northwest of Hwy 47 to Hwy 26 junction, point of beginning.

HUNTS 212A1 AND 212A2: Miami - Nehalem - 15% public lands. 80 sq mi in units 10 and 12 within 1 mi either side of the following Rds: Hwy 53 from Nehalem Hatchery to Hwy 101; N Fork Rd from Hwy 53 to Hwy 101; Foss Rd from Hwy 53 to the mouth of Cook Cr; Miami Foley Rd from Foss Rd to the mouth of Miami River and that part of Unit 12 east of Hwy 101 and west of Miami Foley Rd. [MAP]

HUNT 212B: Buick Canyon - 60% public lands. 15 sq mi in Unit 12 beginning at the Foss Rd junction with Sibley Rd; east on Sibley Rd to Buck Mt Rd; southeast on Buck Mt Rd to North Side Rd; east on North Side Rd to Clay Cr Rd junction; due south of the junction approximately 3/4 mi to S Fk Salmonberry Rvr; northeast along S Fk Salmonberry to Salmonberry Rvr; northwest on Salmonberry Rvr to Foss Rd; west on Foss Rd to Sibley Rd junction, point of beginning. [MAP]

HUNT 214: Trask - 42% public lands. All of Unit 14. There are specific weapon restrictions in the Cascade Head - Lincoln City area of the Trask Unit. See page 83.

HUNT 214A1 and 214A2: W Trask - That part of Unit 14 beginning at Tillamook; west on Netarts Hwy to Bayocean Rd (Three Capes Scenic Loop); north and west on Bayocean Rd to Cape Meares Loop Rd; south on Cape Meares Loop Rd. to the coast at Oceanside; south on coast to Proposal Rock; east from Proposal Rock to Hwy 101; southeast on Hwy 101 to the T5S/6S boundary; due east on the T5S/6S boundary to the corner of S34 and 35; northeast in a straight line to Castle Rock campground; north in a straight line to Hebo Lk campground; northeast in a straight line to Square Top Mt; northwest in a straight line to

High Peak; north in a straight line to Edwards Butte; northeast in a straight line to Gold Peak; northwest in a straight line through Peninsula Co Park to Hwy 6; west on Hwy 6 to Tillamook, point of beginning.

HUNT 214B1 and 214B2: Central Trask - 95% public land. That part of Unit 14 beginning at Beaver Dam Rd near the summit of Hwy 6; west on Hwy 6 to MP8 (Sylvan Cr); southeast in a straight line to TraskRvr Rd at Peninsula Park; west on Trask Rvr Rd to the mouth of Gold Cr; upstream on Gold Cr to Gold Cr Rd; east and south on Gold Cr Rd to Edwards Butte Rd; south on Edwards Butte Rd to Simmons Ridge Rd; east on Simmons Ridge Rd to BSM Rd south on BSM Rd to 3-7-7.1 (Grindstone Mt); east on 3-7-7.1 to Boundary Rd to Headquarters Grade; north on Headquarters Grade to Murphys Camp; north and east on 2-6-3 Rd (Flora Mainline) to N Fork Trask Rvr Rd at Neverstill: north and west on N Fork Trask Rvr Rd to Williams Rd; north on Williams Rd to 2500 Line Rd; north and west on 2500 Line Rd to Seven Cedars cross-over; north and east on Seven Cedars cross-over to C-Line Rd; north and east on C-Line Rd to Beaver Dam Rd; north on Bever Dam Rd to Hwy 6, point of

HUNT 214C: Wind Rvr - 28% public lands. 109 sq mi. That part of Unit 14 beginning at Willamina Cr Rd in Willamina; north on Willamina Cr Rd to Coast Cr Rd: west on Coast Cr Rd to Gilbert Cr Rd; north on Gilbert Cr Rd to Bald Mt Access Rd; north on Bald Mt Access Rd to Bible Cr Rd; west on Bible Cr Rd to Siuslaw NF FR 14; west on Siuslaw NF FR 14 to FR 2210; southwest on FR 2210 to FR 2282; south on FR 2282 to Hwy 22; southwest on Hwy 22 to powerline crossing at T5S, R9W, Sec 36; southeast on powerline to 9A Rd; south on 9A Rd to 9 Rd; south on 9 Rd to Hwy 18; east on Hwy 18 to Hwy 18 Business Route; northeast on Hwy 18 Business Route to Willimina Cr Rd; point of beginning. [MAP]

beginning. [MAP]

HUNT 214D: Beaver Cr - 8% public lands. 100 sq mi. That part of Unit 14: Beginning at Willamina Cr Rd in Willamina; north on Willamina Cr Rd to Coast Cr Rd; west on Coast Cr Rd to Gilbert Cr Rd; north on Gilbert Cr Rd to Bald Mt Access Rd; north on Bald Mt Access Rd to Homestead Tie Rd; southeast on Homestead Tie Rd to Willamina Cr Rd; northeast on Willamina Cr Rd to East Cr Rd; southeast on East Cr Rd to Green Top Rd; east on Green Top Rd to Gopher Valley Rd; north on Gopher Valley Rd to Peavine Rd; east on Peavine Rd to SW Old Sheridan Rd; north on SW Old Sheridan Rd to Hwy 99W; south on Hwy 99W to Hwy 18; south and west on Hwy 18 to Hwy 18 Business Route; west on Hwy 18 Business Route to Willamina Cr Rd, point of beginning. [MAP]

HUNT 214E: Pike - 5% public lands. 80 sq mi. That part of Unit 14: Beginning at McMinnville; southwest on Hwy 99W to SW Old Sheridan Rd; west on SW Old Sheridan Rd to Peavine Rd; west on Peavine Rd to White Rd: north on White Rd to Wanless Rd; northeast on Wanless Rd to High Heaven Rd; east on High Heaven Rd to Von Rd; northeast on Von Rd to Panther Cr Rd; northwest on Panther Cr Rd to Meadowlake Rd; east on Meadowlake Rd to Haskins Cr Rd; west on Haskins Cr Rd to Haskins Cr Guard Station; northwest on 100 line to Rd 121 in T3S, R6W Section 12; north on 121 to Rd 122; north on 122 to Rd 3-6-12.2; north on 3-6-12.2 to Kutch Cr Rd; north on Kutch Cr Rd to Upper Kutch Rd (in T3S,R6W section 1); north and east on Upper Kutch Rd to Boise Cascade's N Fairdale Rd; east and north on N Fairdale Rd to Fairdale Rd; north on Fairdale Rd to Old Railroad Grade Rd; east on Old Railroad to Rockyford Rd; north on Rockyford Rd to Pike Rd; southeast on Pike Rd to Hwy 47 at Yamhill; south on Hwy 47 to Hwy 99W; southwest on Hwy 99W to McMinnville, point of beginning. [MAP]

HUNTS 214F1 and 214F2: NE Trask - 15% public lands. That part of Unit 14 beginning at the junction of Hwy 8 and Hwy 47 (Forest Grove); south on Hwy 47 to Pike Rd (Yamhill); north and west on Pike Rd to Rockyford Rd; south on Rockyford Rd to Old Railroad Grade: west on Old Railroad Grade to 2-5-29.0 Rd (CCC Rd and Toll Rd); west and north on 2-5-29.0 Rd to 2-6-3 Rd at Murphy Camp; north and east on 2-6-3 Rd (Flora Mainline) to N Fork Trask Rvr Rd at Neverstill; north and west on N Fork Trask Rvr Rd to Williams Rd; north on Williams Rd to 2500 Line Rd; north and west on 2500 Line Rd to Seven Cedars Rd cross-over; north and east on Seven Cedars cross-over to C-Line Rd; north and east on C-line Rd to Beaver Dam Rd; north on Beaver Dam Rd to Hwy 6; east on Hwy 6 to junction with Hwy 8; south and east on Hwy 8 to Hwy 47, point of beginning. [MAP]

HUNT 214G: Panther Cr - 50% public lands. 16.5 sq. mi. That part of Unit 14 beginning at intersection of Alder Brook and Hwy 18 one mi east of Rose Lodge; north up Alder Brook to Widow Cr Ridge Rd; north on Widow Cr Ridge Rd to FR 115, south on 115 to Cascade Head Experimental FR (FR 1861), north and west on 1861 to US Hwy 101; south on Hwy 101 to Salmon River, east on Salmon River to Hwy 18 near Rose Lodge; east on Hwy 18 to Alder Brook, point of beginning. [MAP]

HUNT 214M: NE Trask - 15% public lands. That part of Unit 14 beginning at the junction of Hwy 8 and Hwy 47 (Forest Grove); south on Hwy 47 to Pike Rd (Yamhill); north and west on Pike Rd to Rockyford Rd; south on Rockyford Rd to Old Railroad Grade; west on Old Railroad Grade to 2-5-29.0 Rd (CCC

Rd and Toll Rd); west and north on 2-5-29.0 Rd to 2-6-3 Rd at Murphy Camp; north and east on 2-6-3 Rd (Flora Mainline) to N Fork Trask Rvr Rd at Neverstill; north and west on N Fork Trask Rvr Rd to Williams Rd; north on Williams Rd to 2500 Line Rd; north and west on 2500 Line Rd to Seven Cedars Rd crossover; north and east on Seven Cedars Rd crossover to C-Line Rd; north and east on C-line Rd to Beaver Dam Rd; north on Beaver Dam Rd to Hwy 6; east on Hwy 6 to junction with Hwy 8; south and east on Hwy 8 to Hwy 47, point of beginning. [MAP]

HUNT 214T: Trask Unit - 42% public lands. Unit 14. There are specific weapon restrictions in the Cascade Head - Lincoln City area of the Trask Unit. See page 83.

HUNT 215A1: Willamette Plus No. 1 - 1% public lands. All of Unit 15 and that part of Unit 18 as follows: 11 square mi east of Bellfountian Rd and north of Coon Rd. Special Restriction Monroe Subunit: Bag limit restricted to antlerless elk only from Aug. 24 - Oct. 31. 58 sq miles. Inside the following area within the Willamette Unit; beginning at the intersection of Llewellyn and Bellfountain Roads; east on Lewellyn Rd to Hwy 99; south on Hwy 99 to Smith Loop Rd; southeast on Smith Loop Rd to Hurlburt Rd; southeast on Hurlburt Rd to the Willamette River; south along the west bank of the Willamette River to Goracke Rd; west on Goracke Rd to Stow Pit Rd, west on Stow Pit Rd to Hwy 99 W; north on 99 W to Dawson Rd.; west on Dawson Rd. to Bellfountain; north on Bellfountain Rd to Llewellyn Rd: point of beginning. Hunting on William Finely Refuge requires a permit. See page 83.

HUNT 215A2: Willamette Plus No. 2 - 1% public lands. All of Unit 15 and that part of Unit 18 as follows: 11 sq mi east of Bellfountain Rd and north of Coon Rd. Hunting on William Finely Refuge requires a permit. See page 83.

HUNT 216B: SW Santiam - 30% public lands. That part of Unit 16 beginning at Lebanon, north on Brewster Rd. to Lacomb Rd.; east on Lacomb Rd to Kowitz Rd; north on Kowitz Rd to Baptist Church Dr; west on Baptist Church Dr to Richardson Gap Rd; north on Richardson Gap Rd to State Hwy 226; northeast on Hwy 226 to State Hwy 22; east on Hwy 22 to the western exterior boundary of the Willamette NF; south along the western exterior boundary of the Willamette NF to Hwy 20; west on Hwy 20 to Lebanon, point of beginning.

HUNTS 216C1, 216C2, and 216C3: Molalla - 25% public lands. That part of Unit 16 west of the western exterior boundary of Mt Hood and Willamette NF: Beginning at the junction of Hwy 211 and the Molalla FR; south and east on Molalla FR to N Fork Main Line; east on N Fork Main Line to Lukens Cr Rd; east

ELK HUNT DESCRIPTIONS

on Lukens Cr Rd to NF boundary; south on the NF boundary to the north bank of the N Santiam Rvr; west on the north bank of the N Santiam Rvr to Stayton-Scio Rd; north on Stayton-Scio Rd and Cascade Hwy to Hwy 213 at Silverton; north on Hwy 213 to Hwy 211; east on Hwy 211 to Molalla FR, point of beginning.

HUNT 216D: Sandy - 10% public lands. Those portions of unit 16 west of the western exterior boundary of the Mt Hood NF: Beginning at Interstate 84 at Benson State Park; west on Interstate 84 to Sandy River; southeast on the Sandy River to Teneyck Rd; south on Teneyck Rd to Hwy 211; southwest on Hwy 211 to Hwy 224; southeast on Hwy 224 to western exterior boundary of Mt Hood NF; north on western exterior boundary of Mt Hood NF to Interstate 84; point of beginning.

HUNT 216E: Green Mt - 18% public lands. 114 sq mi. That part of Unit 16 west of the western exterior boundary of Mt Hood NF. Beginning at Hwy 224 and Hwy 211 Junction in Estacada; south on Hwy 211 to Molalla FR; south and east on Molalla FR to N Fork Main Line; east on N Fork Main Line to Lukens Cr Rd; east on Lukens Cr Rd to Mt Hood NF boundary; north on western exterior boundary of Mt Hood NF to Hwy 224; west on Hwy 224 to Hwy 211 junction; point of beginning.

HUNT 216F: NW Santiam - 22% public lands. That part of Unit 16 outside of the western exterior boundary of the Mt Hood NF and Willamette NF beginning at the junction of Hwy 22 and Hwy 226; west on Hwy 22 to Cascade Hwy; north on Cascade Hwy to State Hwy 213 at Silverton; northeast on Hwy 213 to State Hwy 211; northeast on Hwy 211 to Hwy 26 at Sandy; east on Hwy 26 to Teneyck Rd; north on Teneyck Rd to Sandy River; northwest down Sandy River to I-84; northeast on I-84 to Benson State Park and Mt Hood NF boundary; south along the western exterior boundary of the Mt Hood NF and Willamette NF to Hwy 22; west on Hwy 22 to Hwy 226; point of beginning [MAP]

HUNT 216R: Santiam Bow - Those portions of Unit 16 in Linn and Marion Cos excluding Mt Hood NF and Willamette NF lands.

HUNT 216T: Santiam Unit - Unit 16, excluding the Willamette National Forest.

HUNT 217A: Lower Siletz Rvr - 25% public lands. 106 sq mi. That part of Unit 17 as follows: Beginning at the intersection of Hwy 101 and Hwy 18; east on Hwy 18 to Murphy Rd; south on Murphy Rd to 100 Rd; south on 100 to BLM Rd 6-8-35; east on 6-8-35 to 300 Rd; south and west on 300 to 100 Rd; south on 100 to 800 Rd; west on 800 to BLM Rd 7-9-20 (Box Canyon); west on 7-9-20 to 200 Rd (Gravel Cr Rd); southeast on 200 to 300 Rd; southwest on 300

to 4000 Rd (Werner Rd); west on 4000 to Siletz Rvr at Ichwhit County Park; downstream on Siletz Rvr to the Hwy 101 bridge; north on Hwy 101 to East Devils Lake Rd east and north on E. Devils Lake Rd to Hwy 101, then north on Hwy 101 to Hwy 18; point of begining. [MAP]

HUNT 217B: Upper Siletz Rvr - 10% public lands. 128 sq mi. Beginning at the bridge over the Siletz Rvr, on the south side of Siletz upstream along the north side of the Siletz Rvr to the confluence of the north and south forks of the Siletz Rvr; upstream along the S Fork to the Old Valsetz-Falls City bridge; east on Old Valsetz-Falls City Rd to 1300 Rd; northwest on the 1300 to Fanno Ridge Rd; northwest on Fanno Ridge Rd to BLM Rd 8-8-23; northwest on 8-8-23 to BLM Rd 8-8-11; north on 8-8-11 to BLM Rd 8-8-12; northeast on 8-8-12 to BLM Rd 8-7-23 (M4 and Blackrock mainline); north and west on 8-7-23 to 300 Rd; west on 300 to 100 Rd; south on 100 to 800 Rd; west on 800 to BLM Rd 7-9-20 (Box Canyon); west on 7-9-20 to 200 Rd; southeast on 200 (Gravel Cr Rd) to 300 Rd; southwest on 300 to 4000 Rd (Werner Rd); southwest on 4000 to the Siletz Rvr at Ichwhit Co Park; upstream along the Siletz Rvr to the bridge on the south side of Siletz, point of beginning. [MAP]

HUNT 217C: Dallas - 17% public lands. That part of Unit 17 beginning at Dallas; northeast on State Hwy 223 to State Hwy 22; Northwest on Hwy 22 to State Hwy 18; west on Hwy 18 to Murphy Rd; south on Murphy Rd to 100 Rd; south on Rd 100 Rd to BLM Rd 6-8-35; east on 6-8-35 to 300 Rd; south on 300 Rd to BLM Rd 8-7-23 (M4 and Blackrock mainline); east on Blackrock mainline to S-line; southwest on S-line to Fanno Ridge Rd; southeast on Fanno Ridge to 1300 Rd; southeast on 1300 Rd to old Valsetz-Fall City Co Rd; east on old Valsetz-Fall City Co Rd to Fall City; southeast on Bridgeport Rd (No 864) and Gardner Rd (No 865) to Hwy 223; north on Hwy 223 to Dallas, point of beginning. [MAP]

HUNT 218A: NE Alsea - 15% public lands. That part of Unit 18 beginning at the intersection of Hwys 99 and 20/34 in Corvallis; west on Hwy 34 to Philomath; west on Hwy 20 to Blodgett; north west on the Summit-Nashville Rd (Co Rd 180) to the Logsden Rd in Nashville; north on Logsden Rd to the Green Mt Rd; north on Green Mt Rd to the 1420 Rd; north on 1420 to 1400 Rd; west on 1400 Rd to the old Valsetz-Fall City main Co Rd; east on the old Valsetz-Fall City main Co Rd to Fall City, southeast on Bridgeport Rd (No 864), Gardner Rd (No. 865), Airlie Rd (No 7) to State Hwy 99; south on Hwy 99 to Corvallis, point of beginning. [MAP]

HUNT 218B: SW Alsea - 84% public lands. 468 sq mi. That part of Unit 18 south and west of the following line: Beginning at Waldport; east on State Hwy 34 to FR 3415; south on FRs 3415, 3412 and 3310 to Lobster Cr Rd; south and east on Lobster Cr Rd to Preacher Cr Rd; south on Preacher Cr Rd to FR 35; south on 35 to Panther Cr Rd; south on Panther Cr Rd to Deadwood Cr Rd; south on Deadwood Cr Rd to State Hwy 36, south to the north shoreline of Lake Cr. [MAP]

HUNT 218C: SE Alsea - 42% public lands. 381 sq mi. That part of Unit 18 south and east of the following line: Beginning at the intersection of Decker Rd and Bellfountain Rd; west on Decker Rd to State Hwy 34; southwest on Hwy 34 to FR 3415; south on FRs 3415, 3412 and 3310 to Lobster Cr Rd; south and east on Lobster Cr Rd to Preacher Cr Rd; south on Preacher Cr Rd to FR 35; south on 35 to Panther Cr Rd; south on Panther Cr Rd to Deadwood Cr Rd; south on Deadwood Cr Rd; south to the north shoreline of Lake Cr. [MAP]

HUNT 218D: SW Alsea Private Lands: - 0% public lands. PRIVATE LANDS ONLY within that part of Unit 18 south and west of the following line: Beginning at Waldport; east on State Hwy 34 to FR 3415; south on FRs 3415, 3412 and 3310 to Lobster Cr Rd; south and east on Lobster Cr Rd to Preacher Cr Rd; south on Preacher Cr Rd to FR 35; south on 35 to Panther Cr Rd; south on Panther Cr Rd to Deadwood Cr Rd; south on Deadwood Cr Rd to State Hwy 36, south to the north shoreline of Lake Cr. [MAP]

HUNT 218E: Central Alsea Private - 0% public lands. PRIVATE LANDS ONLY. Within that part of Unit 18 beginning at Newport; east on Hwy 20 to state Hwy 34 in Philomath; southwest on Hwy 34 to Waldport; north on Hwy 101 to Newport, point of beginning.

HUNT 218F: NW Alsea - 5% public lands. 263 sq mi. Beginning at the intersection of US Hwy 101 and US Hwy 20 in Newport; east on Hwy 20 to Co Rd 180 (Nashville Summit Rd) in Blodgett; northwest on Co Rd 180 to the Logsden Rd intersection at Nashville; north on Logsden Rd to Green Mt Rd (BLM Rd 10-8-23.1); north on Green Mt Rd to the 1420 Rd; north on 1420 Rd to the 1400 Rd (Luckiamute Rd); west and north on the 1400 Rd to Old Valsetz-Fall City Rd; west on the Old Valsetz-Fall City Rd to the bridge over the S Fork of the Siletz Rvr; downstream along the south side of the Siletz Rvr to US Hwy 101 in Kernville; then south on Hwy 101 to Newport, point of beginning. [MAP]

HUNT 219A: S Central McKenzie - 22% public lands. 803 sq mi. That part of Unit 19 beginning in Springfield; south on I-5 to Hwy 58; east on Hwy 58 to Lowell; east on N Shore Rd to Willamette NF boundary; north on NF boundary to FR 1806 (Little Fall Cr); northeast on FR 1806 to Willamette NF boundary; east on Willamette NF boundary to FR 1985;

northeast on FR 1985 to FR 19; north on FR 19 to Hwy 126; west on Hwy 126 to FR 15; north on FR 15 to FR 1509; northwest on FRs 1509 and 1510 to the Lane Co Line/Calapooia divide; west along the Lane Co Line/Calapooia divide to Brush Cr Rd; north on Brush Cr Rd to Hwy 228; west on Hwy 228 to 1-5; south on I-5 to Springfield, point of beginning. [MAP]

HUNTS 219B: NW McKenzie - 5% public lands. That part of Unit 19 beginning at the junction of I-5 and Hwy 34; south on I-5 to Hwy 228; east on Hwy 228 to Brush Cr Rd; south on Brush Cr Rd to the Lane Co Line/ Calapooia Divide; east on the Lane Co Line/ Calapooia Divide to the western exterior boundary of Willamette NF; north along the exterior boundary of the Willamette NF to Hwy 20, near Cascadia; west and north on Hwy 20 to Hwy 34; west on Hwy 34 to I-5, point of beginning. [MAP]

HUNT 219C: Horse Rock - 20% public lands. 210 sq mi. That part of Unit 19 beginning at Hwy 228 at I-5; east on Hwy 228 to Brush Cr Rd; south on Brush Cr Rd to Marcola Rd; south on Marcola Rd to I-105; west on I-105 to I-5; north on I-5 to Hwy 228, point of beginning. [MAP]

HUNT 219D: Scott Mt - 0% public lands. 103 sq mi. That part of Unit 19 beginning at junction of Hwys 228 and 20; west and north on Hwy 20 to Hwy 34; west on Hwy 34 to Steckly Rd; south on Steckly Rd, Sand Ridge Rd and Brownsville Rd to Hwy 228; east on Hwy 228 to Hwy 20 point of beginning. [MAP]

HUNT 219E: Pengra - 1% public lands. Approximately 14 sq. mi. That part of Unit 19 beginning at the junction of Hwy 58 and Parkway Rd; east on Hwy 58 to Jasper –Lowell Rd; north and west on Jasper-Lowell Rd to Parkway Rd; south on Parkway Rd to Hwy 58, point of beginning. State and Co parks within this hunt boundary are not open to big game hunting.

HUNT 219F: Oakridge Private Lands - 0% public lands. Shotgun and muzzleloader only. Private lands only in the following townships of Unit 19: T20S R3E, T21S R2E, and T21S R3E.

HUNT 219R: McKenzie Unit Bow - Unit 19 excluding Willamette NF Land.

HUNT 220A: Noti-Saginaw - 10% public lands. 308 sq mi. That part of Unit 20 beginning at Eugene; west on Hwy 126 to Poodle Cr Rd; north on Poodle Cr Rd to Hwy 36; west on Hwy 36 to BLM Rd 16-7-12.1; south on BLM Rds 16-7-12.1, 16-7-12, 16-7-23, 17-7-14 and 17-7-22.3 to Hwy 126; southwest on Hwy 126 to Penn Rd; east on Penn Rd and Co Rd 4335 to Crow; south from Crow on Territorial Hwy to I-5; north on I-5 to Eugene, point of beginning. [MAP]

HUNT 220B: W Siuslaw - 50% public lands. That part of Unit 20 west of the following line: From the intersection of State Hwy 38 and Weatherly Cr Rd (BLM Rd 22-9-14) east of Scottsburg; north on Weatherly and Big Cr Rds to Upper Smith Rvr Access Rd (BLM Rd 20-11-36); north on BLM Rd 20-11-36 to Twin Sisters; east from Twin Sisters on BLM Rds 20-8-17 and 20-7-8.2 (South Sister Cr Rd) to BLM Rd 19-7-25.1 (Oxbow Access Rd); east on 19-7-25.1 to Siuslaw Rvr Rd (BLM Rd 19-7-25) at Alma; west on BLM Rd 19-7-25 and BLM Rd 18-8-34 to State Hwy 126; west on Hwy 126 to the Siuslaw Rvr at Mapleton. [MAP]

HUNT 220C: E Siuslaw - 50% public lands. That part of Unit 20 east of the following line: From the intersection of Hwy 38 and Weatherly Cr Rd (BLM Rd 22-9-14) east of Scottsburg; north on Weatherly and Big Cr. Rds to Upper Smith Rvr Access Rd (BLM Rd 20-11-36); north on 20-11-36 to Twin Sisters; east from Twin Sisters on BLM Rds 20-8-17 and 20-7-8.2 (South Sister Cr Rd) to BLM Rd 19-7-25.1 (Oxbow Access Rd); east on 19-7- 25.1 to Siuslaw Rvr Rd (BLM Rd 19-7-25) at Alma; west on 19-7-25 and BLM Rd 18-8-34 to State Hwy 126; west on Hwy 126 to the Siuslaw Rvr at Mapleton. [MAP]

HUNT 220D: Elkton - 35% public lands. Southeast corner of Unit 20 in Umpqua Rvr drainage above Scottsburg. [MAP]

HUNT 221A: NW Indigo - 23% public lands. 415 sq mi in northwest corner of Unit 21 beginning at Cottage Grove; north on I-5 to State Hwy 58; southeast on Hwy 58 to Willamette NF boundary; west then south on Forest boundary to BLM Rd 23-1-13; west on 23-1-13 to 23-3-5.4 (Big Rvr Rd); northwest on Big Rvr Rd, London Rd, and S 6th St to I-5; north on I-5 to Cottage Grove, point of beginning. MAP]

HUNT 221C: Harness Mt: - 28% public lands. That part of unit 21 east of Sutherlin starting at junction of Nonpareil Rd (Co Rd 19) and Weyco Sutherlin Mainline; proceed east to junction with Weyco Rd 200; proceed south on Weyco Rds 200 to 210 to 217 to BLM Rd. 24-3-35; proceed east on 24-3-35 to 24-3-31.2 (becomes Weyco 318 Rd); proceed east and north on 318 to BLM 24-2-27.1; proceed east and south on 24-2-27.1 to 25-2-2.1 to Rock Creek Rd (26-3-1.0); north and east on Rock Cr Rd to 23-3-5.4; north and west on 23-3-5.4 to London and London Hill (Co Rd 8A); west on London Hill Rd to the powerline crossing in section 30 (Unit boundary line); follow powerline south and west to Romie Howard Rd (Co Rd 69); south and east on Romie Howard Rd to BLM Rd 23-4-34; south on 23-4-34 to 24-4-14; south on 24-4-14 to 24-4-22; north and east on 24-4-22 to 24-3-20; east on 24-3-20 to Nonpareil Rd (Co Rd 19); northeast on Rd 19, to point of beginning.

HUNT 221D: S Indigo Private Lands - 0% public lands. PRIVATE LANDS ONLY within that portion of Unit 21 in Douglas Co.

HUNT 221E: Mosby - 35% public lands. That part of Unit 21 beginning at the intersection of I-5 and Row Rvr Rd at Cottage Grove; east on Row Rvr Rd to Sharps Cr Rd; southeast on Sharps Cr Rd to BLM Rd 23-1-12; southwest on BLM Rd 23-1-12 and 23-1-13 to 23-3-5.4 (Big Rvr Rd); northwest on Big Rvr Rd, London Rd, and S 6th St to I-5; north on I-5 to the intersection of Row Rvr Rd, point of beginning. [MAP]

HUNT 221R: N Indigo Bow - 23% public lands. 415 sq mi in northwest corner of Unit 21 beginning at Cottage Grove; north on I-5 to State Hwy 58; southeast on Hwy 58 to Willamette NF boundary; south on Forest boundary to BLM Rd 23-1-13; west on 23-1-13 to 23-3-5.4 (Big Rvr Rd); northwest on Big Rvr Rd, London Rd, and S 6th St to I-5; north on I-5 to Cottage Grove, point of beginning. [MAP]

HUNT 221T2: Sutherlin - 25% public lands. That part of unit 21 east of Sutherlin starting at junction of Nonpareil Road (Co Rd 19) and Gassy Cr (BLM 25-4-2.0) proceed east and south on 2.0 to jet with road 25-4-12.1; proceed east and south on 12.1 and it becomes 25-3W-36.0, and continue on 36.0 to Rock Creek Road (26-3-1.0); north and east on Rock Cr Rd to 23-3-5.4; north and west on 23-3-5.4 to London and London Hill (Co Rd 8A); west on London Hill Rd to the powerline crossing in section 30 (Unit boundary line); follow powerline south and west to Romie Howard Rd (Co Rd 69); south and east on Romie Howard Rd to BLM Rd 23-4-34; south on 23-4-34 to 24-4-14; south on 24-4-14 to 24-4-22; north and east on 24-4-22 to 24-3-20; east on 24- 3-20 to Nonpareil Rd (Co Rd 19); south and west on Co Rd 19 to point of beginning. Roseburg Forest Products lands in the Hinkle Cr drainage will be open to hunting on weekends only.[MAP]

HUNT 222A: Dixon Private Lands -0% public lands. PRIVATE LANDS ONLY in Unit 22.

HUNT 223A1, 223A2 and 223T: Melrose Unit - 14% public lands. All of Unit 23.

HUNT 224T2: Callahan - 11% public lands. 111 sq. mi. In Unit 24, west of Roseburg, at the junction of Callahan Rd (Co Rd 174) and BLM Rd 27-7-4.0 (Rd 5340); southwest on 27-7-4.0 to Reston Rim Rd (Weyerhaeuser 9540 & 28-8-3.0); south and west on 28-8-3.0 to 28-8-9.1; west to Burnt Mt Rd (28-8-16.0); north and west on 28-8-16.0 to Burnt Ridge Rd (27-9-24.0); north on 27-9-24.0 to 26-9-8.0; north and west on 26-9-8.0 to Rd 5000 (Williams Rvr Rd); east on Rd 5000 to 7000 (Bottom Cr Rd); north and east on Rd 7000 to Rd 2550; Rd 2550 north to Rd 2000 (Bateman Rd); east on Rd 2000 to 8420 Rd; southeast on 8420 to 8800; south and east on

ELK HUNT DESCRIPTIONS

8800 (25-8-1.0); to 8500; east and south on 8500 to 5340; southeast on 5340 to junction of Co Rd 174 and 27-7-4.0, point of beginning. [MAP]

HUNTS 224T3: Old Blue -10% public lands. 156 sq mi. That part of Unit 24 southwest of Elkton starting at junction of Loon Lake Rd (Co Rd 3) and Soup Cr (Co Rd 72 & BLM 23-9-19.0); east on 23-9-19.0 to 23-9-4.0; south and east on 23-9-4.0 to 23-9-28.0, south & east on 23-9-28.0 to Section 4 (1 mi east of Old Blue); south & east 1/2 mi to 24-8-20 becoming 3606 Rd (Bateman Rd); south and west on 3606 becoming Rd 2000 (still Bateman Rd); south and west on Rd 2000 to 2550; south on 2550 to 7000 Rd (Bottom Cr Rd); southwest on Rd 7000 to 5000 Rd (Williams Rvr Rd); northwest on Rd 5000 to 4000 Rd (E Millicoma Rvr Rd); west on 4000 to 1000 Rd (Matson Cr Rd); north and east on 1000 to Loon Lake Rd (Co Rd 3); east and north on Co Rd 3 to junction of Soup Cr, point of beginning. [MAP]

HUNT 224C: Tioga Private - 0% public lands. PRIVATE LANDS ONLY in Unit 24.

HUNT 225A: N Sixes - 8% public lands. That portion of Unit 25 north of the following line: From the mouth of Sixes Rvr upstream following Sixes Rvr and Middle Fork Sixes Rvr to NF boundary in Section 13, T32S, R13W; east and north on NF boundary to Salmon Cr; northeast on Salmon Cr to Powers Hwy.

HUNT 225B: Curry Private - 0% public lands. Private lands in that part of Unit 25 south of the following line: From the mouth of the Sixes Rvr upstream following Sixes Rvr and Middle Fork Sixes Rvr to the NF boundary in Section 13, T32S, R13W; east and north on Forest boundary to Salmon Cr; northeast on Salmon Cr to Powers Hwy; and private lands in that portion of Unit 27 in Curry Co.

HUNT 226A: Powers Unit Private - 0% public lands. PRIVATE LANDS ONLY in Unit 26.

HUNT 228A and 228T: Applegate-Evans Cr - 35% public lands. All of Units 28 and 29.

HUNT 230A, 230R and 230T2: W Rogue - 35% public lands. That part of Unit 30 west of the following line: Beginning at State Hwy 62 and Butte Falls-Prospect Rd; south on Butte Falls-Prospect Rd to Butte Falls Fish Lk Rd southeast of Butte Falls; southeast on Butte Falls Fish Lk Rd to State Hwy 140; east on Hwy 140 to boundary of Unit 30; south on Unit boundary to Oregon-California State line; and that part of Unit 22 in Jackson Co south of the NF exterior boundary. [MAP]

HUNTS 233X and 233Y: Sprague - 75% public lands. That part of Unit 33 east of US Hwy 97.

HUNT 234A: Little Rvr - 50% public lands. Those parts of units 34 and 35 beginning at Burgess Rd and US Hwy 97; west on Burgess Rd to Ponderosa; west on Ponderosa to FR 4320; south on FR 4320 to Masten Rd; south and west on Masten Rd to FR 6203; west on 6203 to FR 6224; west on 6224 to FR 6220; south on 6220 to FR 62; south on 62 to US Hwy 97; south on Hwy 97 to USFS Rd 9775; east on 9775 to FR 9775-770; north on 9775-770 to Hwy 31; northwest on Hwy 31 to Hwy 97, point of beginning. [MAP]

HUNT 234B: Tumalo - 47% public lands. 415 sq mi in northeast part of Unit 34 and southeast part of Unit 39. Beginning at Deschutes Rvr at Tumalo; north on Deschutes Rvr to confluence with Whychus Cr; southwest on Whychus Cr to intersection with USFS 16 road in Sisters. South on USFS 16 road to junction of USFS 16x46-370. South on USFS 370 to jct with USFS 46 road (Century Drive), east and north on USFS 46 to Bend. From Bend, north on US Hwy 97 to jct with Hwy 20 west. Northwest on Hwy 20 west to Deschutes River in Tumalo, point of beginning. [MAP]. Please note: The Metolius and Tumalo winter range road closure are in effect in portions of the hunt area. Motor vehicles are not allowed on closed roads within the closure area.

HUNT 234M: E Cascade - 70% public lands. Units 34 and 39; that part of Unit 38 west of US Hwy 97 and south of US Hwy 26; and that part of Unit 77 west of Hwy 97.

HUNT 234T: E Cascade - Units 34, 39 and 77 west of Hwy 97.

HUNT 235A: Badlands - 65% public lands. 405 sq mi. That part of Unit 35 beginning a Bend southeast on Hwy 20 to junction with Millican Rd; north on Millican Rd to Bear Cr Rd; east on Bear Cr Rd to Hwy 27; north on Hwy 27 to Prineville and Hwy 126; west on Hwy 126 to Redmond and Hwy 97; south on Hwy 97 to Bend, point of beginning. [MAP]

HUNTS 235M, 235T, 235X and 235Y: Paulina - **E Fort Rock** - 75% public lands. All of Unit 35 and that part of Unit 77 east of US Hwy 97.

HUNT 236A: Maury-Hampton Butte - 53% public lands. That part of Unit 36 outside exterior boundary of Ochoco NF.

HUNT 237A: N Ochoco - 12% public lands. 235 sq mi of the northern part of Unit 37. Beginning at Mitchell east on Hwy 26 to Dayville; south on the South Fork John Day River to Tunnel Cr to Ochoco NF (ONF); west along exterior boundary of the ONF to Hwy 26; east on Hwy 26 to Mitchell, point of beginning. [MAP]

HUNT 237B: Crooked Rvr - 12% public land. 461 sq mi in the southern part of Unit 37. Beginning at the town of Prineville east on Hwy 26 to Ochoco NF (ONF) boundary; east along exterior boundary of the ONF and selected BLM lands (BLM lands adjoining the ONF and along the NF Crooked Rvr) to where Forest Rd 58 exits the east side of the ONF; east on Forest Rd 58 to the South Fork John Day Rvr (SFJDR); south on SFJDR to Grant Co Rd 67; west on Grant Co Rd 67, Crook Co Rd 112 and State Hwy 380 to the Crooked River; west on Crooked Rvr, Prineville Res to Hwy 27 at Bowman Dam; northwest on Hwy 27 to Prineville and Hwy 26, point of beginning. [MAP]

HUNTS 237C1 and 237C2: Ochoco Private - 16% public land, 893 sq mi That part of Unit 37 outside the exterior boundary of the Ochoco NF. Private "in-holdings" within the Ochoco NF are closed to hunting with this tag.

HUNT 238A: SW Grizzly - 17% public lands. 450 sq mi of Unit 38 in portions of T10, 11, 12, 13, 14S and R13, 14, 15, 16, 17 and 18E. [MAP]

HUNT 238B: N Grizzly Private - 0% public lands. PRIVATE LANDS ONLY. 326 sq mi of units 38, 40 and 43 in parts of T6, 7, 8, 9 and 10S, R14, 15, 16, 17, 18, 19 and 20E. [MAP]

HUNTS 238C1 and 238C2: Grizzly Private - 0% public lands. PRIVATE LANDS ONLY in Unit 38.

HUNT 240A: Maupin-W Biggs - 7% public lands. All of Unit 40 and that part of Unit 43 west of John Day Rvr.

HUNT 240B: Maupin-West Biggs Private: -100% Private lands. All private lands within Unit 40 and Unit 43 west of the John Day River.

HUNT 240T Maupin-W Biggs - 7% public lands. All of Unit 40 and that part of Unit 43 west of the John Day Rvr.

HUNT 241A: The Dalles Watershed - 100% public lands. That part of Unit 41 as follows: 22 sq mi in Unit 41 southwest of The Dalles within the boundaries of The Dalles Watershed. This area is closed to motor vehicles. Entry is allowed only by City of The Dalles permit, only for the duration of the hunt. Any entry into watershed at other times or by persons other than tag holders is prohibited. The City of The Dalles entry permits are limited to persons with a valid ODFW controlled hunt tag. After a tag holder harvests an animal, one person may accompany the permit holder to help remove the animal. Persons unable to hunt alone should apply as a party or not apply for this hunt. [MAP]

HUNT 241B and 241T: White Rvr-Hood - 50% public lands. All of units 41 and 42.

HUNTS 241C1 and 241C2: N White Rvr - **Hood** - 50% public lands. All of Unit 42 and that part of Unit 41 north of Dufur Mill Rd (FR 44).

HUNT 241D: Larch Cr - 20% public lands. That part of Unit 41 beginning at Dufur; south on Hwy 197 approximately 12 mi to Tooter Cr Big Game Fence; northwest on Big Game Fence to Friend Rd; west on Friend Rd to FR 2730; west on 2730 to Forest trail 457; northeast on 457 to Fifteenmile Cr; east on Fifteenmile Cr to NF boundary; north on Forest boundary to FR 44; east on 44 to Dufur, point of beginning. [MAP]

HUNT 244T: Umatilla - All of units 44, 49, 54, 55 and that part of Unit 43 east of the John Day Rvr.

HUNTS 245A1 and 245A2: N Fossil Private - Private lands only within that part of Unit 45 north of State Hwy 19.

HUNTS 245B1 and 245B2: S Fossil Private - Private lands only within that part of Unit 45 south of State Hwy 19.

HUNT 245C: N Fossil - 14% public lands. That part of Unit 45 north of State Hwy 19.

HUNTS 245D1, 245D2, and 245D3: S Fossil - 10% public lands. That part of Unit 45 south of State Hwy 19.

HUNT 245E: Fossil-E Biggs Agri - 8% public lands. That part of Unit 45 that is on or within one mi of agricultural lands and that portion of Unit 43 that is east of the John Day Rvr that is on or within one mi of agricultural lands and that portion of Unit 44 west of Rock Cr that is on or within one mi of agricultural lands or active CRP lands. Agricultural lands are defined on the definitions page.

HUNT 246A: W Murderers Cr - 65% public lands. That part of Unit 46 west of US Hwy 395.

HUNT 246B: E Murderers Cr - 65% public lands. That part of Unit 46 east of US Hwy 395.

HUNT 246D: Upper John Day Rvr - 7% public lands. Those parts of units 46, 47 and 65 as follows: In Unit 46: from US Hwy 26 Dog Cr intersection; south on Dog Cr to a line 1/2 mi south of exterior NF boundary from Dog Cr to John Day Rvr. In Unit 65: west of a line 1/2 mi east of the exterior boundary of NF from Rail Cr to Hwy 26 at Dixie Summit. In Unit 47 south from Dixie Summit, west on FS Rd 096 to Ella Gulch; downstream on Ella Gulch to Dixie Cr; downstream on Dixie Cr to the junction of Dixie Cr and the north edge of Section 26; west on sections 26, 27, 28 and 29 to exterior boundary on NF; west on exterior boundary to US Hwy 395. South on US Hwy 395 to 395/26 intersection; east on Hwy 26 to Dog Cr, point of beginning. [MAP]

HUNT 246E: Murderers Cr Private Lands Plus - 0% public lands. PRIVATE LANDS ONLY in Unit 46 and that part of Unit 65 starting at the junction of Co Rd 62 and the Malheur NF boundary; north on the exterior forest boundary to the junction of Hwy 26; southwest on Hwy 26 to the junction of Co Rd 62, point of beginning. ALL applicants for this hunts must be listed on a Landowner Permission Form of a qualified landowner within the hunt area. You are still eligible to hunt on other private lands within the entire hunt area, but must have permission to hunt at least one property via the form.

HUNT 246T1: Murderers Cr - Northside - Units 46 and 47.

HUNT 246T2: Flat Cr - 70% public land. That part of Unit 46 beginning at Dayville; east on Hwy 26 to NF Rd 21; south on NF Rd 21 to the exterior boundary of the NF; west on the exterior boundary of the NF to the exterior boundary of the Phillip W. Schneider WA (PWSWA); follow the PWSWA boundary west; continue south to the southern boundary neer Deer Cr; west to the S Fork John Day, continue to follow the west boundary of the PWSWA north to the point where the most norhtern boundary of the PWSWA crosses the S Fork John Day Rvr; from this point, travel north on the S Fork John Day Rvr to Dayville; point of beginning. Contact information for cooperating surrounding private landowners will be provided. [MAP]

HUNTS 247A1 and 247A2: Northside Private Lands - 0% public lands. OPEN AREA: Private lands only in Unit 47; by permission from landowner. ALL applicants for these hunts must be listed on a Landowner Permission Form of a qualified landowner within the hunt area. You are still eligible to hunt on other private lands within the hunt area, but must have permission to hunt at least one property via the form.

HUNT 247B: W Northside - 30% public lands. That part of Unit 47 west of US Hwy 395.

HUNT 247C: E Northside - 90% public lands. That part of Unit 47 east of US Hwy 395.

HUNTS 247D1 and 247D2: Northside - Ritter Private - 0% public lands. PRIVATE LANDS ONLY in that part of Unit 48 south and east of N Fork John Day Rvr and all of Unit 47. ALL applicants for these hunts must be listed on a Landowner Permission Form of a qualified landowner within the hunt area. You are still eligible to hunt on other private lands within the hunt area, but must have permission to hunt at least one property via the form.

HUNTS 248A1 and 248A2: Heppner - 38% public lands. That part of Unit 48 north and west of N Fork John Day Rvr.

HUNTS 248B1 and 248B2: Ritter - 8% public lands. That part of Unit 48 south and east of N Fork John Day Rvr.

HUNT 248C: Monument - 0% public lands. Private lands only in that part of Unit 48 located south of exterior boundary of Umatilla NF and north of mainstem and N Fork John Day Rvr.

HUNT 248D: Heppner - 38% public lands. That part of Unit 48 north of mainstem and N Fork John Day Rvr.

HUNT 248E: Willow Creek - 0 % public lands. Private lands only in that part of unit 48 north of the exterior boundary of the Umatilla NF. This includes private lands east of the NF boundary and north of FR 53 to Hwy 395. [MAP]

Hunt 248M: Pole Cr - 100% public lands. All public lands within the Unit 48.

Hunt 248R: Heppner Bow - 38% public lands. That part of Unit 48 north and west of N Fork John Day Rvr.

HUNT 249B: McKay Cr - 5% public lands. That part of Unit 49 north of East Birch Cr Co Rd (including Indian Lk Rd).

HUNT 249C: Central Ukiah - 35% public lands. That part of Unit 49 south of East Birch Cr Co Rd, Indian Lake Rd and FR 21, and north of Hwy 244.

HUNT 249D: South Ukiah - 70% public lands. That part of Unit 49 south of Hwy 244.

HUNT 251A and 251C: N Sumpter - 40% public lands. That part of Unit 51 north of the following ine; Beginning at the I-84 overpass of Burnt River Canyon Ln; west on Burnt River Canyon Ln to Burnt River Canyon Rd; west on Burnt River Canyon Rd to Hwy 245; west on Hwy 245 to Hwy 26.

HUNTS 251B1, 251B2 and 251D: S Sumpter - 25% public lands. That part of Unit 51 south of the following line; Beginning at the I-84 overpass of Burnt River Canyon Ln; west on Burnt River Canyon Ln to Burnt River Canyon Rd; west on Burnt River Canyon Rd to Hwy 245; west on Hwy 245 to Hwy 26.

HUNTS 251E1 and 251E2: Elkhorn Mt - 70% public lands. This hunt area is mostly rugged terrain with few Rds; hunters should be prepared. That part of Unit 51 beginning at Baker City, south on Hwy 7 to FR 6550 (near McEwen); north on 6550 to FR 6530; east and north on 6530 to FR 6510; east and north on 6510 to Elkhorn Ridge; northwest on Elkhorn Ridge to Anthony Lks Rd; east on Anthony Lks Rd to Foothill Rd; south on Foothill Rd to Muddy Cr Rd; east on Muddy

ELK HUNT DESCRIPTIONS

Cr Rd to Pocahontas Rd; south and east on Pocahontas Rd to Baker City, point of beginning. [MAP]

HUNTS 251M1 and 251M2: Elkhorn - All private lands in Unit 51 and the Auburn and Muddy Creek tracts of the Elkhorn Wildlife Area. Elkhorn Wildlife Area is closed to public access Dec. 1 - April 10.

HUNTS 252A1, 252A2 and 252T1: Starkey - 67% public lands. All of Unit 52 excluding the Starkey Experimental Forest and Range fenced enclosure and a 1/4-mi buffer outside the exterior 8-ft fence.

HUNT 252B: S Starkey - 60% public lands. All of Unit 52 south of State Hwy 244.

HUNT 252C: S Starkey Private - 0% public lands. PRIVATE LANDS ONLY in that part of Unit 52 south of State Hwy 244, excluding Elkhorn WA.

HUNT 252D1, 252D2, 252D3, 252D4 and 252R1: Starkey Experimental Forest - That part of Unit 52 as follows: approximately 30 sq mi of Starkey Experimental Forest and Range enclosure located within Unit 52. A ¼-mi buffer along all 8-ft high fences, the 900-acre feed area, 1,500 acre Campbell Fla, and 3,600 acre intensive timber management area are closed to all hunting except as permitted by ODFW research personnel prior to any hunt. Hunters shall agree to participate in research collections and activities, which will include a general questionnaire about the hunting experience.

HUNT 252E1, 252E2, 252R2: Shaw Mt and 252E3 Peach Cr: - 23% public lands. That part of Unit 52 as follows: Beginning 7 mi. south of La Grande at junction of I-84 and FR 43; west and south on FR 43 to FR 4315; south and east on FR 4315 to Wolf Creek Ln to I-84 and north to point of beginning.

HUNT 252F: Starkey - 77% public lands. All of Unit 52 north of Hwy 244, excluding the Starkey Experimental Forest and Range fenced enclosure and 1/4 mile buffer outside the exterior 8 ft. fence.

HUNT 252T2: Glass Hill - Beginning at La Grande; west on Morgan Lake Rd to Glass Hill Rd; south on Glass Hill Rd to FR 4305, south and east on FR 4305 to FR 43 (Ladd Creek Rd); east on the 43 road to I-84; I-84 north to Foothill Rd to La Grande.

HUNT 253A1 and 253A2: S Catherine Cr Private - 0% public land. Private lands only in that part of Unit 53 south of Hwy 237 from Island City to Cove and Mill Cr Rd from Cove to Moss Springs Campground and that portion of unit 63 north of Hwy 203. **HUNT 253B: S Catherine Cr** - 40% public lands. That part of Unit 53 south of Hwy 237 from Island City to Cove and Mill Cr Rd from Cove to Moss Springs Campground.

HUNTS 253C1 and 253C2: Mt Harris - 20% public lands. That part of Unit 53 north of Hwy 237 from Island City to Cove and Mill Cr Rd from Cove to Moss Springs Campground. [MAP]

HUNT 254A: Pumpkin Ridge - 25% public lands. That part of Unit 54 beginning at Elgin; south on State Hwy 82 approximately 4-1/4 mi to Courtney Ln; west on Courtney Ln to Summerville Rd; north on Summerville Rd to Dry Cr Ln; west on Dry Cr Ln to Craig Lp; northwest on Craig Lp to Ruckel Rd; northwest on Ruckel Rd (FR 32) to FR 31; north on 31 to FR 3738 (Phillips Cr Rd); on Mill Cr to Mill Cr Watershed intake, point of beginning. [MAP]

HUNTS 254M1 and 254M2: Union Agri - 5% public lands. On or within 1 mi of agricultural lands in Unit 52 and those portions of units 53, 54, 56, and 57 on or within 1 mi of agricultural lands in Union Co, excluding Elkhorn WA from Dec. 1 - Jan. 31. Agricultural lands are described on definitions page 87.

HUNT 255A: Mill Cr Watershed - 100% public lands. That part of Unit 55 beginning at Mill Cr Watershed intake at Mill Cr; north on Intake Ridge trail to Oregon-Washington state line in T6N, R38E, Section 15; east on state line to FR 64 (Skyline Rd); southwest on 64 to FR 65 (Tiger Canyon Rd); southwest on FR 65 to Indian Ridge trail; northwest on Indian Ridge trail to Tiger Cr Bridge on Mill Cr; east on Mill Cr to Mill Cr Watershed intake, point of beginning. See page 86 for specific regulations prior to applying for hunt. [MAP]

HUNT 255B: Walla Walla Private - 0% public lands. PRIVATE LANDS ONLY in that part of Unit 55 outside the exterior boundary of the NF.

HUNTS 255R1 and 255R2: Walla Walla Bow - 33% public lands. All of Unit 55 except for the Mill Cr Watershed. See 255A for hunt description.

HUNTS 255X, 255Y1, and 255Y2: Walla Walla - 33% public lands. All of Unit 55 except for the Mill Cr Watershed. See 255A for Mill Cr. Watershed hunt description.

HUNT 256A: Bartlett Bench - 10% public lands. That part of Unit 56 beginning at Troy; west on Wenaha Rvr to Crooked Cr; north on Crooked Cr to Washington state line; east on state line to Grande Ronde Rvr; southwest on Grande Ronde Rvr to Troy, point of beginning. [MAP]

HUNT 257A: Elk Cr - 20% public lands. That part of Unit 57 south and east of following line: Beginning on Unit 57 boundary at Enterprise; north on Hwy 3 to Charlois Rd (FR 46); southeast on Charlois Rd to FR 4605; north on 4605 to FR 4605-200; north on 4605-200 to FR 4615; north on 4615 to north boundary of Section 9 (T3N, R45W); east on north boundary of section 9 and 10 to Unit 57 boundary at Joseph Cr. [MAP]

HUNTS 257B1 and 257B2: Flora - 5% public lands. That part of Unit 57 beginning at Day Ridge Rd; west on Day Ridge Rd to the line between Sections 28 and 29 (T4N, R44E); north on section line to Shamrock Cr; northwest on Shamrock Cr to Courtney Cr; northwest on Courtney Cr to Grande Ronde Rvr; northeast on Grande Ronde Rvr to Oregon-Washington state line; east on state line to Joseph Cr; southwest on Joseph Cr to Wallowa-Whitman Forest boundary; southwest on Forest boundary to Hwy 3; south on Hwy 3 to Day Ridge Rd, point of beginning. [MAP]

HUNT 257C: Whisky Cr - 0% public lands. That part of Unit 57 beginning at Enterprise; northwest on Hwy 82 to Promise Rd; north on Promise Rd to Dry Cr; east on Dry Cr to Troy Rd; north on Troy Rd to Tope Cr Lookout Rd; southeast on Tope Cr Lookout Rd to Whisky Cr Rd; south on Whisky Cr Rd to Middle Fork Whisky Cr; east on Middle Fork Whisky Cr to Hick Springs Rd, northeast on Hick Springs Rd to Hwy 3; south on Hwy 3 to Enterprise, point of beginning.

HUNT 257D: E Sled Springs - 10% public lands. That part of Unit 57 east of Powwatka Ridge Rd.

HUNT 257E: W Sled Springs - 25% public lands. That part of Unit 57 west of Powwatka Ridge Rd.

HUNT 257F: Cricket Flat - 0% public lands. That part of Unit 57 west of Wallowa Rvr.

HUNTS 258A1, 258A2, 258A3, 258A4 258A5, 258A6, and 258A7 Zumwalt - 5% public lands. That part of Unit 57 south and east of the following line: Beginning at Enterprise; north on Hwy 3 to Co Rd 646 (Swamp Cr Ln); southeast on Swamp Cr Ln to Co Rd 797 (Elk Mt Rd); north on Co Rd 797 to Co Rd 749 (Beaver Cr Rd); northeast on Co Rd 749 to FR 80; northwest on FR 80 to FR 46; northeast on FR 46 to Crow Cr and that part of Unit 58 south of the following line: Beginning where Crow Cr Rd crosses Chesnimnus Cr; east on Chesnimnus Cr to Pine Cr; southeast on Pine Cr to Alder Cr; southeast on Alder Cr to FR 990; east on 990 to FR 46; north on FR 46 to township line separating T2 and 3N; east on township line to Imnaha Rvr. [MAP]

HUNTS 259X and 259Y: Snake Rvr Unit - 92% public lands. All of Unit 59. NOTE: Private lands on Imnaha Rvr may limit access to west portion of Unit 59.

HUNT 260A: Alder Slope - 40% public lands. That part of Unit 60 beginning at Enterprise; south and east on Hwy 82 to BC Cr; up BC Cr through BC Saddle to Twin Cr; down Twin Cr to Hurricane Cr; north on Hurricane Cr to Little Granite Cr; up Little Granite Cr to summit of Lostine-Hurricane Divide; north on Lostine-Hurricane Divide through Ruby Peak and Murray Saddle to Eagle Cap Wilderness boundary; north and west on wilderness boundary to Silver Cr; down Silver Cr to Lostine Rvr; north on Lostine Rvr to Rd 8250; northwest on Rd 8250 to Co Rd 515; north on 515 to Hwy 82; southeast on Hwy 82 to Enterprise, point of beginning. [MAP]

HUNT 260M: Eagle Cap - 100% Public land. That portion of the Unit 60 within the Eagle Cap Wilderness boundary.

HUNT 261A1 and 261A2: Clear Lake - Deadhorse - 55% public lands. That part of unit 61 beginning at the junction of Hwy 350 (Imnaha Hwy) and county Rd 674 (Rail Canyon); south and east on Rd 674 to Co Rd 805; east on Rd 805 to Big Sheep Cr.; north on Big Sheep Cr. to Hwy 350; southwest on Hwy 350 to junction of Hwy 350 and Co. Rd. 674, point of beginning.

HUNTS 265A1, 265A2 and 265A3: W Beulah - 80% public lands. That part of Unit 65 west of the following line: Beginning at the junction of Hwy 20 and N Fork of Malheur Rvr at Juntura; north on N Fork Malheur Rvr to Little Malheur Rvr; then northerly on Little Malheur Rvr to FR 16; north and east on 16 to Hwy 26 east of Unity.

HUNTS 265B1, 265B2, 265B3 and 265C: E Beulah and Bully Cr. - 50% public lands. This hunt occurs in an elk de-emphasis zone with

liberal hunting seasons designed to control elk populations. It is not intended to be a quality hunting opportunity. That part of Unit 65 east of the following line: Beginning at the junction of Hwy 20 and N Fork of Malheur Rvr at Juntura; north on N Fork Malheur Rvr to Little Malheur Rvr; northerly on Little Malheur Rvr to FR 16; north and east on 16 to Hwy 26 near Murray Reservoir.

HUNT 265M: E Grant - 85% public lands. That part of Unit 65 that drains into John Day Rvr system and that part of Unit 46 east of US Hwy 395. [MAP]

HUNTS 266A1 and 266A2: Drewsey Valley

- 55% public lands. Those parts of units 65 and 66 as follows: In Unit 65 beginning at the junction of the Drewsey Rd (Co Rd 305) and US Hwy 20; north on the Drewsey Rd to the Otis Valley Rd (Co Rd 304) to the Malheur NF boundary; east and north along the Malheur NF exterior boundary to the N fork Malheur Rvr; south on the N Fork Malheur Rvr to US Hwy 20; west on US Hwy 20 to the point of the beginning Drewsey Rd (Co Rd 305). In Unit 66 beginning at the junction of US Hwy 20 and the Drewsey Rd (Co Rd 305); west on US Hwy 20 to the Rattlesnake Rd (Co Rd 102); north on the Rattlesnake Rd to the Malheur NF boundary; east and north on the Malheur NF exterior boundary to the Otis Valley Rd (Co Rd 304); south on Otis Valley Rd to Drewsey Rd (Co 305) to US Hwy 20, the point of beginning. National Forest land, as well as state, private and other lands within the exterior boundary of the NF are excluded from the hunt area.

HUNTS 266B, 266T, 266X and 266Y: N Malheur Rvr - 80% public lands. That part of Unit 66 north of US Hwy 20.

HUNT 266C: S Malheur Rvr - 70% public lands. That part of Unit 66 south of US Hwy 20.

HUNT 268A: E Whitehorse - 95% public lands. That part of Unit 68 lying south and east of State Hwy 95. Most elk found in this area migrate from Idaho and cannot consistently be found in Oregon. Elk will be scattered.

HUNT 265M: E Grant - 85% public lands. That part of Unit 65 that drains into John Day Rvr system and that part of Unit 46 east of US Hwy 395. [MAP]

HUNTS 271A1 and 271A2: Silvies-N Juniper - 45% public lands. Those parts of Units 71, 72 and 73 as follows: In Unit 71 north of the following line: Beginning on US Hwy 395 near MP 17, east on Iron Mt Rd to Double O Rd; east on Double O Rd to State Hwy 205 (excluding Malheur NWR). That part of Unit 72 outside the exterior boundary of the Ochoco and Malheur NF (National Forest land as well as state, private and other lands within the exterior boundary of the NF are excluded from the hunt area). That part of Unit 73 north and east of Placidea Butte Rd. [MAP]

HUNT 271B1 and 271B2: N Juniper - 50% public lands. Those parts of units 71 and 73 as follows: That part of Unit 71 north of the following line: Beginning on US Hwy 395 near MP 17; east on Iron Mt Rd to Double O Rd; east on Double O Rd to State Hwy 205. Excluding Malheur NWR. That part of Unit 73 north and east of Placidea Butte Rd.

HUNT 272B: W Silvies - 60% public lands. That part of Unit 72 west of the following roads: Beginning at junction of US Hwy 20 and Silver Creek Rd (Harney Co Rd 138); north on Co Rd 138 and USFS Rd 45 to USFS Rd 41 north of Delintment Lake; north on USFS Rd 41 to 125Grant Co Rd 69; north on Co 69 to Crook Co Rd 318; north on Co Rd 318 to junction with Paulina-Suplee Rd. [MAP]

HUNT 273A: North Wagontire - 80 % public lands. That part of the Wagontire unit north of Lake County Road 5-14.

HUNT 277A: North Lake - 60% public lands. That part of Unit 76 north and east of FR 2901, 3036, 2914, 2916, 2917 and 2804 and that part of Unit 77 east of FR 2516 and that part of unit 35 south of FR 24, 2435, 18, 22, 2260, 23, 2320, 2320-500 and BLM Rd 6159-0-00. [MAP] Please note: The Cabin Lake/Silver Lake winter range road closure is in effect in portions of the hunt area. Motor vehicles are not allowed on closed roads within the closure December 1 – March 31.

HUNT 278A1, 278A2, 278M and 278T: High Desert - 80% public lands. That part of Unit 66 south of US Hwy 20; and all of units 67, 68, 69, 70, 71 and 73, hunt excludes Malheur NWR and Hart Mt NAR.

THE FOUR PRIMARY RULES OF FIREARM SAFETY

 $\ensuremath{ \mbox{MUZZLE-}}$ Control the direction of your muzzle at all times

TRIGGER- Keep your finger outside of the trigger guard until ready to shoot

ACTION- Treat every firearm as though it were loadedopen the action and visually check if it is loaded

TARGET- Be sure of your target and what is in front of it and beyond it

WEAR HUNTER ORANGE

Most firearm incidents during big game hunting are vision related -a hunter is shot because they were not seen. Hunter orange clothing makes it much easier for one hunter to recognize another hunter because nothing in nature matches this color. All hunters ages 17 and below must wear a hunter orange hat or vest while hunting big game and upland game birds (except turkey) with any firearm. ODFW strongly encourages you to wear HUNTER ORANGE.

Check us out on Facebook at www.facebook.com\MyODFW or visit the ODFW Outdoors section of our website at www.dfw.state.or.us



PRONGHORN ANTELOPE HUNT DESCRIPTIONS

400 Series Hunt Descriptions

For those hunt descriptions with [MAP] following the description, maps can be found on our website at myodfw.com/big-game-hunting/areas.

Hunt 432T: Swan Lake - 10% public lands. That part of Unit 32 beginning at Klamath Falls north on US Hwy 97 to Hagelstien Park; east on FR 9718 to FR 22; south and east on 22 to Co Rd 1101; south on 1101 to State Hwy 140; west on Hwy 140 to Klamath Falls, point of beginning. Successful applicants will be provided a list of landowners where a hunt may be arranged. [MAP]

Hunt 440: Maupin-W Biggs - 15% public lands. Unit 40 and that part of Unit 43 west of John Day Rvr.

Hunts 443A1 and 443A2: Columbia Plateau - 2% public lands. That part of Unit 43 east of John Day Rvr; Unit 44 south of I-84; and those parts of units 45 and 48 north of FRs 21 and 53.

Hunt 445A and 445B: S Fossil - Winlock - 10% public lands. That part of Unit 45 south of FR 21.

Hunt 447: Northside - Ritter - Unit 47 and that part of Unit 48 south and east of North Fork John Day Rvr.

Hunt 453T: Thief Valley - 8% public lands. That part of units 53 and 63 begining at I-84 at North Powder to Clover Cr, east and south along Clover Cr to Jimmy Cr and south along Jimmy Cr to Hwy 237; northeast on Hwy 237 to Telocaset Ln, south and east on Telocaset Ln to Hwy 203; south and west on Hwy 203 to I-84 (approx. 5 mi. north of Baker City), north on I-84 to point of beginning.

Hunt 466B: Harney Basin - 45% public lands. Parts of units 66, 69, 71 and 72 as follows: In Unit 66, that part south and west of the following line: Beginning at the intersection of US Hwy 395 and 500 KV Powerline 6 mi north of Burns; east on 500 KV Powerline to its intersection with US Hwy 20 about 1 mi northeast of Buchanan; southeast on Hwy 20 to Buchanan; south on Crane-Buchanan Rd to State Hwy 78 near Crane, the Unit boundary. In Unit 69, that part north of the following line: Beginning at State Hwy 78 near Princeton, west on Co Rd 404 to Co Rd 405 (Sodhouse Ln); west on 405 to State Hwy 205 near The Narrows. In Unit 71, that part north of the following line: Beginning on US Hwy 395 near MP 17 (T26S, R25E, SW corner of Section 2); east on Iron Mt Rd to Double O Rd; east on Double O Rd to State

Hwy 205. Excluding Malheur NWR. In Unit 72, that part south and east of the following line: Beginning at the intersection of US Hwy 395 and 500 KV Powerline 6 mi north of Burns; southwest on 500 KV Powerline to its intersection with US Hwy 20/US Hwy 395 near MP 117 west of Burns. [MAP]

Hunt 469A: Steens Mt - 80% public lands. Unit 69 excluding Malheur NWR.

Hunts 470A and 470M: E Beatys Butte - 85% public lands. That part of Unit 70, east of the following: Beginning at Nevada-Oregon line at East Guano Valley Rim; north on East Guano Valley Rim to State Hwy 140; west on Hwy 140 to Lakeview BLM Rd 6176-00; north on 6176-00 to Lakeview BLM Rd 6176-1-K; northwest 6176-1-K to Hart Mt NAR boundary; north on refuge boundary to Frenchglen-Plush Rd.

Hunts 470B and 470R2: W Beatys Butte - 95% public lands. That part of Unit 70, excluding Hart Mt NAR, west of the following: Beginning at Nevada-Oregon line at East Guano Valley Rim; north on East Guano Valley Rim to State Hwy 140; west on Hwy 140 to Lakeview BLM Rd 6176-00; north on 6176-00 to Lakeview BLM Rd 6176-1-K; northwest 6176-1-K to Hart Mt NAR boundary; north on refuge boundary to Frenchglen-Plush Rd.

Hunts 470C; 470R1 and 470T: Hart Mt - That part of units 70 and 71 within the boundaries of Hart Mt NAR. Within the refuge boundary are scattered private inholdings; landowner permission is required to hunt these private inholdings.

HUNT 471A: Juniper - 90% public lands. Unit 71, excluding Hart Mt NAR and that part of Malheur NWR north of Foster Flat Rd.

Hunt 472B: Riley - 65% public lands. Beginning at the junction of US Hwy 20 and Mayo Ranch Rd near MP 96; north and east on Mayo Ranch Rd and Best Ln to Silver Creek Rd (Harney Co Rd 138); north on Silver Creek Rd to FR 4130; east on 4130 to FR 4135 near Egypt Well; south on 4135, 4120 and 4126 to Forest boundary; east and south on Forest boundary to N Sagehen Hill Rd; south on N Sagehen Hill Rd; outh on N Sagehen Hill Rd; west on Hwy 20 to Mayo Ranch, point of beginning. [MAP]

Hunt 473A, 473R and 473M2: N Wagontire - 80% public lands. That part of Unit 73 north of Lk Co Rd 5-14.

Hunts 473B and 473M1: S Wagontire - 95% public lands. That part of Unit 73 south of Lk Co Rd 5-14.

Hunts 475A, and 475R1: E Interstate - 60% public lands. That part of Unit 75 east of Klamath-Lake Co line.

Hunts 475R2, 475M and 475T: Gerber Reservoir - 47% public lands. That part of Unit 75 west of Klamath-Lake Co Line: that part of Unit 33 southeast of FR44 (Lone Pine to Teddy Power's Meadow): and that part of Unit 32 east of the following line: Starting at Beatty; southwest on Hwy 140 to Crystal Springs Rd; south on Crystal Springs Rd to Hill Rd; south on Hill Rd to town of Merrill; south on South Merrill Rd to Stateline Rd; east on Stateline Rd to Klamath-Interstate unit boundary. [MAP]

Hunts 476A and 476M: E Fort Rock-Silver Lake - 70% public lands. Unit 76 and that part of Unit 77 east of the Klamath-Lake Co line.

Hunt 477R: E Slope - 44% public lands. Be aware pronghorn antelope exist at very low densities within this hunt area, the hunt area is comprised of heavily timbered landscapes, and hunter success is low. Beginning at Diamond Lk junction; west on State Hwy 138 to Crater Lk NP boundary; south on NP boundary to 2304; southeast on 2304 to 2300, southwest on 2300 to 9740; southeast on 9740 to US Hwy 97; south on Hwy 97 to 43; north and east on 43 to Klamath Marsh Rd; north on Klamath Marsh Rd to 86; north and west on 86 to US Hwy 97; south on Hwy 97 to Diamond Lk junction, point of beginning, excluding Klamath Marsh NWR. [MAP]

BIGHORN SHEEP HUNT DESCRIPTIONS

500 Series Hunt Descriptions

For those hunt descriptions with [MAP] following the description, maps can be found on our website at myodfw.com/big-game-hunting/areas.

Hunts 543A1, 543A2 AND 543A3: E John Day Rvr - 70% public lands. That part of the John Day River Canyon from the town of Spray to McDonald Ferry/ Rock Creek in units 43 and 45 north and east of the John Day River.

Hunts 543A4, 543A5 and 543A6: W John Day Rvr - 60% public lands. That part of the John Day Rvr canyon from Clarno Bridge to McDonald Ferry/Rock Cr in Unit 43 west of the John Day Rvr. Access is extremely limited, hunters may have to float the John Day Rvr to access public lands. Access to public land through some private land may be by fee only.

Hunts 543B1, 543B2 and 543B3: E Deschutes Rvr - 40% public lands. That part of the Deschutes Rvr canyon from Sherar's bridge to the mouth east of the Deschutes Rvr. Access will be limited from the top of the canyon and boat or foot access will be required. Access through some private land may be by fee only.

Hunts 543C1, 543C2 and 543C3: W Deschutes Rvr - 40% public lands. That part of the Deschutes Rvr canyon from Sherar's bridge to the mouth that is west of the Deschutes Rvr. Access will be limited from the top of the canyon and boat or foot access will be required. Access through some private land may be by fee only.

Hunts 546A1 and 546A2: Aldrich - 85% public lands. That part of Unit 46 west of the following line; starting at junction of Hwy 26 and Dry Cr, follow Dry Cr south to West Dry Cr; follow West Dry Cr south to FS Rd 2140; southeast on FS Rd 2140 to junction of FS Rd 21; follow FS Rd 21 south and east to Co Rd 63; west on Co Rd 63 to unit 46 boundary.

Hunt 546B: McClellan - 85% public lands. That part of Unit 46 east of the following line: starting at Junction of Hwy 26 and Dry Cr; follow Dry Cr south to West Dry Cr; follow West Dry Cr south to FS Rd 2140; southeast on FS Rd 2140 to junction of FS Rd 21; follow FS Rd 21 south and east to Co Rd 63, east on Co Rd 63 to Hwy 395; north on Hwy 395 to Hwy 26 to starting point.

Hunt 548: Potamus - That part of Unit 48 beginning where the N Fork John Day Rvr crosses Hwy 395; west along the N Fork John Day Rvr to Ditch Creek, north along Ditch Cr to FR 53; east along FR 53 to Hwy 395; south along Hwy 395, point of beginning.

Hunt 551A: Burnt Rvr Canyon - 95% public lands. That part of Unit 51 south of Hwy 7.

Hunts 559A1: N Snake Rvr - 95% public lands. That part of Unit 59 north and west of the following line: Beginning at the mouth of Temperance Cr; southwest on trail 1778 to Warnock Corral; south then northwest on Rd number 4240 to Imnaha; and that part of unit 58 north and east of the following line; west along Corral Cr to FR 46; north on FR 46 to Buckhorn Spring; north along Cherry Cr to the Snake River.

Hunt 559A2: Sluice Cr - 100% public lands. Unit 59 as follows: Beginning at Warnock Corral and USFS trail 1778; northeast on trail 1778 to the Snake River; south along the Snake River to Saddle Cr. Trail 1776; west on trail 1776 to Freezeout Saddle and trail 1774; north on trail 1774 to forest Rd. 4240; northeast on forest Rd. 4240 to Warnock Corral point of beginning.

Hunt 560A: Hurricane Divide - 100% public lands. Unit 61 and parts of units 60, 62 and 63 as follows: Beginning at Lostine; south along Lostine River Rd and trails 1670, 1673 to trail 1947; east on trail 1947 to trail 1910; south on trail 1910 to trail 1945; east on trail 1945 to trail 1885; north on trail 1885 to trail 1816; northwest on trail 1816 to trail 1820; north on trail 1820 to Wallowa Lake and Hwy 82; northwest on Hwy 82 to Lostine, point of beginning.

Hunt 560B: Bear Cr - 100% public lands. That part of Unit 60 west of Lostine Rvr Rd and trails 1670, 1673 and 1947 to Frazier Pass on Unit 60 boundary.

Hunts 568A1 and 568A2: Sheepshead Mts - 95% public lands. That part of Unit 68 north of the following line: Beginning at Burns Junction; south 6 mi on US Hwy 95 to Crooked Cr/Mickey Hot Springs Rd (BLM Rds 6313000, 7282100 and 7282000); west on that route to East Steens Co Rd about 4 mi north of Alvord Ranch.

Hunts 568B1 and 568B2: E Whitehorse - 90% public lands. That part of Unit 68 east and south of the following line: Beginning at OR/NV state line near Denio, north on Co Rd 201 to Whitehorse Rd, east on Whitehorse Rd to Hwy 95, north then east on Hwy 95 to Jordan Valley, east on Jordan Valley - Silver City Rd to OR/ID state line.

Hunts 569A1 and 569A2: Steens Mt - 75% public lands. That part of Unit 69 north of the following line: Beginning on State Hwy 205 at South Steens Lp Rd; east on South Steens Lp Rd to Blitzen Crossing; south and east following Blitzen Rvr, Ankle Cr and South Ankle Cr to northwest corner of Section 21 in T34S, R33E; due east on north section lines of

sections 21 and 22 to Wildhorse Cr; south on Wildhorse Cr to East Steens Co Rd.

Hunt 569B: N Catlow Rim - 70% public lands. That part of Unit 69 south and west of the following line: Beginning on State Hwy 205 at South Steens Lp Rd; east on South Steens Lp Rd to Blitzen Crossing; south following the Blitzen Rvr to BLM Rd 8247-1-AO near Huffman Camp; east and south on 8247-1-AO Rd through Smith Flat and down Skull Cr to 8247-0-00 Rd; west on Skull Cr on 8247-0-00 Rd to Hwy 205; north on Hwy 205 to point of beginning. [MAP]

Hunt 570A: Hart Mt Refuge - That part of units 70 and 71 within the boundaries of Hart Mt NAR. **Within the refuge boundary are scattered private inholdings; landowner permission is required to hunt these private inholdings.**

Hunts 570B1 and 570B2: E Beatys Butte/ Alvord Peaks - 85% public lands. Those parts of units 68, 69, and 70 as follows: In Unit 68 beginning at the intersection of Wildhorse Cr and East Steens Co Rd (unit boundary); south and east on unimproved Rd past Serrano Springs, across Alvord Desert through Little Sand Gap to Whitehorse Rd about 1 mi west of Whitehorse Ranch; southwest on Whitehorse Rd to Fields-Denio Rd; north on Fields-Denio Rd to East Steens Co Rd (unit boundary); that part of Unit 69 not included in hunts 569A1, 569A2, and 569B, (see hunt descriptions for these hunts); that part of Unit 70 lying east of the following roads: starting on Hwy 140 at the OR/NV border, north on BLM Rd 6176-0-00 to BLM Rd 8249-0-00; north on Rd 8249-0-00 to Rock Cr Ln to unit boundary. [MAP]

Hunt 570C: Coleman - E Guano - That portion of Unit 70, excluding Hart Mountain NAR, lying west of the following Rds. Starting at Hwy 140 at the Nevada - Oregon border, north on BLM road 6176-0-00 to BLM Road 8249-0-00, north on 8249-0-00 to the unit boundary.

Hunts 575A1 and 575A2: S Central - 90% public lands. Unit 75; all of Unit 71, excluding Hart Mt NAR; and that part of Unit 73 south of Lk Co Rd 5-14.

ROCKY MOUNTAIN GOAT HUNT DESCRIPTIONS

900 Series Hunt Descriptions

Hunt 946A: Strawberry Mt - 65% public lands. That part of Unit 46 east of US Hwy 395

Hunts 951A1, 951A2 and 951A3: Elkhorn - Unit 51 and that portion of Unit 50 that lies east of USFS Rd 7300.

Hunt 956A: N Wenaha - 100% public lands. That portion of Unit 56 within the Wenaha-Tucannon Wilderness; north of the Wenaha Rvr and west of Butte Cr.

Hunts 959A1 and 959A2: Hat Point - 95% public lands. That part of unit 59 north of Freezeout Creek Rd 4230 and Saddle Creek Trail 1776.

Hunt 959B1 and 959B2: S Snake Rvr No. 1 and S Snake Rvr No. 2 - 95% public lands. That part of unit 59 south of Freezeout Cr Rd 4230 and Saddle Cr Trail 1776.

Hunt 960A1: E. Hurricane Cr - 100% public lands. Beginning at Wallowa Lk trailhead; south on trail 1820 to trail 1810; west on 1810 to trail 1807; north on 1807 to Hurricane Creek Rd; north on Hurricane Creek Rd to Airport Ln; east on Airport Ln to Hwy 82; south on Hwy 82 to Wallowa Lk trailhead point of beginning.

Hunt 960A2: W. Hurricane Cr - 90% public lands. That part of unit 60 beginning at Lostine; south along Lostine Rvr Rd and East Fork trail 1662 to trail 1810; north along trail 1810 to trail 1807; north along trail 1807 to Hurricane Cr Rd; north on Hurricane Cr Rd to Hwy 82; west on Hwy 82 to Lostine, point of beginning.

Hunt 960B1 and 960B2: Goat Mt No. 1 and Goat Mt No 2-95% public lands. That part of unit 60 as follows: Beginning at Boundary Campground; north on FR 040 to junction of Rd 8250; southeast on 8250 to junction of Lostine River Rd 8210; south on 8210 to Bowman Trail 1651; southwest on trail 1651 to junction of Bear Cr trail 1653; north on 1653 to Washboard Ridge Trail 1680; north on 1680 to Stanley Spring Trail 1677; north on 1677 to wilderness boundary; east on wilderness boundary to Doc Cr; north on Doc Cr to Bear Cr; north on Bear Cr to Boundary Campground, point of beginning.

Hunt 961A: Cusick Mt - 100% public lands. That part of unit 61 as follows: Beginning at Wallowa Lake trailhead; southeast along trail 1804 to Tenderfoot Pass; southeast along trail 1814 to trail 1816; west and north along trail 1816 to Hawkins Pass; north along trail 1820 to Wallowa Lake trailhead point of beginning.

BLACK BEAR HUNT DESCRIPTIONS

700 Series Hunt Descriptions

Hunt 710A: Saddle Mt - Scappoose - Units 10 and 11.

Hunt 712A: Wilson-Trask - Units 12 and 14. There are specific weapon restrictions in the Cascade Head - Lincoln City area of the Trask Unit. See page 83.

Hunt 716A: N Cascades - Unit 16 excluding the Marion and Linn Co portion outside of the USFS lands: Unit 19 excluding the Linn Co portion outside of the Willamette NF.

Hunt 717A: Alsea-Stott Mt - Units 17 and 18. There are specific weapon restrictions in the Cascade Head - Lincoln City area of the Stott Mt Unit. See page 83.

Hunt 722A: SW Oregon - Units 20, 21, 22, 23, 24, 25, 26, 27, 28, 29 and 30. Exception: Lands within 1 mi of Rogue Rvr between Grave Cr and Lobster Cr are closed to bear hunting.

Hunt 731A: South Central - Units 31, 32, 33, 74, 75, 76 and 77.

Hunt 746A: S Blue Mts - 64% public lands. Units 45, 46, 47, 48, 50, 51, 65, 66 and 72.

Hunt 752A: Starkey-Ukiah* - 50% public lands. All of units 49 and 52 except the

Starkey Experimental Forest and Range fenced enclosure and a ¼-mi buffer outside the exterior 8-ft fence in unit 52.

Hunt 754A: Mt Emily - Walla Walla - Units 54 and 55.

Hunts 757A and 757T: Sled Springs-Chesnimnus - Units 57 and 58.

Hunts 760A and 760T: Minam-Imnaha - Units 60 and 61.

Hunt 762A: Pine Cr - Keating - Catherine Cr - Units 53, 62 and 63.

PREMIUM HUNTS

Premium Hunt Descriptions

HUNT N40: Maupin/W Biggs - 15% public lands. All of Unit 40 and that part of Unit 43 west of John Day Rvr.

HUNT N44: Columbia Basin/ E Biggs - 2% public lands. That part of Unit 43 east of John Day Rvr and all of Unit 44.

HUNT N70A: E Beatys Butte - 85% public lands. That part of Unit 70, east of the fol¬low¬ing: Beginning at Nevada-Oregon line at East Guano Valley Rim; north on East Guano Valley Rim to State Hwy 140; west on Hwy 140 to Lakeview BLM Rd 6176-00; north on 6176-00 to Lakeview BLM Rd 6176-1-K; northwest 6176-1-K to Hart Mt NAR boundary; north on refuge boundary to Frenchglen-Plush Rd.

HUNT N70B: W Beatys Butte - 95% public lands. That part of Unit 70, west of the following: Beginning at Nevada-Oregon line

at East Guano Valley Rim; north on East Guano Valley Rim to State Hwy 140; west on Hwy 140 to Lakeview BLM Rd 6176-00; north on 6176-00 to Lakeview BLM Rd 6176-1-K; northwest 6176-1-K to Hart Mt NAR bound¬ary; north on refuge boundary to Frenchglen-Plush Rd. That portion of Hart Mt NAR within the Beatys Butte Unit is included.

HUNT N71: Juniper - 90% public lands. All of Unit 71, excluding that part of Malheur NWR north of Foster Flat Rd. That portion of Hart Mt NAR within the Juniper Unit is included.



You ride. We help you save money.

GEICO.

geico.com I 1-800-947-AUTO I local office



FIND THE BEST NAME BRANDS FOR YOUR NORTHWEST LIFESTYLE

79 STORES THROUGHOUT THE NORTHWEST WWW.BIMART.COM